ID	EN		ы	CI	T		N
	4 – 1	4 1 1	П		411	U	IN

<b>ADDRESS</b> 775 Old Fitzhugh Road		
CITY/TOWN Dripping Springs		
COUNTY Hays ST		
HISTORIC NAME Davidson House	9	
CURRENT NAME n/a		
<b>LAT</b> 30.200535	LONG -98.088359	A The state of the
PARCEL# RT110501		
LEGAL DESCRIPTION THE DORIS	S BREED DAVIDSON SUB, A	CRES
2.06, (0.82 AC HS)		
OWNER NAME Kroll, Mickey David	dson	
OWNER ADDRESS 775 Old Fitzhu	uah Rd	
Dripping Sprir	=	AND THE RESIDENCE OF THE PARTY
11 3 1	<i>5</i> ,	77
HISTORIC USE Domestic / Single	Dwelling	
<b>CURRENT USE</b> Domestic / Single	Dwelling	
ARCHITECTURAL INFORM	ATION	
<b>CATEGORY</b> ⊠Building □Site □		ACREAGE 2.06
ARCHITECTURAL STYLE(S) Ran	ch	
7 at 0 i i i 2 0 i i 2 a 0 i i 2 a (0) i i a i i	CII	
NO. OF STORIES 1	CII	PLAN T-plan
NO. OF STORIES 1  ROOF TYPE Cross gable	CII	ROOF MATERIAL Asphalt shingle
NO. OF STORIES 1  ROOF TYPE Cross gable  WALL CLADDING Cut limestone		ROOF MATERIAL Asphalt shingle WINDOWS Historic Replacement
NO. OF STORIES 1  ROOF TYPE Cross gable		ROOF MATERIAL Asphalt shingle WINDOWS Historic Replacement
NO. OF STORIES 1  ROOF TYPE Cross gable  WALL CLADDING Cut limestone  WINDOW MATERIAL/CONFIGURATION	RATION Aluminum frame,	ROOF MATERIAL Asphalt shingle WINDOWS Historic Replacement
NO. OF STORIES 1  ROOF TYPE Cross gable  WALL CLADDING Cut limestone	RATION Aluminum frame,	ROOF MATERIAL Asphalt shingle WINDOWS Historic Replacement
NO. OF STORIES 1  ROOF TYPE Cross gable  WALL CLADDING Cut limestone  WINDOW MATERIAL/CONFIGURE  FRONT PORCH TYPE/PLACEME	RATION Aluminum frame,	ROOF MATERIAL Asphalt shingle  WINDOWS ☑ Historic ☐ Replacement  ouble-hung, horizontal 2/2
NO. OF STORIES 1  ROOF TYPE Cross gable  WALL CLADDING Cut limestone  WINDOW MATERIAL/CONFIGURATION	RATION Aluminum frame,	ROOF MATERIAL Asphalt shingle  WINDOWS ☑ Historic ☐ Replacement  ouble-hung, horizontal 2/2
NO. OF STORIES 1  ROOF TYPE Cross gable  WALL CLADDING Cut limestone  WINDOW MATERIAL/CONFIGURE  FRONT PORCH TYPE/PLACEME	RATION Aluminum frame,	ROOF MATERIAL Asphalt shingle  WINDOWS ☑ Historic ☐ Replacement  ouble-hung, horizontal 2/2
NO. OF STORIES 1  ROOF TYPE Cross gable  WALL CLADDING Cut limestone  WINDOW MATERIAL/CONFIGURE  FRONT PORCH TYPE/PLACEME  CHARACTER-DEFINING FEATUR	RATION Aluminum frame,  ENT None  RES Cut limestone chimney	ROOF MATERIAL Asphalt shingle WINDOWS Historic Replacement ouble-hung, horizontal 2/2  near center of roof
NO. OF STORIES 1  ROOF TYPE Cross gable  WALL CLADDING Cut limestone  WINDOW MATERIAL/CONFIGURE  FRONT PORCH TYPE/PLACEME  CHARACTER-DEFINING FEATURE  LANDSCAPE FEATURES The built	RATION Aluminum frame,  INT None  RES Cut limestone chimney	ROOF MATERIAL Asphalt shingle  WINDOWS ☑ Historic ☐ Replacement  ouble-hung, horizontal 2/2
NO. OF STORIES 1  ROOF TYPE Cross gable  WALL CLADDING Cut limestone  WINDOW MATERIAL/CONFIGURE  FRONT PORCH TYPE/PLACEME  CHARACTER-DEFINING FEATUR	RATION Aluminum frame,  INT None  RES Cut limestone chimney	ROOF MATERIAL Asphalt shingle WINDOWS Historic Replacement ouble-hung, horizontal 2/2  near center of roof
NO. OF STORIES 1  ROOF TYPE Cross gable  WALL CLADDING Cut limestone  WINDOW MATERIAL/CONFIGURE  FRONT PORCH TYPE/PLACEME  CHARACTER-DEFINING FEATUR  LANDSCAPE FEATURES The built shrubs cover the remainder of the page	RATION Aluminum frame,  ENT None  RES Cut limestone chimney  ilding sits near the middle or	ROOF MATERIAL Asphalt shingle  WINDOWS Historic Replacement ouble-hung, horizontal 2/2  near center of roof  the parcel. A gravel drive provides access from the road. Grass, trees, and
NO. OF STORIES 1  ROOF TYPE Cross gable  WALL CLADDING Cut limestone  WINDOW MATERIAL/CONFIGURE  FRONT PORCH TYPE/PLACEME  CHARACTER-DEFINING FEATURE  LANDSCAPE FEATURES The built	RATION Aluminum frame,  ENT None  RES Cut limestone chimney  ilding sits near the middle or	ROOF MATERIAL Asphalt shingle  WINDOWS Historic Replacement ouble-hung, horizontal 2/2  near center of roof  the parcel. A gravel drive provides access from the road. Grass, trees, and
NO. OF STORIES 1  ROOF TYPE Cross gable  WALL CLADDING Cut limestone  WINDOW MATERIAL/CONFIGURE  FRONT PORCH TYPE/PLACEME  CHARACTER-DEFINING FEATUR  LANDSCAPE FEATURES The built shrubs cover the remainder of the page	RATION Aluminum frame,  ENT None  RES Cut limestone chimney  ilding sits near the middle or	ROOF MATERIAL Asphalt shingle  WINDOWS Historic Replacement ouble-hung, horizontal 2/2  near center of roof  the parcel. A gravel drive provides access from the road. Grass, trees, and
NO. OF STORIES 1  ROOF TYPE Cross gable  WALL CLADDING Cut limestone  WINDOW MATERIAL/CONFIGURE  FRONT PORCH TYPE/PLACEME  CHARACTER-DEFINING FEATUR  LANDSCAPE FEATURES The built shrubs cover the remainder of the page	RATION Aluminum frame,  ENT None  RES Cut limestone chimney  ilding sits near the middle or	ROOF MATERIAL Asphalt shingle  WINDOWS Historic Replacement ouble-hung, horizontal 2/2  near center of roof  the parcel. A gravel drive provides access from the road. Grass, trees, and
NO. OF STORIES 1  ROOF TYPE Cross gable  WALL CLADDING Cut limestone  WINDOW MATERIAL/CONFIGURE  FRONT PORCH TYPE/PLACEME  CHARACTER-DEFINING FEATUR  LANDSCAPE FEATURES The built shrubs cover the remainder of the page	RATION Aluminum frame, and the state of the	ROOF MATERIAL Asphalt shingle  WINDOWS Historic Replacement ouble-hung, horizontal 2/2  near center of roof  the parcel. A gravel drive provides access from the road. Grass, trees, and

### **OLD FITZHUGH ROAD HISTORIC DISTRICT | RESOURCE #1**

ARCI	HITECT	URAL	HIST	ORY

**CONSTRUCTION DATE** c. 1970

**DISTRICT PERIOD OF SIGNIFICANCE** 1881-1970

MOVED ⊠No ☐Yes, Date

**HISTORIC CONTEXT** Unnamed source in Dripping Springs library files states that the house burned in 1969 and was rebuilt in 1970. Roark states 1965 (Roark), CAD lists 1976 with 2008 carport (CAD). Property originally belonged to Stephenson family, later the Nelson W. and Doris Breed Davidson property (1956-1980), sold to the Kroll family in the 1980s.

### **PRIORITY ASSESSMENT**

### **LOCATION MAP**





View W | East elevation, facing Old Fitzhugh Road



View SW | Parcel landscape with grass, trees, and shrubs

**ANCILLARY STRUCTURES** ☐No ☐Yes Shed to the southwest of the building

ID	EN	ICA	NI
		LA	1.71

ADDRESS 750 Old Fitzhugh Road		Marie Company of the
CITY/TOWN Dripping Springs		
COUNTY Hays	STATE TX	
HISTORIC NAME Mulhollen House	se	
CURRENT NAME Jam Boutique,	Canyon Cycles	
<b>LAT</b> 30.200084	LONG -98.087956	
PARCEL# R17904		
<b>LEGAL DESCRIPTION</b> ABS 415 9	9-2316-02-01 PHILIP A SMITH	
SURVEY 0.754 AC GEO#90401212		
OWNER NAME Weichert Family L	_P	and the second s
OWNER ADDRESS 3821 Juniper	Trce, Ste 10	
Austin, TX 78	3738	
HISTORIC USE Domestic / Single	e Dwelling	
CURRENT USE Commerce/ Spec	cialty Store	
ARCHITECTURAL INFORM	MATION	
CATEGORY ⊠Building ☐Site ☐	□Structure □Object	ACREAGE 0.754
ARCHITECTURAL STYLE(S) Ra		
ARCHITECTURAL STYLE(S) Rai NO. OF STORIES 1		PLAN Rectangular
• •		PLAN Rectangular  ROOF MATERIAL Corrugated metal
NO. OF STORIES 1	nch	-
NO. OF STORIES 1 ROOF TYPE Gable	plank	ROOF MATERIAL Corrugated metal  WINDOWS ☐ Historic ☐ Replacement
NO. OF STORIES 1 ROOF TYPE Gable WALL CLADDING Vertical wood	plank	ROOF MATERIAL Corrugated metal  WINDOWS ☐ Historic ☐ Replacement
NO. OF STORIES 1 ROOF TYPE Gable WALL CLADDING Vertical wood	plank  JRATION Vinyl, combination of	ROOF MATERIAL Corrugated metal WINDOWS Historic Replacement sicture and single-hung 1/1
NO. OF STORIES 1  ROOF TYPE Gable  WALL CLADDING Vertical wood  WINDOW MATERIAL/CONFIGU	plank  JRATION Vinyl, combination of	ROOF MATERIAL Corrugated metal WINDOWS Historic Replacement sicture and single-hung 1/1
NO. OF STORIES 1  ROOF TYPE Gable  WALL CLADDING Vertical wood  WINDOW MATERIAL/CONFIGU	plank  JRATION Vinyl, combination of  ENT Recessed entry porch on e	ROOF MATERIAL Corrugated metal WINDOWS Historic Replacement sicture and single-hung 1/1 ast (primary) elevation
NO. OF STORIES 1  ROOF TYPE Gable  WALL CLADDING Vertical wood  WINDOW MATERIAL/CONFIGU  FRONT PORCH TYPE/PLACEM	plank  JRATION Vinyl, combination of  ENT Recessed entry porch on e	ROOF MATERIAL Corrugated metal WINDOWS Historic Replacement sicture and single-hung 1/1 ast (primary) elevation
NO. OF STORIES 1  ROOF TYPE Gable  WALL CLADDING Vertical wood  WINDOW MATERIAL/CONFIGU  FRONT PORCH TYPE/PLACEM	plank  JRATION Vinyl, combination of  ENT Recessed entry porch on e	ROOF MATERIAL Corrugated metal WINDOWS Historic Replacement sicture and single-hung 1/1 ast (primary) elevation
NO. OF STORIES 1  ROOF TYPE Gable  WALL CLADDING Vertical wood  WINDOW MATERIAL/CONFIGU  FRONT PORCH TYPE/PLACEM  CHARACTER-DEFINING FEATU	plank  JRATION Vinyl, combination of  ENT Recessed entry porch on e	ROOF MATERIAL Corrugated metal  WINDOWS Historic Replacement victure and single-hung 1/1  ast (primary) elevation  olumn at porch corner
NO. OF STORIES 1 ROOF TYPE Gable WALL CLADDING Vertical wood WINDOW MATERIAL/CONFIGU FRONT PORCH TYPE/PLACEM CHARACTER-DEFINING FEATU LANDSCAPE FEATURES The bu	plank  JRATION Vinyl, combination of  ENT Recessed entry porch on e	ROOF MATERIAL Corrugated metal WINDOWS Historic Replacement sicture and single-hung 1/1 ast (primary) elevation
NO. OF STORIES 1 ROOF TYPE Gable WALL CLADDING Vertical wood WINDOW MATERIAL/CONFIGU FRONT PORCH TYPE/PLACEM CHARACTER-DEFINING FEATU LANDSCAPE FEATURES The bu	plank  JRATION Vinyl, combination of  ENT Recessed entry porch on e  JRES Historic decorative metal of  uilding sits near the east side of to prative stepped concrete parking	ROOF MATERIAL Corrugated metal  WINDOWS Historic Replacement  bicture and single-hung 1/1  ast (primary) elevation  blumn at porch corner  the parcel, close to Old Fitzhugh Road. Gravel parking lots are located to the guards sit between the building and east parking lot. A shed sits to the
NO. OF STORIES 1  ROOF TYPE Gable  WALL CLADDING Vertical wood  WINDOW MATERIAL/CONFIGU  FRONT PORCH TYPE/PLACEM  CHARACTER-DEFINING FEATU  LANDSCAPE FEATURES The but east and south of the building. Decorate southwest of the building. Grass, trees.	plank  JRATION Vinyl, combination of  ENT Recessed entry porch on e  JRES Historic decorative metal of  uilding sits near the east side of to prative stepped concrete parking  ees, and shrubs cover the remain	ROOF MATERIAL Corrugated metal  WINDOWS Historic Replacement  bicture and single-hung 1/1  ast (primary) elevation  blumn at porch corner  the parcel, close to Old Fitzhugh Road. Gravel parking lots are located to the guards sit between the building and east parking lot. A shed sits to the
NO. OF STORIES 1  ROOF TYPE Gable  WALL CLADDING Vertical wood  WINDOW MATERIAL/CONFIGU  FRONT PORCH TYPE/PLACEM  CHARACTER-DEFINING FEATU  LANDSCAPE FEATURES The but east and south of the building. Deco	plank  JRATION Vinyl, combination of  ENT Recessed entry porch on e  JRES Historic decorative metal of  uilding sits near the east side of to prative stepped concrete parking  ees, and shrubs cover the remain	ROOF MATERIAL Corrugated metal  WINDOWS Historic Replacement  bicture and single-hung 1/1  ast (primary) elevation  blumn at porch corner  the parcel, close to Old Fitzhugh Road. Gravel parking lots are located to the guards sit between the building and east parking lot. A shed sits to the
NO. OF STORIES 1  ROOF TYPE Gable  WALL CLADDING Vertical wood  WINDOW MATERIAL/CONFIGU  FRONT PORCH TYPE/PLACEM  CHARACTER-DEFINING FEATU  LANDSCAPE FEATURES The but east and south of the building. Decorate southwest of the building. Grass, trees.	plank  JRATION Vinyl, combination of  ENT Recessed entry porch on e  JRES Historic decorative metal of  uilding sits near the east side of to prative stepped concrete parking  ees, and shrubs cover the remain	ROOF MATERIAL Corrugated metal  WINDOWS Historic Replacement  bicture and single-hung 1/1  ast (primary) elevation  blumn at porch corner  the parcel, close to Old Fitzhugh Road. Gravel parking lots are located to the guards sit between the building and east parking lot. A shed sits to the

### OLD FITZHUGH ROAD HISTORIC DISTRICT | RESOURCE #2A

ARCHITECTURAL HISTORY	
CONSTRUCTION DATE c. 1960	DISTRICT PERIOD OF SIGNIFICANCE 1881-1970
MOVED ⊠No ☐Yes, Date	
HISTORIC CONTEXT Early property owners include T.L. Maxey (19	40s), Mavel Herwig (late 1950s), and D.R. Mulhollen (1960-1992). Unnamed
source in Dripping Springs library files states Mulhollen House built in	the late 1950s. Waits and Roark give construction date of 1960, when D.R.
Mulhollen purchased the property. Converted to commercial use c. 20	016.
PRIORITY ASSESSMENT	
PRIORITY ASSESSMENT	
PRIORITY ☐ High ☐ Medium ☐ Low	
INTEGRITY \( \text{\text{Location}} \) \( \text{Setting} \) \( \text{Design} \) \( \text{Materials} \) \( \text{Wollows} \)	orkmanship Feeling Association Not historic-age
<b>ALTERATIONS</b> Non-historic roof; c. 2007 rear porch; c. 2016 siding	g; c. 2016 windows; c. 2016 entry doors; c. 2016 altered garage.
NOTES. The building has been substantially altered and no language	and an a high-via vacidantial duralling. Conval naulting late datus at franc
	eads as a historic residential dwelling. Gravel parking lots detract from
integrity of setting and the feeling/association of a rural landscape.	

## **LOCATION MAP**

**ENDANGERED** ⊠No ☐Yes





View  $\ensuremath{\overline{W}}\xspace$  | East (primary) elevation and east parking lot



View NE | South elevation and south parking lot

### OLD FITZHUGH ROAD HISTORIC DISTRICT | RESOURCE #2B

ANCILLARY STRUCTURE #2B				
CATEGORY Building Site Structure Object	CONSTRUCTION DATE c. 2021			
CURRENT USE Shed	HISTORIC USE n/a; not historic-age			
NO. OF STORIES 1	EXTERIOR WALL CLADDING Vertical wood plank			
ROOF TYPE Gable	ROOF MATERIAL Corrugated metal			
NOTES				
PRIORITY ASSESSMENT				
PRIORITY ☐ High ☐ Medium ☐ Low				
INTEGRITY Location Setting Design Materials Workmanship Feeling Association Not historic-age				
ALTERATIONS Not historic-age; no alterations noted.				
NOTES				

## **PHOTOGRAPH**

**ENDANGERED** ⊠No ☐ Yes



View NE | South elevation

**ANCILLARY STRUCTURES** ☐No ☐Yes Shed near southwest corner of the building

ID	EN	ICA	NI
		LA	1.71

<b>ADDRESS</b> 28465 RR 12		ATT CONTROL OF THE PROPERTY OF
CITY/TOWN Dripping Springs		
COUNTY Hays STATE TX		
HISTORIC NAME Dupuy House	,	
CURRENT NAME n/a		
<b>LAT</b> 30.199986	<b>LONG</b> -98.087345	
PARCEL# R17938		
<b>LEGAL DESCRIPTION</b> ABS 415 9	9-2316-01-04 PHILIP A SMITH	
SURVEY 0.29 AC		
OWNER NAME Moody, Marie M		
OWNER ADDRESS 2 Scarlet Rdg	I	
Austin, TX 78	737	
HISTORIC USE Domestic / Single	Dwelling	
CURRENT USE Health Care / Med	dical Office	
ARCHITECTURAL INFORM	MATION	
CATEGORY ⊠Building ☐Site ☐		ACREAGE 0.29
	Structure Object	ACREAGE 0.29
CATEGORY ⊠Building ☐Site ☐	Structure Object	
CATEGORY Building Site ARCHITECTURAL STYLE(S) Rail NO. OF STORIES 1	Structure Object	PLAN T-plan
CATEGORY Building Site ARCHITECTURAL STYLE(S) Rail NO. OF STORIES 1 ROOF TYPE Cross gable	Structure Object	PLAN T-plan ROOF MATERIAL Asphalt shingle
CATEGORY Building Site ARCHITECTURAL STYLE(S) Rail NO. OF STORIES 1 ROOF TYPE Cross gable WALL CLADDING Stacked limest	Structure Object	PLAN T-plan
CATEGORY Building Site ARCHITECTURAL STYLE(S) Rail NO. OF STORIES 1 ROOF TYPE Cross gable	Structure Object	PLAN T-plan ROOF MATERIAL Asphalt shingle
CATEGORY Building Site ARCHITECTURAL STYLE(S) Ran NO. OF STORIES 1 ROOF TYPE Cross gable WALL CLADDING Stacked limest WINDOW MATERIAL/CONFIGU	Structure Object nch cone, vertical wood plank RATION Vinyl, simulated 6/6	PLAN T-plan ROOF MATERIAL Asphalt shingle
CATEGORY Building Site ARCHITECTURAL STYLE(S) Rail NO. OF STORIES 1 ROOF TYPE Cross gable WALL CLADDING Stacked limest	Structure Object nch cone, vertical wood plank RATION Vinyl, simulated 6/6	PLAN T-plan ROOF MATERIAL Asphalt shingle
CATEGORY Building Site ARCHITECTURAL STYLE(S) Rail NO. OF STORIES 1 ROOF TYPE Cross gable WALL CLADDING Stacked limest WINDOW MATERIAL/CONFIGU FRONT PORCH TYPE/PLACEMI	Structure Object  nch  cone, vertical wood plank  RATION Vinyl, simulated 6/6  ENT n/a	PLAN T-plan  ROOF MATERIAL Asphalt shingle  WINDOWS ☐ Historic ☐ Replacement
CATEGORY Building Site ARCHITECTURAL STYLE(S) Ran NO. OF STORIES 1 ROOF TYPE Cross gable WALL CLADDING Stacked limest WINDOW MATERIAL/CONFIGU	Structure Object  nch  cone, vertical wood plank  RATION Vinyl, simulated 6/6  ENT n/a	PLAN T-plan  ROOF MATERIAL Asphalt shingle  WINDOWS ☐ Historic ☐ Replacement
CATEGORY Building Site ARCHITECTURAL STYLE(S) Rail NO. OF STORIES 1 ROOF TYPE Cross gable WALL CLADDING Stacked limest WINDOW MATERIAL/CONFIGU	Structure Object  nch  cone, vertical wood plank  RATION Vinyl, simulated 6/6  ENT n/a	PLAN T-plan  ROOF MATERIAL Asphalt shingle  WINDOWS ☐ Historic ☐ Replacement
CATEGORY Building Site ARCHITECTURAL STYLE(S) Rail NO. OF STORIES 1 ROOF TYPE Cross gable WALL CLADDING Stacked limest WINDOW MATERIAL/CONFIGU FRONT PORCH TYPE/PLACEMIC	Structure Object nch cone, vertical wood plank RATION Vinyl, simulated 6/6 ENT n/a RES Stacked limestone chimney	PLAN T-plan  ROOF MATERIAL Asphalt shingle  WINDOWS Historic Replacement  on west (rear) elevation
CATEGORY Building Site ARCHITECTURAL STYLE(S) Rail NO. OF STORIES 1 ROOF TYPE Cross gable WALL CLADDING Stacked limest WINDOW MATERIAL/CONFIGU FRONT PORCH TYPE/PLACEMIC CHARACTER-DEFINING FEATU LANDSCAPE FEATURES The bu	Structure Object  nch  cone, vertical wood plank  RATION Vinyl, simulated 6/6  ENT n/a  RES Stacked limestone chimney  uilding sits near the east side of the	PLAN T-plan  ROOF MATERIAL Asphalt shingle  WINDOWS Historic Replacement  on west (rear) elevation  e parcel closer to RR12. An asphalt curb cut and truncated drive provides
CATEGORY Building Site ARCHITECTURAL STYLE(S) Rail NO. OF STORIES 1 ROOF TYPE Cross gable WALL CLADDING Stacked limest WINDOW MATERIAL/CONFIGU  FRONT PORCH TYPE/PLACEMIC  CHARACTER-DEFINING FEATU  LANDSCAPE FEATURES The buaccess from RR 12 to dirt parking alore	Structure Object  nch  cone, vertical wood plank  RATION Vinyl, simulated 6/6  ENT n/a  RES Stacked limestone chimney  uilding sits near the east side of the parcel. A side of the parcel. A side of the parcel.	PLAN T-plan  ROOF MATERIAL Asphalt shingle  WINDOWS Historic Replacement  on west (rear) elevation  e parcel closer to RR12. An asphalt curb cut and truncated drive provides thed sits near the southwest corner of the building, and a stacked
CATEGORY Building Site ARCHITECTURAL STYLE(S) Rail NO. OF STORIES 1 ROOF TYPE Cross gable WALL CLADDING Stacked limest WINDOW MATERIAL/CONFIGU FRONT PORCH TYPE/PLACEMIC CHARACTER-DEFINING FEATU LANDSCAPE FEATURES The bull access from RR 12 to dirt parking alc limestone fire pit sits near the north.	Structure Object  nch  cone, vertical wood plank  RATION Vinyl, simulated 6/6  ENT n/a  RES Stacked limestone chimney  uilding sits near the east side of the parcel. A swest corner of the building. Grass	PLAN T-plan  ROOF MATERIAL Asphalt shingle  WINDOWS Historic Replacement  on west (rear) elevation  e parcel closer to RR12. An asphalt curb cut and truncated drive provides
CATEGORY Building Site ARCHITECTURAL STYLE(S) Rail NO. OF STORIES 1 ROOF TYPE Cross gable WALL CLADDING Stacked limest WINDOW MATERIAL/CONFIGU  FRONT PORCH TYPE/PLACEMI  CHARACTER-DEFINING FEATU  LANDSCAPE FEATURES The buse access from RR 12 to dirt parking alc limestone fire pit sits near the northwoline the north and south sides of the	Structure Object  nch  cone, vertical wood plank  RATION Vinyl, simulated 6/6  ENT n/a  RES Stacked limestone chimney  uilding sits near the east side of the parcel. A swest corner of the building. Grass	PLAN T-plan  ROOF MATERIAL Asphalt shingle  WINDOWS Historic Replacement  on west (rear) elevation  e parcel closer to RR12. An asphalt curb cut and truncated drive provides thed sits near the southwest corner of the building, and a stacked
CATEGORY Building Site ARCHITECTURAL STYLE(S) Rail NO. OF STORIES 1 ROOF TYPE Cross gable WALL CLADDING Stacked limest WINDOW MATERIAL/CONFIGU FRONT PORCH TYPE/PLACEMIC CHARACTER-DEFINING FEATU LANDSCAPE FEATURES The bull access from RR 12 to dirt parking alc limestone fire pit sits near the north.	Structure Object  nch  cone, vertical wood plank  RATION Vinyl, simulated 6/6  ENT n/a  RES Stacked limestone chimney  uilding sits near the east side of the parcel. A swest corner of the building. Grass	PLAN T-plan  ROOF MATERIAL Asphalt shingle  WINDOWS Historic Replacement  on west (rear) elevation  e parcel closer to RR12. An asphalt curb cut and truncated drive provides thed sits near the southwest corner of the building, and a stacked
CATEGORY Building Site ARCHITECTURAL STYLE(S) Rail NO. OF STORIES 1 ROOF TYPE Cross gable WALL CLADDING Stacked limest WINDOW MATERIAL/CONFIGU  FRONT PORCH TYPE/PLACEMI  CHARACTER-DEFINING FEATU  LANDSCAPE FEATURES The buse access from RR 12 to dirt parking alc limestone fire pit sits near the northwoline the north and south sides of the	Structure Object  nch  cone, vertical wood plank  RATION Vinyl, simulated 6/6  ENT n/a  RES Stacked limestone chimney  uilding sits near the east side of the parcel. A swest corner of the building. Grass	PLAN T-plan  ROOF MATERIAL Asphalt shingle  WINDOWS Historic Replacement  on west (rear) elevation  e parcel closer to RR12. An asphalt curb cut and truncated drive provides thed sits near the southwest corner of the building, and a stacked
CATEGORY Building Site ARCHITECTURAL STYLE(S) Rank NO. OF STORIES 1 ROOF TYPE Cross gable WALL CLADDING Stacked limest WINDOW MATERIAL/CONFIGU FRONT PORCH TYPE/PLACEMIC CHARACTER-DEFINING FEATU LANDSCAPE FEATURES The buse access from RR 12 to dirt parking alc limestone fire pit sits near the northwoline the north and south sides of the	Structure Object  nch  cone, vertical wood plank  RATION Vinyl, simulated 6/6  ENT n/a  RES Stacked limestone chimney  uilding sits near the east side of the parcel. A swest corner of the building. Grass	PLAN T-plan  ROOF MATERIAL Asphalt shingle  WINDOWS Historic Replacement  on west (rear) elevation  e parcel closer to RR12. An asphalt curb cut and truncated drive provides thed sits near the southwest corner of the building, and a stacked

### OLD FITZHUGH ROAD HISTORIC DISTRICT | RESOURCE #5A

ARCHITECTURAL HISTORY	
CONSTRUCTION DATE c. 1970	DISTRICT PERIOD OF SIGNIFICANCE 1881-1970
MOVED No Yes, Date	
HISTORIC CONTEXT Originally part of the Nelson M. Davidson pro	operty, later conveyed to James R. Hall. Previous owners include L.E. and
Mary Dupuy (1970s), Don Dupuy (1980), Lowie Edward Walker and She	erly Elayne Walker (1980-1984), sold to Steve and Kay Carter in 1984.
PRIORITY ASSESSMENT	
TRIORITT ASSESSMENT	
PRIORITY ⊠High ☐ Medium ☐ Low	
INTEGRITY   ☐ Location ☐ Setting ☐ Design ☐ Materials ☐ Wo	rkmanship   Feeling   Association   Not historic-age
<b>ALTERATIONS</b> Non-historic windows; c. 2023 wooden pergola add	ded to the west (rear) elevation.

## **LOCATION MAP**

**ENDANGERED** ⊠No ☐Yes

NOTES





View NW | West (primary) elevation facing RR 12



View SE | North and east (rear) elevations

### OLD FITZHUGH ROAD HISTORIC DISTRICT | RESOURCE #5B

ANCILLARY STRUCTURE #5B				
CATEGORY ⊠Building ☐Site ☐Structure ☐Object	CONSTRUCTION DATE Unknown, likely not historic-age			
CURRENT USE Shed	HISTORIC USE Likely not historic-age			
NO. OF STORIES 1	EXTERIOR WALL CLADDING Vertical wood plank			
ROOF TYPE Gable	ROOF MATERIAL Asphalt shingle			
NOTES				
PRIORITY ASSESSMENT				
PRIORITY High Medium Low				
INTEGRITY Location Setting Design Materials Workmanship Feeling Association Not historic-age				
ALTERATIONS Not historic-age; no alterations noted.				
NOTES				

## **PHOTOGRAPH**

**ENDANGERED** ⊠No ☐ Yes



View SE | North and east (rear) elevations

IDEN		~ V.	TI		п
IUEI		<b>∞,</b> Δ\	111	war.	`

<b>ADDRESS</b> 28101 RR 12		
CITY/TOWN Dripping Springs		
COUNTY Hays	STATE TX	
HISTORIC NAME n/a		
CURRENT NAME Sunday Bookshop		
<b>LAT</b> 30.199564	<b>LONG</b> -98.087335	
PARCEL# R17936		
LEGAL DESCRIPTION A0415 PH	ILIP A SMITH SURVEY, ACRES 0.3	5
OWNER NAME Frechette Holding	IS LLC	
OWNER ADDRESS 8504 Bear Cr	eek Dr	
Austin, TX 78	737	
HISTORIC USE Domestic / Single		
CURRENT USE Commerce/ Speci	alty Store	
ARCHITECTURAL INFORM		
CATEGORY ⊠Building ☐Site ☐	]Structure	ACREAGE 0.35
ARCHITECTURAL STYLE(S) Nat	ional Folk — Gable-Front-&-Wing	
NO. OF STORIES 1		<b>PLAN</b> Compound T-plan with wing
ROOF TYPE Cross gable		ROOF MATERIAL Standing-seam metal
WALL CLADDING Wood clapboa	rd	WINDOWS ⊠Historic □Replacement
WINDOW MATERIAL/CONFIGU	RATION Wood sash, double-hur	ng, 2/2
FRONT PORCH TYPE/PLACEME	ENT Non-historic one-half east e	evation porch, non-historic L-shaped west elevation porch
CHARACTER-DEFINING FEATU	RES Gable returns, simple corne	r pilasters
LANDSCAPE FEATURES The bu	ilding sits near the middle of the p	parcel. A gravel drive/parking lot extends along the south side of the
parcel and extends between RR 12 a	nd Old Fitzhugh Road. Grass and	trees cover the remainder of the parcel.
NOTES Concrete foundation dates	to c. 2016, after the building was	moved. Converted to commercial use c. 2015. Faces RR 12.
ANCILLARY STRUCTURES ⊠N	o Yes	

### OLD FITZHUGH ROAD HISTORIC DISTRICT | RESOURCE #6

ARCHITECTURAL HISTORY				
CONSTRUCTION DATE 1907	DISTRICT PERIOD OF SIGNIFICANCE 1881-1970			
MOVED ☐ No ☐ Yes, Date c. 2015				
HISTORIC CONTEXT Originally part of the Nelson M. Davidson pro	operty, later conveyed to James R. Hall. Previous owners include CB and			
Mary Blowers (1971-2010), Voorheis Family Trust (2010), and Alisa Nau	mann (2014-2017). The current building was moved to this location ca.			
2015 from Rainey Street in Austin. CAD lists the construction date as 1	907.			
PRIORITY ASSESSMENT				
PRIORITY ☐ High ☐ Medium ☐ Low				
INTEGRITY  □Location  □Setting  □Design  □Materials  □Workmanship  □Feeling  □Association  □Not historic-age				
<b>ALTERATIONS</b> C. 2015, moved from original location on Rainey Str	eet in Austin; c. 2016, concrete foundation and east/west elevation			
porches added.				

## **LOCATION MAP**

**ENDANGERED** ⊠No ☐Yes

**NOTES** Moved outside the period of significance.





View NE | West elevation facing Old Fitzhugh Road



View NW | East (primary) and south elevations

IDE	NIT	па	CAT	IAAL
IDE	: N I		LAI	ION

ADDRESS 730 Old Fitzhugh Road,	801 Old Fitzhugh Road	
CITY/TOWN Dripping Springs		
COUNTY Hays STAT		
HISTORIC NAME William Roberts House		
CURRENT NAME n/a		
<b>LAT</b> 30.199535	<b>LONG</b> -98.087931	
PARCEL# R17905, R17906		
<b>LEGAL DESCRIPTION</b> A0415 PHI	LIP A SMITH SURVEY, ACRES 1.0	0,
A0415 PHILIP A SMITH SURVEY, ACE	RES 0.32	
OWNER NAME Katter LLC		
OWNER ADDRESS 130 Dream Ln		
Concord, VT (	05824-9697	
<b>HISTORIC USE</b> Domestic / Single	Dwelling	
<b>CURRENT USE</b> Domestic / Single	Dwelling	
ARCHITECTURAL INFORM	IATION	
CATEGORY ⊠Building ☐Site ☐		ACREAGE 1.32
ARCHITECTURAL STYLE(S) Ver		ACREAGE 1.32
ARCHITECTURAL STYLE(S) Ver NO. OF STORIES 1		ACREAGE 1.32  PLAN Rectangular
ARCHITECTURAL STYLE(S) Ver		
ARCHITECTURAL STYLE(S) Ver NO. OF STORIES 1	nacular Craftsman	PLAN Rectangular
ARCHITECTURAL STYLE(S) Ver NO. OF STORIES 1 ROOF TYPE Gable	nacular Craftsman	PLAN Rectangular  ROOF MATERIAL Standing-seam metal, corrugated metal on porch  WINDOWS Historic Replacement
ARCHITECTURAL STYLE(S) Ver NO. OF STORIES 1 ROOF TYPE Gable WALL CLADDING Asbestos shing	nacular Craftsman	PLAN Rectangular  ROOF MATERIAL Standing-seam metal, corrugated metal on porch  WINDOWS Historic Replacement
ARCHITECTURAL STYLE(S) Verino. OF STORIES 1  ROOF TYPE Gable  WALL CLADDING Asbestos shing  WINDOW MATERIAL/CONFIGURE	nacular Craftsman  Jle  RATION Wood sash, double-hur	PLAN Rectangular  ROOF MATERIAL Standing-seam metal, corrugated metal on porch  WINDOWS Historic Replacement
ARCHITECTURAL STYLE(S) Verino. OF STORIES 1  ROOF TYPE Gable  WALL CLADDING Asbestos shing  WINDOW MATERIAL/CONFIGURE  FRONT PORCH TYPE/PLACEME	nacular Craftsman  lle  RATION Wood sash, double-hur  ENT Full front porch with front ga	PLAN Rectangular  ROOF MATERIAL Standing-seam metal, corrugated metal on porch  WINDOWS Historic Replacement  g, 4/4  ble roof, square wood columns, and concrete slab base.
ARCHITECTURAL STYLE(S) Verino. OF STORIES 1  ROOF TYPE Gable  WALL CLADDING Asbestos shing  WINDOW MATERIAL/CONFIGURE	nacular Craftsman  lle  RATION Wood sash, double-hur  ENT Full front porch with front ga	PLAN Rectangular  ROOF MATERIAL Standing-seam metal, corrugated metal on porch  WINDOWS Historic Replacement  g, 4/4  ble roof, square wood columns, and concrete slab base.
ARCHITECTURAL STYLE(S) Verino. OF STORIES 1  ROOF TYPE Gable  WALL CLADDING Asbestos shing  WINDOW MATERIAL/CONFIGURE  FRONT PORCH TYPE/PLACEME	nacular Craftsman  lle  RATION Wood sash, double-hur  ENT Full front porch with front ga	PLAN Rectangular  ROOF MATERIAL Standing-seam metal, corrugated metal on porch  WINDOWS Historic Replacement  g, 4/4  ble roof, square wood columns, and concrete slab base.
ARCHITECTURAL STYLE(S) Verino. OF STORIES 1  ROOF TYPE Gable  WALL CLADDING Asbestos shing WINDOW MATERIAL/CONFIGURE  FRONT PORCH TYPE/PLACEME  CHARACTER-DEFINING FEATUR	nacular Craftsman  Je  RATION Wood sash, double-hur  ENT Full front porch with front ga	PLAN Rectangular  ROOF MATERIAL Standing-seam metal, corrugated metal on porch  WINDOWS Historic Replacement  g, 4/4  ble roof, square wood columns, and concrete slab base.  after tails
ARCHITECTURAL STYLE(S) Verino. OF STORIES 1  ROOF TYPE Gable  WALL CLADDING Asbestos shing WINDOW MATERIAL/CONFIGURE  FRONT PORCH TYPE/PLACEME  CHARACTER-DEFINING FEATUR  LANDSCAPE FEATURES The but	RATION Wood sash, double-hur ENT Full front porch with front ga RES Minimal detailing, exposed i	PLAN Rectangular  ROOF MATERIAL Standing-seam metal, corrugated metal on porch  WINDOWS Historic Replacement  g, 4/4  ble roof, square wood columns, and concrete slab base.  after tails  e parcel, close to Old Fitzhugh Road. A gravel-covered parking area is
ARCHITECTURAL STYLE(S) Verino. OF STORIES 1  ROOF TYPE Gable  WALL CLADDING Asbestos shing WINDOW MATERIAL/CONFIGURE  FRONT PORCH TYPE/PLACEME  CHARACTER-DEFINING FEATUR  LANDSCAPE FEATURES The building and the	RATION Wood sash, double-hur ENT Full front porch with front ga RES Minimal detailing, exposed a ilding sits near the east side of the e road. A garage sits to the north	PLAN Rectangular  ROOF MATERIAL Standing-seam metal, corrugated metal on porch  WINDOWS Historic Replacement  g, 4/4  ble roof, square wood columns, and concrete slab base.  after tails  e parcel, close to Old Fitzhugh Road. A gravel-covered parking area is of the building and a second dwelling sits to the south. A gravel drive
ARCHITECTURAL STYLE(S) Verino. OF STORIES 1  ROOF TYPE Gable  WALL CLADDING Asbestos shing WINDOW MATERIAL/CONFIGURE  FRONT PORCH TYPE/PLACEME  CHARACTER-DEFINING FEATUR  LANDSCAPE FEATURES The bullocated between the building and the extends through the parcel leading to	RATION Wood sash, double-hur ENT Full front porch with front ga RES Minimal detailing, exposed a ilding sits near the east side of the e road. A garage sits to the north	PLAN Rectangular  ROOF MATERIAL Standing-seam metal, corrugated metal on porch  WINDOWS Historic Replacement  g, 4/4  ble roof, square wood columns, and concrete slab base.  after tails  e parcel, close to Old Fitzhugh Road. A gravel-covered parking area is
ARCHITECTURAL STYLE(S) Verino. OF STORIES 1  ROOF TYPE Gable  WALL CLADDING Asbestos shing WINDOW MATERIAL/CONFIGURE  FRONT PORCH TYPE/PLACEME  CHARACTER-DEFINING FEATUR  LANDSCAPE FEATURES The building and the	RATION Wood sash, double-hur ENT Full front porch with front ga RES Minimal detailing, exposed a ilding sits near the east side of the e road. A garage sits to the north	PLAN Rectangular  ROOF MATERIAL Standing-seam metal, corrugated metal on porch  WINDOWS Historic Replacement  g, 4/4  ble roof, square wood columns, and concrete slab base.  after tails  e parcel, close to Old Fitzhugh Road. A gravel-covered parking area is of the building and a second dwelling sits to the south. A gravel drive
ARCHITECTURAL STYLE(S) Verino. OF STORIES 1  ROOF TYPE Gable  WALL CLADDING Asbestos shing WINDOW MATERIAL/CONFIGURE  FRONT PORCH TYPE/PLACEME  CHARACTER-DEFINING FEATUR  LANDSCAPE FEATURES The bullocated between the building and the extends through the parcel leading to	RATION Wood sash, double-hur ENT Full front porch with front ga RES Minimal detailing, exposed a ilding sits near the east side of the e road. A garage sits to the north	PLAN Rectangular  ROOF MATERIAL Standing-seam metal, corrugated metal on porch  WINDOWS Historic Replacement  g, 4/4  ble roof, square wood columns, and concrete slab base.  after tails  e parcel, close to Old Fitzhugh Road. A gravel-covered parking area is of the building and a second dwelling sits to the south. A gravel drive
ARCHITECTURAL STYLE(S) Verino. OF STORIES 1  ROOF TYPE Gable  WALL CLADDING Asbestos shing WINDOW MATERIAL/CONFIGURE  FRONT PORCH TYPE/PLACEME  CHARACTER-DEFINING FEATUR  LANDSCAPE FEATURES The bullocated between the building and the extends through the parcel leading to	RATION Wood sash, double-hur ENT Full front porch with front ga RES Minimal detailing, exposed a ilding sits near the east side of the e road. A garage sits to the north	PLAN Rectangular  ROOF MATERIAL Standing-seam metal, corrugated metal on porch  WINDOWS Historic Replacement  g, 4/4  ble roof, square wood columns, and concrete slab base.  after tails  e parcel, close to Old Fitzhugh Road. A gravel-covered parking area is of the building and a second dwelling sits to the south. A gravel drive
ARCHITECTURAL STYLE(S) Verino. OF STORIES 1  ROOF TYPE Gable  WALL CLADDING Asbestos shing WINDOW MATERIAL/CONFIGURE  FRONT PORCH TYPE/PLACEME  CHARACTER-DEFINING FEATUR  LANDSCAPE FEATURES The building and the extends through the parcel leading to NOTES	nacular Craftsman  Je  RATION Wood sash, double-hur  ENT Full front porch with front ga  RES Minimal detailing, exposed of the lider of	PLAN Rectangular  ROOF MATERIAL Standing-seam metal, corrugated metal on porch  WINDOWS Historic Replacement  g, 4/4  ble roof, square wood columns, and concrete slab base.  after tails  e parcel, close to Old Fitzhugh Road. A gravel-covered parking area is of the building and a second dwelling sits to the south. A gravel drive

### OLD FITZHUGH ROAD HISTORIC DISTRICT | RESOURCE #7A

ARCHITECTURAL HISTORY				
CONSTRUCTION DATE c. 1945	DISTRICT PERIOD OF SIGNIFICANCE 1881-1970			
MOVED ⊠No ☐Yes, Date				
HISTORIC CONTEXT This property encompasses portions of two lots originally part of P.L. Turner landholdings. This portion of the lot				
contains the William Allison Roberts House, likely constructed 1945 when the Roberts purchased the property from Turner. Remained in the				
Roberts family until it was sold to Leslie Renfro in 2011.				

PRIORITY ASSESSMENT
PRIORITY High Medium Low
INTEGRITY
ALTERATIONS Non-original roof; non-original porch posts; c. 2019 entry doors.
NOTES
ENDANGERED No Yes

## **LOCATION MAP**





View SW | North and west (primary) elevations



View NW | West (primary) and south elevations

### OLD FITZHUGH ROAD HISTORIC DISTRICT | RESOURCE #7B

ANCILLARY STRUCTURE #7B				
CATEGORY ⊠Building ☐Site ☐Structure ☐Object	CONSTRUCTION DATE c. 1945			
CURRENT USE Garage	HISTORIC USE Garage			
NO. OF STORIES 1	EXTERIOR WALL CLADDING Corrugated metal			
ROOF TYPE Gable	ROOF MATERIAL Corrugated metal			
NOTES Likely constructed at the same time as the main building. Roof material, cladding, and doors appear to be replacements.				
DDIODITY ACCECCATAIT				

PRIORITY ASSESSMENT
PRIORITY High Medium Low
INTEGRITY   ☐ Location ☐ Setting ☐ Design ☐ Materials ☐ Workmanship ☐ Feeling ☐ Association ☐ Not historic-age
ALTERATIONS Non-original roof; non-original siding; non-original doors.
NOTES
ENDANGERED No Yes

## **PHOTOGRAPH**



View SW | North and west elevations

### OLD FITZHUGH ROAD HISTORIC DISTRICT | RESOURCE #7C

ANCILLARY STRUCTURE #7C	
CATEGORY Building Site Structure Object	CONSTRUCTION DATE c. 1940
CURRENT USE Domestic / Single Dwelling	HISTORIC USE Domestic / Single Dwelling
NO. OF STORIES 1	EXTERIOR WALL CLADDING Stucco
ROOF TYPE Front gable	ROOF MATERIAL Corrugated metal

**NOTES** This was likely the original home of Wade and Velma Turner. Wade was a local stonemason. Noah Edwards purchased a larger tract of land from E.O Wiley . Jr. in 1959 that included this parcel. In 1960 Lupe and Aggie Lerma purchased the lot with the small house from Noah Edwards. They sold property to Benito F. Garza in 1978. Garza's son Ramiro "Ramsey" purchased it in 1997.

PRIORITY ASSESSMENT
PRIORITY High Medium Low
INTEGRITY
ALTERATIONS Likely non-original siding; likely non-original porch posts.
NOTES
ENDANGERED No Yes

### **PHOTOGRAPH**



View SW | East (primary) and north elevations,,

10		ш	A 4 5	
11 )	-r		CA	 101

**CITY/TOWN** Dripping Springs

**ADDRESS** 650 Old Fitzhugh Road, 28109 RR 12

COUNTY Hays STATE TX		O VIVE MENT OF THE PROPERTY OF			
HISTORIC NAME n/a					
CURRENT NAME n/a					
<b>LAT</b> 30.199283	<b>LONG</b> -98.087581				
PARCEL# R17935					
<b>LEGAL DESCRIPTION</b> ABS 415 9-	-2316-01-07 PHILIP A SMITH				
SURVEY 0.30 AC GEO#90401244					
OWNER NAME Ziegler, Cari & Ken					
OWNER ADDRESS PO Box 799					
Dripping Sprin	ıgs, TX 78620				
HISTORIC USE Domestic / Single	Dwelling				
CURRENT USE Domestic / Single	Dwelling				
ARCHITECTURAL INFORM	ATION				
CATEGORY ⊠Building □Site □	Structure Object	ACREAGE 0.3			
ARCHITECTURAL STYLE(S) Nati	onal Folk, Hall-&-Parlor				
NO. OF STORIES 1		PLAN Rectangular			
ROOF TYPE Side gable		ROOF MATERIAL Standing-seam metal			
WALL CLADDING Wooden clapboard		WINDOWS ⊠Historic ⊠Replacement			
WINDOW MATERIAL/CONFIGURATION Some historic wood sash, double-hung, 6/4 with non-historic aluminum frame storms. Some non-					
historic vinyl frame, single sash, singl	e lite. Building retains historic woo	od window surrounds.			
FRONT PORCH TYPE/PLACEME	NT The front porch roof extends	across the full west (primary) elevation, supported by log posts. A non-			
historic wood stoop with wood railing	js extends from the primary entra	nce behind the log posts.			
CHARACTER-DEFINING FEATUR	<b>₹ES</b> Wood door and window surr	rounds			
LANDSCAPE FEATURES The ma	in building sits near the west side	of the parcel. The parcel slopes slightly toward OFR. Non-original brick			
masonry steps lead to the front stoop	o. A gravel drive occupies the nor	thwest corner of the parcel. A secondary building is located to the east of			
the main building, oriented toward RI	R 12, and a gravel drive and parkir	ng lot wraps around its east and north elevations. Grass, trees, and shrubs			
cover the remainder of the parcel.					
NOTES					
ANCILLARY STRUCTURES No building	Yes Secondary building to th	e east of the main building, shed near the northeast corner of the main			

### OLD FITZHUGH ROAD HISTORIC DISTRICT | RESOURCE #8A

# ARCHITECTURAL HISTORY CONSTRUCTION DATE 1900 MOVED No Yes, Date Unknown HISTORIC CONTEXT Originally part of the P.L. Turner landholdings that were later sold to C.W. Spillar (1946) and then Nelson M. Davidson

**HISTORIC CONTEXT** Originally part of the P.L. Turner landholdings that were later sold to C.W. Spillar (1946) and then Nelson M. Davidson (1953) and James R. Hall (1959). Later owners include George and Florence Johnson and their heirs (1971-1996), Billie Jean Parker (1996-2000), and Cheryl Elizondo (2000-2004). Building was moved to its current location.

PRIORITY ASSESSMENT
PRIORITY High Medium Low
INTEGRITY
ALTERATIONS Some non-original windows; non-original entry door; porch has likely been altered.
NOTES
ENDANGERED No Yes

### **LOCATION MAP**





View E | West (primary) elevation



View SE | North and west (primary elevations)

### OLD FITZHUGH ROAD HISTORIC DISTRICT | RESOURCE #8B

ANCILLARY STRUCTURE #8B				
CATEGORY ⊠Building □Site □Structure □Object	CONSTRUCTION DATE c. 1975			
CURRENT USE Commerce/Trade / Specialty Store	HISTORIC USE Domestic / Single Dwelling			
NO. OF STORIES 1	EXTERIOR WALL CLADDING Brick masonry			
ROOF TYPE Side gable	ROOF MATERIAL Asphalt shingle			
<b>NOTES</b> The building was constructed between 1962 and 1980, although most likely in the 1970s following the completion of the new alignment of RR12.				

PRIORITY ASSESSMENT
PRIORITY High Medium Low
INTEGRITY □Location □Setting □Design □Materials □Workmanship □Feeling □Association ☑Not historic-age
ALTERATIONS Not historic-age; no alterations noted.
NOTES
ENDANGERED No Yes

## **PHOTOGRAPH**



View SW | North and east (primary) elevations

### OLD FITZHUGH ROAD HISTORIC DISTRICT | RESOURCE #8C

ANCILLARY STRUCTURE #8C	
CATEGORY ⊠Building ☐Site ☐Structure ☐Object	CONSTRUCTION DATE Unknown, likely not historic-age
CURRENT USE Shed	HISTORIC USE Likely not historic-age
NO. OF STORIES 1	EXTERIOR WALL CLADDING Vertical wood plank
ROOF TYPE Gable	ROOF MATERIAL Asphalt shingle
NOTES	
PRIORITY ASSESSMENT	

PRIORITY ASSESSMENT
PRIORITY High Medium Low
INTEGRITY □Location □Setting □Design □Materials □Workmanship □Feeling □Association ☑Not historic-age
ALTERATIONS Not historic-age; no alterations noted.
NOTES
ENDANGERED No Yes

## **PHOTOGRAPH**



View SW | North and east elevations

ID			C /	•		N
ıu		ГΙ		м	U	N

ADDRESS 602 Old Fitzhugh Road

CITY/TOWN Dripping Springs					
COUNTY Hays STATE TX					
HISTORIC NAME n/a					
CURRENT NAME n/a					
<b>LAT</b> 30.198987	<b>LONG</b> -98.087498				
PARCEL# R17932					
<b>LEGAL DESCRIPTION</b> ABS 415 9	-2316-01-08 P A SMITH SURVEY				
0.54 AC GEO#90401241;MELBA A					
OWNER NAME Hunt, Ryan C & An	drea L				
OWNER ADDRESS 151 Blue Creel	< Rnch	The second secon			
Dripping Sprir	ıgs, TX 78620				
HISTORIC USE Domestic / Single	- Dwelling	'			
<b>CURRENT USE</b> Domestic / Single	Dwelling				
ARCHITECTURAL INFORM					
CATEGORY ⊠Building □Site □Structure □Object Ac		ACREAGE 0.54			
ARCHITECTURAL STYLE(S) Min	imal Traditional				
NO. OF STORIES 1		PLAN U-shaped			
ROOF TYPE Side gable		ROOF MATERIAL Asphalt shingle			
WALL CLADDING Wood clapboard, corrugated metal W		WINDOWS ⊠Historic ⊠Replacement			
WINDOW MATERIAL/CONFIGUR	RATION Historic wood sash, dou	uble-hung, 6/6 on front portion; vinyl replacements on rear ell			
FRONT PORCH TYPE/PLACEME	NT Front stoop with front-gable	roof, metal columns, concrete stoop			
CHARACTER-DEFINING FEATUR	<b>KES</b> Exposed rafter tails, wood sl	hutters at west (primary) elevation window			
	<del> </del>				
	<u> </u>	f the parcel. A concrete parking pad is located at the southeast corner of			
		R and RR 12. A wood privacy fence lines the south side of the parcel			
OFR to the concrete pad. Grass and					
NOTES The front portion of the building is rectangular. An ell extends from the rear, creating an overall U-shaped plan. The ell is likely either					
original or a historic addition given th	ie same exposed rafter tail patteri	n and wall cladding.			
ANCILLARY STRUCTURES No	⊃ ∐Yes				

### OLD FITZHUGH ROAD HISTORIC DISTRICT | RESOURCE #9

## ARCHITECTURAL HISTORY CONSTRUCTION DATE c. 1940 DISTRICT PERIOD OF SIGNIFICANCE 1881-1970 MOVED No Yes, Date c. 1960 HISTORIC CONTEXT Unnamed source in DS library files states house was moved from Austin 1959-1960, confirmed via aerial analysis

**HISTORIC CONTEXT** Unnamed source in DS library files states house was moved from Austin 1959-1960, confirmed via aerial analysis. Roark lists the construction date as 1940, CAD lists 1950. Property originally part of the P.L. Turner, then to James R. Hall (1959). Later owners include John H. Greiner (1966-1972), Alice and A.H. Benney (1972-1986), Aileen Gillis (1986-1999), and later members of the Gillis family.

PRIORITY ASSESSMENT
PRIORITY High Medium Low
INTEGRITY   ☐ Location ☐ Setting ☐ Design ☐ Materials ☐ Workmanship ☐ Feeling ☐ Association ☐ Not historic-age
ALTERATIONS Non-original east (rear) addition; non-original siding on east (rear) addition.
<b>NOTES</b> The east addition is significant in size, but it does not overly detract from the integrity of the house, especially given its position at the rear.
ENDANGERED No Yes

### **LOCATION MAP**





View E | West (primary) elevation



View SE | North and west (primary) elevations

### OLD FITZHUGH ROAD HISTORIC DISTRICT | RESOURCE #9



View SW | North and east (rear) elevations



View NW | East (rear) and south elevations

IB		ΕП	0 4	-		N 11
1117	EN		( · /\	•	M	NI
-						

**ADDRESS** 27979 RR 12

CITY/TOWN Dripping Springs					
COUNTY Hays	STATE TX				
HISTORIC NAME Clower House					
CURRENT NAME Tots on 12					
<b>LAT</b> 30.198618	<b>LONG</b> -98.087507				
PARCEL# R17933					
<b>LEGAL DESCRIPTION</b> ABS 415 P	A SMITH SURVEY 0.52 AC				
GEO#90401242					
OWNER NAME Rhea, Neal & Peg	gy				
OWNER ADDRESS 3901 Green E	merald Terrace				
Austin, TX 78	739				
HISTORIC USE Domestic / Single	Dwelling				
CURRENT USE Commerce/ Busin	iess				
ARCHITECTURAL INFORM	MATION				
CATEGORY ⊠Building ☐Site ☐	Structure Object	ACREAGE 0.52			
ARCHITECTURAL STYLE(S) Rar	nch				
NO. OF STORIES 1		PLAN Rectangular			
ROOF TYPE Side gable		ROOF MATERIAL Corrugated metal			
WALL CLADDING Vinyl and limestone veneer		WINDOWS ☐ Historic ☐ Replacement			
WINDOW MATERIAL/CONFIGU	RATION Vinyl, double-hung, 1/1				
FRONT PORCH TYPE/PLACEME	ENT A non-historic canopy with	wood post supports extends over the primary entrance on the north			
elevation.					
CHARACTER-DEFINING FEATU	<b>RES</b> Limestone chimney on the	west elevation, limestone veneer cladding at base of exterior walls on all			
elevations					
LANDSCAPE FEATURES The bu	ilding sits at the south-center of	the parcel. A gravel parking lot lines the north side of the parcel, accessed			
	=	stone retaining wall lines the west side of the parcel. A wood privacy fence			
lines the west side of the parcel atop	the retaining wall as well as the	south side of the parcel. Tall metal fencing lines the north and east sides.			
	rcel around the building, which se	erves as playgrounds for the daycare. The property features a number of			
mature trees.					
NOTES					
ANCILLARY STRUCTURES N	ANCILLARY STRUCTURES No Yes				

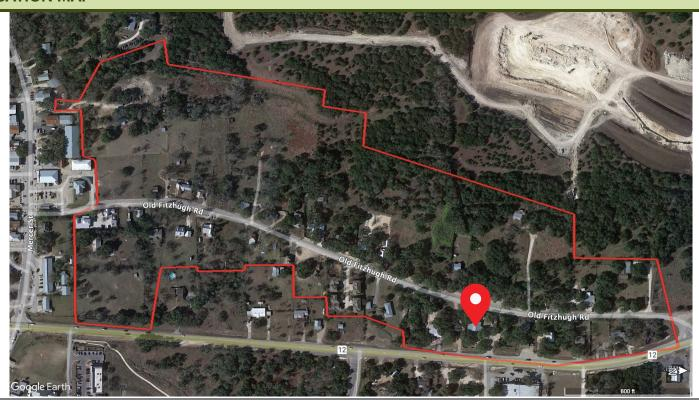
### OLD FITZHUGH ROAD HISTORIC DISTRICT | RESOURCE #10

ARCHITECTURAL HISTORY			
CONSTRUCTION DATE c. 1963	DISTRICT PERIOD OF SIGNIFICANCE 1881-1970		
MOVED ⊠No ☐Yes, Date			
HISTORIC CONTEXT James Hall sold the lot to Jonathon Clower i	n 1962. Clower subsequently built a house on the lot. Property reverted to		
Hall in 1963, was then sold to John Greiner in 1965, Calvin Knauth in 1	966, L.D. and Mary Beth Spears in 1980, then Aileen Gillis in 1985 who		
converted the property to a daycare.			
PRIORITY ASSESSMENT			
PRIORITY ☐ High ☑ Medium ☐ Low			
INTEGRITY ☐ Location ☐ Setting ☐ Design ☐ Materials ☐ Wo	orkmanship Feeling Association Not historic-age		
<b>ALTERATIONS</b> Non-original canopy; non-original vinyl siding; non-original windows; non-original entry door.			
NOTES Madelifered in a community of the ground state and a second state of the second			
<b>NOTES</b> Metal fencing surrounding the property and gravel covering	g the lawn detracts from integrity of setting and the feeling/association of a		

## **LOCATION MAP**

**ENDANGERED** ⊠No ☐Yes

rural landscape.





View SE | North and west elevations



View SE | North and west elevations

ID	ENI	ICA	NI
ш		LA	1.71

ADDRESS 601 Old Fitzhugh Road				
CITY/TOWN Dripping Springs				
COUNTY Hays STATE TX				
HISTORIC NAME P. L. Turner House				
CURRENT NAME n/a				
<b>LAT</b> 30.198689 <b>LONG</b> -98.088072				
PARCEL# R17907				
<b>LEGAL DESCRIPTION</b> A0415 PHILIP A SMITH SURVEY, ACRES 2.071				
OWNER NAME Brooks, Henry Harrison III				
OWNER ADDRESS PO Box 118				
Dripping Springs, TX 78620	Commence of the second			
HISTORIC USE Domestic / Single Dwelling				
CURRENT USE Domestic / Single Dwelling				
ADOLUTEOTUDAL INFORMATION				
ARCHITECTURAL INFORMATION				
CATEGORY ⊠Building □Site □Structure □Object	ACREAGE 2.071			
CATEGORY Building Site Structure Object  ARCHITECTURAL STYLE(S) Vernacular Craftsman				
CATEGORY Building Site Structure Object  ARCHITECTURAL STYLE(S) Vernacular Craftsman  NO. OF STORIES 1	PLAN Rectangular			
CATEGORY Building Site Structure Object  ARCHITECTURAL STYLE(S) Vernacular Craftsman  NO. OF STORIES 1  ROOF TYPE Front gable	PLAN Rectangular ROOF MATERIAL Corrugated metal			
CATEGORY Building Site Structure Object  ARCHITECTURAL STYLE(S) Vernacular Craftsman  NO. OF STORIES 1  ROOF TYPE Front gable  WALL CLADDING Wood clapboard, asbestos siding	PLAN Rectangular  ROOF MATERIAL Corrugated metal  WINDOWS Mistoric Replacement			
CATEGORY Building Site Structure Object  ARCHITECTURAL STYLE(S) Vernacular Craftsman  NO. OF STORIES 1  ROOF TYPE Front gable	PLAN Rectangular  ROOF MATERIAL Corrugated metal  WINDOWS Mistoric Replacement			
CATEGORY Building Site Structure Object  ARCHITECTURAL STYLE(S) Vernacular Craftsman  NO. OF STORIES 1  ROOF TYPE Front gable  WALL CLADDING Wood clapboard, asbestos siding  WINDOW MATERIAL/CONFIGURATION Wood sash, double-hu	PLAN Rectangular  ROOF MATERIAL Corrugated metal  WINDOWS Alistoric Replacement  ng, 1/1			
CATEGORY Building Site Structure Object  ARCHITECTURAL STYLE(S) Vernacular Craftsman  NO. OF STORIES 1  ROOF TYPE Front gable  WALL CLADDING Wood clapboard, asbestos siding  WINDOW MATERIAL/CONFIGURATION Wood sash, double-hundered from the company of the compan	PLAN Rectangular  ROOF MATERIAL Corrugated metal  WINDOWS Alistoric Replacement  ng, 1/1			
CATEGORY Building Site Structure Object  ARCHITECTURAL STYLE(S) Vernacular Craftsman  NO. OF STORIES 1  ROOF TYPE Front gable  WALL CLADDING Wood clapboard, asbestos siding  WINDOW MATERIAL/CONFIGURATION Wood sash, double-hu  FRONT PORCH TYPE/PLACEMENT Porch extends across the so wood columns, wood railing, and concrete deck.	PLAN Rectangular  ROOF MATERIAL Corrugated metal  WINDOWS Alistoric Replacement  ng, 1/1  buth half of the east (primary) elevation with a front gable roof, turned			
CATEGORY Building Site Structure Object  ARCHITECTURAL STYLE(S) Vernacular Craftsman  NO. OF STORIES 1  ROOF TYPE Front gable  WALL CLADDING Wood clapboard, asbestos siding  WINDOW MATERIAL/CONFIGURATION Wood sash, double-hundered from the company of the compan	PLAN Rectangular  ROOF MATERIAL Corrugated metal  WINDOWS Alistoric Replacement  ng, 1/1  buth half of the east (primary) elevation with a front gable roof, turned			
CATEGORY Building Site Structure Object  ARCHITECTURAL STYLE(S) Vernacular Craftsman  NO. OF STORIES 1  ROOF TYPE Front gable  WALL CLADDING Wood clapboard, asbestos siding  WINDOW MATERIAL/CONFIGURATION Wood sash, double-hu  FRONT PORCH TYPE/PLACEMENT Porch extends across the so wood columns, wood railing, and concrete deck.	PLAN Rectangular  ROOF MATERIAL Corrugated metal  WINDOWS Alistoric Replacement  ng, 1/1  buth half of the east (primary) elevation with a front gable roof, turned			
CATEGORY Building Site Structure Object  ARCHITECTURAL STYLE(S) Vernacular Craftsman  NO. OF STORIES 1  ROOF TYPE Front gable  WALL CLADDING Wood clapboard, asbestos siding  WINDOW MATERIAL/CONFIGURATION Wood sash, double-huilded by the structure of the service	PLAN Rectangular  ROOF MATERIAL Corrugated metal  WINDOWS Alistoric Replacement  ng, 1/1  buth half of the east (primary) elevation with a front gable roof, turned  er tails, turned wood porch columns			
CATEGORY Building Site Structure Object  ARCHITECTURAL STYLE(S) Vernacular Craftsman  NO. OF STORIES 1  ROOF TYPE Front gable  WALL CLADDING Wood clapboard, asbestos siding  WINDOW MATERIAL/CONFIGURATION Wood sash, double-hundered structure deck.  FRONT PORCH TYPE/PLACEMENT Porch extends across the solution wood columns, wood railing, and concrete deck.  CHARACTER-DEFINING FEATURES Eave brackets, exposed rafe.	PLAN Rectangular  ROOF MATERIAL Corrugated metal  WINDOWS Historic Replacement  ng, 1/1  buth half of the east (primary) elevation with a front gable roof, turned  er tails, turned wood porch columns  property, near OFR. Gravel covers a strip along the east side of the			
CATEGORY Building Site Structure Object  ARCHITECTURAL STYLE(S) Vernacular Craftsman  NO. OF STORIES 1  ROOF TYPE Front gable  WALL CLADDING Wood clapboard, asbestos siding  WINDOW MATERIAL/CONFIGURATION Wood sash, double-hu  FRONT PORCH TYPE/PLACEMENT Porch extends across the so wood columns, wood railing, and concrete deck.  CHARACTER-DEFINING FEATURES Eave brackets, exposed rafe  LANDSCAPE FEATURES The building sits at the east side of the property. A chainlink fence surrounds a portion of the property arounds	PLAN Rectangular  ROOF MATERIAL Corrugated metal  WINDOWS Alistoric Replacement  ng, 1/1  buth half of the east (primary) elevation with a front gable roof, turned  er tails, turned wood porch columns  property, near OFR. Gravel covers a strip along the east side of the at the building. Historic masonry gateposts stand at the southeast corner of			
CATEGORY Building Site Structure Object  ARCHITECTURAL STYLE(S) Vernacular Craftsman  NO. OF STORIES 1  ROOF TYPE Front gable  WALL CLADDING Wood clapboard, asbestos siding  WINDOW MATERIAL/CONFIGURATION Wood sash, double-hunder of the property. A chainlink fence surrounds a portion of the property around the parcel. Grass, trees, and shrubs cover the remainder of the parcel.	PLAN Rectangular  ROOF MATERIAL Corrugated metal  WINDOWS Alistoric Replacement  ng, 1/1  buth half of the east (primary) elevation with a front gable roof, turned  er tails, turned wood porch columns  property, near OFR. Gravel covers a strip along the east side of the at the building. Historic masonry gateposts stand at the southeast corner of			
CATEGORY Building Site Structure Object  ARCHITECTURAL STYLE(S) Vernacular Craftsman  NO. OF STORIES 1  ROOF TYPE Front gable  WALL CLADDING Wood clapboard, asbestos siding  WINDOW MATERIAL/CONFIGURATION Wood sash, double-hu  FRONT PORCH TYPE/PLACEMENT Porch extends across the so wood columns, wood railing, and concrete deck.  CHARACTER-DEFINING FEATURES Eave brackets, exposed rafe  LANDSCAPE FEATURES The building sits at the east side of the property. A chainlink fence surrounds a portion of the property arounds	PLAN Rectangular  ROOF MATERIAL Corrugated metal  WINDOWS Alistoric Replacement  ng, 1/1  buth half of the east (primary) elevation with a front gable roof, turned  er tails, turned wood porch columns  property, near OFR. Gravel covers a strip along the east side of the at the building. Historic masonry gateposts stand at the southeast corner of			
CATEGORY Building Site Structure Object  ARCHITECTURAL STYLE(S) Vernacular Craftsman  NO. OF STORIES 1  ROOF TYPE Front gable  WALL CLADDING Wood clapboard, asbestos siding  WINDOW MATERIAL/CONFIGURATION Wood sash, double-hunder of the property. A chainlink fence surrounds a portion of the property around the parcel. Grass, trees, and shrubs cover the remainder of the parcel.	PLAN Rectangular  ROOF MATERIAL Corrugated metal  WINDOWS Alistoric Replacement  ng, 1/1  buth half of the east (primary) elevation with a front gable roof, turned  er tails, turned wood porch columns  property, near OFR. Gravel covers a strip along the east side of the at the building. Historic masonry gateposts stand at the southeast corner of			
CATEGORY Building Site Structure Object  ARCHITECTURAL STYLE(S) Vernacular Craftsman  NO. OF STORIES 1  ROOF TYPE Front gable  WALL CLADDING Wood clapboard, asbestos siding  WINDOW MATERIAL/CONFIGURATION Wood sash, double-hunder of the property. A chainlink fence surrounds a portion of the property around the parcel. Grass, trees, and shrubs cover the remainder of the parcel.	PLAN Rectangular  ROOF MATERIAL Corrugated metal  WINDOWS Alistoric Replacement  ng, 1/1  buth half of the east (primary) elevation with a front gable roof, turned  er tails, turned wood porch columns  property, near OFR. Gravel covers a strip along the east side of the at the building. Historic masonry gateposts stand at the southeast corner of			
CATEGORY Building Site Structure Object  ARCHITECTURAL STYLE(S) Vernacular Craftsman  NO. OF STORIES 1  ROOF TYPE Front gable  WALL CLADDING Wood clapboard, asbestos siding  WINDOW MATERIAL/CONFIGURATION Wood sash, double-hunder of the property. A chainlink fence surrounds a portion of the property around the parcel. Grass, trees, and shrubs cover the remainder of the parcel.	PLAN Rectangular  ROOF MATERIAL Corrugated metal  WINDOWS Historic Replacement  ng, 1/1  buth half of the east (primary) elevation with a front gable roof, turned  er tails, turned wood porch columns  property, near OFR. Gravel covers a strip along the east side of the the building. Historic masonry gateposts stand at the southeast corner of			

### OLD FITZHUGH ROAD HISTORIC DISTRICT | RESOURCE #11A

ARCHITECTURAL HISTORY					
CONSTRUCTION DATE 1921	DISTRICT PERIOD OF SIGNIFICANCE 1881-1970				
MOVED No Yes, Date					
HISTORIC CONTEXT The homesite of P.L. Turner, who owned the property until his death in 1956. In 1959 it appears the property was subdivided, and the lot was sold to Noah Edwards, and later Raymond and Betty Whisenant (1966). Whisenant family retained property until 2013. Historic masonry gatepost has '1937' etched into concrete curb.					

PRIORITY ASSESSMENT
PRIORITY High Medium Low
INTEGRITY
<b>ALTERATIONS</b> Non-original siding; non-original entry door. Historic wood clapboards extant at porch; historic clapboards may be extant
under non-original asbestos siding.
NOTES
ENDANGERED No Yes

## **LOCATION MAP**






View W | East (front) elevation



View NW | East (front) and south elevations

### OLD FITZHUGH ROAD HISTORIC DISTRICT | RESOURCE #11A



View SW | Masonry fence posts



View NW | 1937 date at masonry fence post

### OLD FITZHUGH ROAD HISTORIC DISTRICT | RESOURCE #11B

ANCILLARY STRUCTURE #11B					
CATEGORY Building Site Structure Object	CONSTRUCTION DATE c. 1930				
CURRENT USE Shed	HISTORIC USE Shed				
NO. OF STORIES 1	EXTERIOR WALL CLADDING Wood plank				
ROOF TYPE Gable, shed	ROOF MATERIAL Corrugated metal				
NOTES					
PRIORITY ASSESSMENT					
PRIORITY High Medium Low					
INTEGRITY  \( \) Location  \( \) Setting  \( \) Design  \( \) Materials  \( \) Workmanship  \( \) Feeling  \( \) Association  \( \) Not historic-age					
<b>ALTERATIONS</b> Does not appear to have any substantial alterations, although siding and roof material may have been updated over time.					

## **PHOTOGRAPH**

**ENDANGERED** ⊠No ☐Yes

NOTES



View SW | East and north elevations

### OLD FITZHUGH ROAD HISTORIC DISTRICT | RESOURCE #11C

ANCILLARY STRUCTURE #11C	
CATEGORY ⊠Building ☐Site ☐Structure ☐Object	CONSTRUCTION DATE c. 1930
CURRENT USE Shed	HISTORIC USE Shed
NO. OF STORIES 1	EXTERIOR WALL CLADDING Wood plank
ROOF TYPE Gable, shed	ROOF MATERIAL Corrugated metal
NOTES This gable outbuilding with partially unenclosed side room app	pears to be one of the few remaining domestic or agricultural
outbuildings dating to the early twentieth century.	

PRIORITY ASSESSMENT
PRIORITY High Medium Low
INTEGRITY   ☐ Location ☐ Setting ☐ Design ☐ Materials ☐ Workmanship ☐ Feeling ☐ Association ☐ Not historic-age
<b>ALTERATIONS</b> Does not appear to have any substantial alterations, although siding and roof material may have been updated over time.
NOTES
ENDANGERED No Yes

## **PHOTOGRAPH**



View SW | East and north elevations

### OLD FITZHUGH ROAD HISTORIC DISTRICT | RESOURCE #11D

ANCILLARY STRUCTURE #11D	
CATEGORY Building Site Structure Object	CONSTRUCTION DATE c. 1960
CURRENT USE Outbuilding, possible second dwelling	HISTORIC USE Outbuilding, possible second dwelling
NO. OF STORIES 1	EXTERIOR WALL CLADDING Unknown, not visible from ROW
ROOF TYPE Gable	ROOF MATERIAL Corrugated metal
<b>NOTES</b> This building is not visible from public ROW, however, it appe	ears to be a residence. It is likely the property formerly belonging to

**NOTES** This building is not visible from public ROW, however, it appears to be a residence. It is likely the property formerly belonging to Antanacio Boconegra and Eriberta Garza Boconegra and Benito Falcon Garza and Florencia Cordoba Garza (per deed V184/P390), who purchased in 1960 and subsequently built a residence.

PRIORITY ASSESSMENT
PRIORITY High Medium Low
INTEGRITY   ☐ Location ☐ Setting ☐ Design ☐ Materials ☐ Workmanship ☐ Feeling ☐ Association ☐ Not historic-age
<b>ALTERATIONS</b> Unknown, not visible from public ROW. Historic aerial photographs indicate a likely addition on the east elevation.
NOTES
ENDANGERED No Yes

### **PHOTOGRAPH**



View Google Earth 2024 Aerial | Roof

IB		ΕП	0 4	-		N 11
1117	EN		( ' /	•	M	NI
-						

DENTIFICATION	
ADDRESS 575 Old Fitzhugh Road	
CITY/TOWN Dripping Springs	
COUNTY Hays STATE TX	
HISTORIC NAME George Fry House	
CURRENT NAME n/a	
<b>LAT</b> 30.198343 <b>LONG</b> -98.088446	
PARCEL# R17910	
LEGAL DESCRIPTION A0415 PHILIP A SMITH SURVEY, ACRES 0.	50
OWNER NAME Fry, George A & Cherry Jane Needham	
, ,	
OWNER ADDRESS PO Box 425	
Buda, TX 78610	
,	
HISTORIC USE n/a, not historic age	
CURRENT USE Domestic / Single Dwelling	
ARCHITECTURAL INFORMATION	
CATEGORY ⊠Building ☐Site ☐Structure ☐Object	ACREAGE 0.50
ARCHITECTURAL STYLE(S) Minimal Traditional	
NO. OF STORIES 1	PLAN Rectangular
ROOF TYPE Side gable	ROOF MATERIAL Corrugated metal
WALL CLADDING Aluminum lap siding, coursed rubble	WINDOWS ⊠Historic □Replacement
limestone	
WINDOW MATERIAL/CONFIGURATION Aluminum frame, doub	ple-hung, 1/1
FRONT PORCH TYPE/PLACEMENT No porch; slight recessed p	orimary entrance
CHARACTER-DEFINING FEATURES Coursed rubble limestone	water table
LANDSCAPE FEATURES The building sits near the center of the	parcel, set back from OFR. A gravel drive extends from OFR to the
	f the parcel, with some mature trees between the building and OFR. A
chainlink fence surrounds the parcel.	
NOTES	
ANCILLARY STRUCTURES No Yes	
ANGILLARI SIROCIORES MINO MIES	

### OLD FITZHUGH ROAD HISTORIC DISTRICT | RESOURCE #12

ARCHITECTURAL HISTORY	
CONSTRUCTION DATE c. 1975	DISTRICT PERIOD OF SIGNIFICANCE 1881-1970
MOVED ⊠No ☐Yes, Date	
<b>HISTORIC CONTEXT</b> Originally part of the P.L. Turner landholding. Volmering's heirs sold the Garcia family .In 1975, George A. Fry purcha constructed. The Fry family still owns the home.	s, it was sold to Vanda Volmering in 1941, who built a house. In 1970 ased the property, the original house was demolished, and a new house

PRIORITY ASSESSMENT
PRIORITY High Medium Low
INTEGRITY Location Setting Design Materials Workmanship Feeling Association Not historic-age
ALTERATIONS Not historic-age; no alterations noted.
<b>NOTES</b> Although not yet 50 years old, the building retains excellent integrity from its date of construction. c. 1975.
ENDANGERED No Yes

# **LOCATION MAP**





View W | East (primary) elevation



View NW | South and east (primary) elevation

IB		ΕП	0 4	-		N 11
1117	EN		( ' /	•	M	NI
-						

<b>ADDRESS</b> 27951 RR 12		
CITY/TOWN Dripping Springs		
COUNTY Hays	STATE TX	Na.
HISTORIC NAME n/a		
CURRENT NAME n/a		
<b>LAT</b> 30.198660	<b>LONG</b> -98.087479	
PARCEL# R17931		
LEGAL DESCRIPTION A0415 P	HILIP A SMITH SURVEY, ACRES	
0.44		
OWNER NAME Red Buffalo Prop	perties LLC	
OWNER ADDRESS 1100 West A		
Austin, TX 7	78701	
HISTORIC USE Domestic / Singl	e Dwelling	
CURRENT USE Commerce/Trad	e / Business	
ARCHITECTURAL INFOR	MATION	
<b>CATEGORY</b> ⊠Building □Site	Structure Object	ACREAGE 0.44
ARCHITECTURAL STYLE(S) C	raftsman	
NO. OF STORIES 1.5		PLAN Rectangular
ROOF TYPE Front gable		
ROOT TITE THORIT Gable		ROOF MATERIAL Asphalt shingle
WALL CLADDING Wood clapbo		WINDOWS ⊠Historic □Replacement
WALL CLADDING Wood clapbo WINDOW MATERIAL/CONFIGURE (primary) gable	URATION Wood sash, double-hu	WINDOWS ☑ Historic ☐ Replacement  ng, 1/1, majority paired; Wood frame, single sash, multi-lite window in west
WALL CLADDING Wood clapbo WINDOW MATERIAL/CONFIGURE (primary) gable	URATION Wood sash, double-hu	WINDOWS ⊠Historic □Replacement
WALL CLADDING Wood clapbo WINDOW MATERIAL/CONFIGURE (primary) gable FRONT PORCH TYPE/PLACEN	URATION Wood sash, double-hu	WINDOWS ☑ Historic ☐ Replacement  ng, 1/1, majority paired; Wood frame, single sash, multi-lite window in west  rtheast corner with corner wood column
WALL CLADDING Wood clapbo WINDOW MATERIAL/CONFIGURE (primary) gable	URATION Wood sash, double-hu	WINDOWS ☑ Historic ☐ Replacement  ng, 1/1, majority paired; Wood frame, single sash, multi-lite window in west  rtheast corner with corner wood column
WALL CLADDING Wood clapbo WINDOW MATERIAL/CONFIGURE (primary) gable FRONT PORCH TYPE/PLACEN	URATION Wood sash, double-hu	WINDOWS ☑ Historic ☐ Replacement  ng, 1/1, majority paired; Wood frame, single sash, multi-lite window in west  rtheast corner with corner wood column
WALL CLADDING Wood clapbo WINDOW MATERIAL/CONFIGURE (primary) gable FRONT PORCH TYPE/PLACEM CHARACTER-DEFINING FEATURE	URATION Wood sash, double-hu  MENT Recessed front porch at no  URES Eave brackets, exposed ra	WINDOWS ☑ Historic ☐ Replacement  ng, 1/1, majority paired; Wood frame, single sash, multi-lite window in west  rtheast corner with corner wood column
WALL CLADDING Wood clapbo WINDOW MATERIAL/CONFIGURE (primary) gable FRONT PORCH TYPE/PLACEM CHARACTER-DEFINING FEATURE LANDSCAPE FEATURES The base	URATION Wood sash, double-hu  MENT Recessed front porch at no  URES Eave brackets, exposed ra  puilding sits near the center of the	WINDOWS ☑ Historic ☐ Replacement  ng, 1/1, majority paired; Wood frame, single sash, multi-lite window in west  rtheast corner with corner wood column  fter tails
WALL CLADDING Wood clapbo WINDOW MATERIAL/CONFIGURE (primary) gable FRONT PORCH TYPE/PLACEM CHARACTER-DEFINING FEATURE LANDSCAPE FEATURES The base	URATION Wood sash, double-huden RR 12 with a dirt/gravel parking	WINDOWS ☑ Historic ☐ Replacement  ng, 1/1, majority paired; Wood frame, single sash, multi-lite window in west  rtheast corner with corner wood column  fter tails  parcel along the south side. A dirt/gravel drive extends along the north
WALL CLADDING Wood clapbo WINDOW MATERIAL/CONFIGURE (primary) gable FRONT PORCH TYPE/PLACEN  CHARACTER-DEFINING FEATURE  LANDSCAPE FEATURES The beside of the parcel between OFR and	URATION Wood sash, double-huden Recessed front porch at no under the content of the ad RR 12 with a dirt/gravel parking mature trees.	WINDOWS ☑ Historic ☐ Replacement  ng, 1/1, majority paired; Wood frame, single sash, multi-lite window in west  rtheast corner with corner wood column  fter tails  parcel along the south side. A dirt/gravel drive extends along the north
WALL CLADDING Wood clapbo WINDOW MATERIAL/CONFIGURE (primary) gable FRONT PORCH TYPE/PLACEM CHARACTER-DEFINING FEATURE LANDSCAPE FEATURES The beside of the parcel between OFR an remainder of the parcel with some	URATION Wood sash, double-huden Recessed front porch at no under the content of the ad RR 12 with a dirt/gravel parking mature trees.	WINDOWS ☑ Historic ☐ Replacement  ng, 1/1, majority paired; Wood frame, single sash, multi-lite window in west  rtheast corner with corner wood column  fter tails  parcel along the south side. A dirt/gravel drive extends along the north
WALL CLADDING Wood clapbo WINDOW MATERIAL/CONFIGURE (primary) gable FRONT PORCH TYPE/PLACEM CHARACTER-DEFINING FEATURE LANDSCAPE FEATURES The beside of the parcel between OFR an remainder of the parcel with some	URATION Wood sash, double-huden Recessed front porch at no under the content of the ad RR 12 with a dirt/gravel parking mature trees.	WINDOWS ☑ Historic ☐ Replacement  ng, 1/1, majority paired; Wood frame, single sash, multi-lite window in west  rtheast corner with corner wood column  fter tails  parcel along the south side. A dirt/gravel drive extends along the north
WALL CLADDING Wood clapbo WINDOW MATERIAL/CONFIGURE (primary) gable FRONT PORCH TYPE/PLACEM CHARACTER-DEFINING FEATURE LANDSCAPE FEATURES The beside of the parcel between OFR an remainder of the parcel with some	MENT Recessed front porch at no URES Eave brackets, exposed radiation and RR 12 with a dirt/gravel parking mature trees.	WINDOWS ☑ Historic ☐ Replacement  ng, 1/1, majority paired; Wood frame, single sash, multi-lite window in west  rtheast corner with corner wood column  fter tails  parcel along the south side. A dirt/gravel drive extends along the north

### OLD FITZHUGH ROAD HISTORIC DISTRICT | RESOURCE #14

ARCHITECTURAL HISTORY	
CONSTRUCTION DATE c. 1925	DISTRICT PERIOD OF SIGNIFICANCE 1881-1970
MOVED ☐No ☐Yes, Date c. 1970	
HISTORIC CONTEXT This building does not appear on the 1962 a	erial in this location and was likely moved prior to 1983. Previous owners
of the property include Fred and Betty Garnett (1969-1971), Lewis C. a	nd Oralia Cruz (1971-1979), and Fay and Zelma F. Jones (1979-2002).
Converted to commercial use c. 2021.	

PRIORITY ASSESSMENT
PRIORITY High Medium Low
INTEGRITY ☐ Location ☐ Setting ☑ Design ☑ Materials ☑ Workmanship ☐ Feeling ☐ Association ☐ Not historic-age
<b>ALTERATIONS</b> C. 2022, ramp with wood/composite decking and metal railings added along the north elevation leading to the front
porch/primary entrance; front entrance appears to have been replaced.
NOTES A gravel parking lot covers a significant portion of the parcel to the east of the building, which somewhat detracts from integrity of
setting and the feeling/association of a rural landscape.
ENDANGERED No Yes

# **LOCATION MAP**





View W | East (primary) elevation



View SE | North and west (rear) elevations

ID		 ~ A 7		П
ID	EN	CA	ш	IVI

ADDRESS 700 Old Fitzhugh Road	I / 27951 RR 12			
CITY/TOWN Dripping Springs				
COUNTY Hays STATE TX				
HISTORIC NAME n/a				
<b>CURRENT NAME</b> Rustic Roots S	alon, BeneVita Aesthetics and			
Wellness				
<b>LAT</b> 30.198101	<b>LONG</b> -98.087469			
PARCEL# R17929		DY THE STATE OF TH		
<b>LEGAL DESCRIPTION</b> ABS 0415	P A SMITH SURVEY 0.46 AC			
GEO#90401238				
OWNER NAME Napiorkowski Ca				
OWNER ADDRESS 14909 Fitzhu	<u> </u>			
Austin, TX 78	3736			
HISTORIC USE Domestic / Single	Dwelling			
CURRENT USE Commerce/ Spec	ialty Store			
ARCHITECTURAL INFORM				
CATEGORY ⊠Building ☐Site [		ACREAGE 0.46		
ARCHITECTURAL STYLE(S) Ra	nch			
NO. OF STORIES 1		PLAN Rectangular		
ROOF TYPE Side gable		ROOF MATERIAL Corrugated metal		
WALL CLADDING Wood plank a	nd coursed rubble limestone	WINDOWS ☐ Historic ☐ Replacement		
WINDOW MATERIAL/CONFIGU	RATION Vinyl frame, double-h	ung, 4/4, 6/6, 1/1		
FRONT PORCH TYPE/PLACEM wood railings	ENT Front (west elevation) porc	h extends across 3/4 of the elevation and has square wood posts and		
CHARACTER-DEFINING FEATU	RES Coursed rubble limestone	cladding, coursed rubble limestone chimney on south elevation		
LANDSCAPE FEATURES The b	 uilding sits near the center of the	parcel, slightly closer to RR 12. Gravel parking lots sit to the east and west		
of the building, and a gravel drive extends along the south and east sides of the parcel, connecting the parking lots and OFR to RR 12. Grassy				
lawn and scattered trees cover the remainder of the parcel. A wood privacy fence extends along the south side of the parcel.				
NOTES The historic primary elevation faces OFR. The building currently has acting primary entrances facing both OFR and RR 12.				
ANCILLARY STRUCTURES	lo 🗌 Yes			

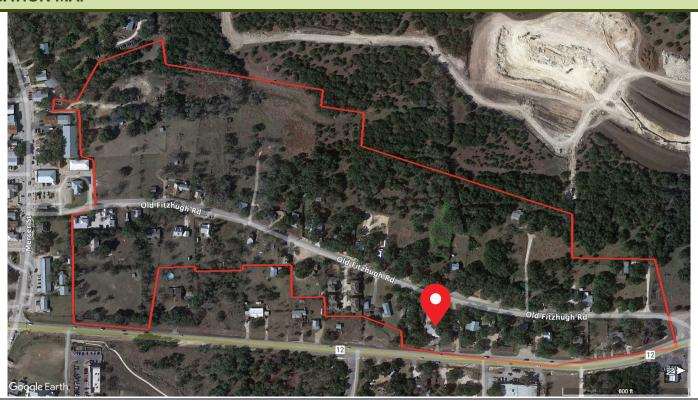
### OLD FITZHUGH ROAD HISTORIC DISTRICT | RESOURCE #15

ARCHITECTURAL HISTORY					
CONSTRUCTION DATE c. 1965	DISTRICT PERIOD OF SIGNIFICANCE 1881-1970				
MOVED ⊠No ☐Yes, Date					
HISTORIC CONTEXT Originall constructed as a dwelling. T.B. Port	er purchased from James Hall in 1973, sold to Alfred and Carol Chance				
that year. United Methodist Church purchased in 1975, then sold to Da	aisy Binkley in 1979. Juanita and Douglas Jernigan purchased in 1980, then				
sold to Carl Ann and Joseph R Felkel in 1993. Converted to commercial use c. 2019.					
PRIORITY ASSESSMENT					
PRIORITY High Medium Low					
INTEGRITY   ☐ Location ☐ Setting ☐ Design ☐ Materials ☐ Workmanship ☐ Feeling ☐ Association ☐ Not historic-age					
<b>ALTERATIONS</b> C. 2019, east (rear) elevation garage doors removed and rear porch with secondary entrance added; non-original windows;					
non-original entry doors.					
NOTEC A 11' 1 1' 1' 1' 1' 1' 1' 1' 1' 1' 1' 1'					
<b>NOTES</b> A gravel drive and parking lots cover a significant portion of	t the parcel, which detracts from integrity of setting and the				

## **LOCATION MAP**

feeling/association of a rural landscape.

**ENDANGERED** ⊠No ☐Yes





View E | West elevation



View W | East elevation

ID			C /	•		N
ıu		ГΙ		м	U	N

ADDRESS 560 Old Fitzhugh Road		
CITY/TOWN Dripping Springs		
COUNTY Hays	STATE TX	
HISTORIC NAME n/a	SIAIE	
HISTORIC NAME 11/a		
CURRENT NAME ::/-		
CURRENT NAME n/a		
LAT 00407700	LONG OF STREET	
LAT 30.197769	<b>LONG</b> -98.087634	
PARCEL# R17930		
LEGAL DESCRIPTION ABS 415 9	-2316-01-12 P A SMITH SURVEY	
0.46 AC GEO#90401239		
<b>OWNER NAME</b> Scott, John Jr		
OWNER ADDRESS DO D. 45		A STATE OF THE STA
OWNER ADDRESS PO Box 115	aga TV 79620	
Dripping Sprir	ngs, TX 78620	
HISTORIC USE Domestic / Single	Dwolling	
CURRENT USE Domestic / Single		
CORREIT OSE Domestic/ Single	Dweiling	
ARCHITECTURAL INFORM	ATION	
		ACREAGE 0.46
ARCHITECTURAL STYLE(S) Nat	ional Folk - Massed Plan	
NO. OF STORIES 1		PLAN Rectangular
ROOF TYPE Side gable		ROOF MATERIAL Corrugated metal
WALL CLADDING Wood clapboar		WINDOWS ⊠Historic □Replacement
WINDOW MATERIAL/CONFIGUR	RATION Wood sash, doubl-hung	g, 1/1; Some historic wood frame storm windows with screens are extant
FRONT PORCH TYPE/PLACEME	<b>ENT</b> Concrete pad and CMU sto-	pp
CHARACTER-DEFINING FEATUR	<b>RES</b> Curved roofline above prim	ary entrance with decorative eave brackets
LANDSCAPE FEATURES The bu	ilding sits near the west side of th	ne parcel. A gravel drive extends from OFR into the property to the south
of the building. Grass, trees, and shru	ubs cover the remainder of the pa	arcel. A wood privacy fence extends from the northeast corner of the
building north to the adjacent proper	rty's privacy fence.	
NOTES		
ANCILLARY STRUCTURES N	o Yes Shed to east (rear) of th	e main building

#### OLD FITZHUGH ROAD HISTORIC DISTRICT | RESOURCE #16A

<b>ADCL</b>	JITECTI	IDAI	HISTORY
	11 I F ( . I (	JRAI	HISIURI

**CONSTRUCTION DATE** c. 1935

**DISTRICT PERIOD OF SIGNIFICANCE** 1881-1970

MOVED ☐ No ☐ Yes, Date Unknown

**HISTORIC CONTEXT** The building was likely moved from Austin and does not appear on the 1962 aerial but does appear on the 1983 aerial. James R. Hall, county surveyor, sold the property to William R. and Bessie Scott in 1973 and was later inherited by John Scott Jr, Janie Scott, and Jessie Scott in 2020.

### PRIORITY ASSESSMENT

PRIORITY	∐High	∐Low

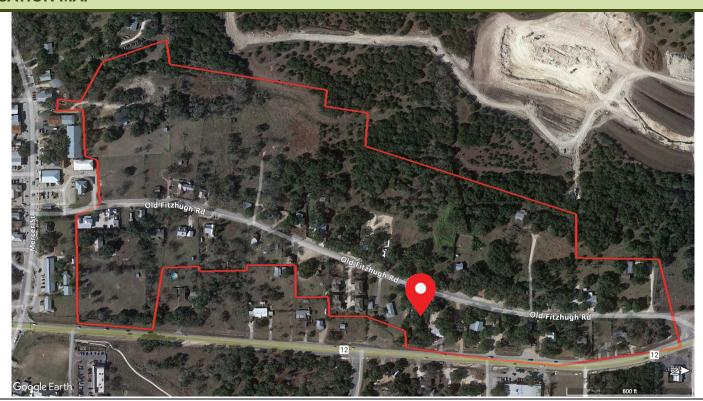
INTEGRITY \( \)\( \)Location \( \)\( \)Setting \( \)\( \)Design \( \)\( \)Materials \( \)\( \)Workmanship \( \)\( \)\( \)Feeling \( \)\( \)Association \( \)\( \)Not historic-age

**ALTERATIONS** Non-original foundation.

**NOTES** It is unknown if the building was moved within the period of significance.

**ENDANGERED** ⊠No ☐Yes

#### **LOCATION MAP**





View E | West (primary) elevation



View SE | North and west (primary) elevations

### OLD FITZHUGH ROAD HISTORIC DISTRICT | RESOURCE #16B

DATE Unknown nknown
nknown
CLADDING Wood clapboard, corrugated metal
Corrugated metal
_

PRIORITY ASSESSMENT				
PRIORITY High Medium Low				
INTEGRITY   ☐ Location ☐ Setting ☐ Design ☐ Materials ☐ Workmanship ☐ Feeling ☐ Association ☐ Not historic-age				
ALTERATIONS Non-original siding.				
NOTES It is unknown if the building was constructed within the period of significance. It does not appear on the 1962 aerial but does appear				
on the 1983 aerial.				
ENDANGERED No Yes				

## **PHOTOGRAPH**



View E | West elevation

ID	EN		ы	CI	T		N
	4 – 1	4 1 1	П		411	U	IN

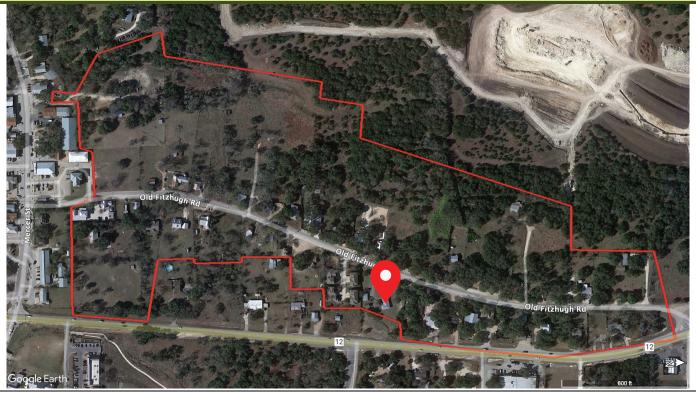
ADDRESS 766 Old Fitzhugh Road		
CITY/TOWN Dripping Springs		
COUNTY Hays ST	TATE TX	
HISTORIC NAME n/a		
CURRENT NAME Haus of Jayne		
<b>LAT</b> 30.197485 <b>LONG</b> -98.087766	5	
PARCEL# R17927		
<b>LEGAL DESCRIPTION</b> A0415 PHILIP A SMITH SURVEY	Y, ACRES 1.00	
OWNER NAME 766 Old Fitzhugh LLC		
OWNER ADDRESS 766 Old Fitzhugh Rd		
Dripping Springs, TX 78620		A STATE OF THE STA
77 3 77 3 77		The state of the s
HISTORIC USE n/a; not historic age		
<b>CURRENT USE</b> Commerce / Specialty Store		
ARCHITECTURAL INFORMATION		
		DEACE 400
CATEGORY Building Site Structure Object	AC	REAGE 1.00
ARCHITECTURAL STYLE(S) No style		•••
NO. OF STORIES 1 PLAN L-plan		· · · · · · · · · · · · · · · · · · ·
ROOF TYPE Hipped		OF MATERIAL Corrugated metal
WALL CLADDING Polygonal limestone veneer		NDOWS Historic Replacement
WINDOW MATERIAL/CONFIGURATION Vinyl frame	e, double-hung, 8	/8 and 6/6
FRONT PORCH TYPE/PLACEMENT Porch extends f	rom the west ele	vation with square wood posts and wood railings
CHARACTER-DEFINING FEATURES Polygonal limes	stone veneer	
LANDSCAPE FEATURES The building sits near the mi	iddle of the parce	el and is rotated approximately 15 degrees from true cardinal
alignment. A paved drive leads from OFR to a carport alor	ng the south side	of the parcel and a paved sidewalk leads from the drive to the main
-	h a few scattered	I throughout the parcel; grassy lawn covers the remainder of the
parcel.		
NOTES		
ANCILLARY STRUCTURES ☐ No ☐ Yes Carport and	d shed to the sou	th of the main building

### OLD FITZHUGH ROAD HISTORIC DISTRICT | RESOURCE #17A

ARCHITECTURAL HISTORY				
CONSTRUCTION DATE c. 1975	DISTRICT PERIOD OF SIGNIFICANCE 1881-1970			
MOVED ⊠No ☐Yes, Date				
HISTORIC CONTEXT CAD dates the building as 1992 but the build	ling appears on 1981 aerial. James Hall sold lot to John L. Barnes in 1971,			
although later defaulted and property went to FHA. Purchased by H. A.	Alyne Rodgers in 1975, sold to Mac Belk in 1976.			
DDIODITY ACCECCMENT				

PRIORITY ASSESSMENT
PRIORITY High Medium Low
INTEGRITY  Location  Setting  Design  Materials  Workmanship  Feeling  Association  Not historic-age
ALTERATIONS 2006, west elevation porch added.
NOTES
ENDANGERED No Yes

# **LOCATION MAP**





View E | North and west (primary) elevations



View E | West (primary) elevation

### OLD FITZHUGH ROAD HISTORIC DISTRICT | RESOURCE #17B

ANCILLARY STRUCTURE #17B	
CATEGORY ⊠Building ☐Site ☐Structure ☐Object	CONSTRUCTION DATE 1992
CURRENT USE Carport	HISTORIC USE n/a, not historic age
NO. OF STORIES 1	EXTERIOR WALL CLADDING Corrugated metal
ROOF TYPE Gable	ROOF MATERIAL Corrugated metal
NOTES	

PRIORITY ASSESSMENT
PRIORITY ☐ High ☐ Medium ☐ Low
INTEGRITY □Location □Setting □Design □Materials □Workmanship □Feeling □Association ☑Not historic-age
ALTERATIONS Not historic-age; no alterations noted.
NOTES
ENDANGERED No Yes

## **PHOTOGRAPH**




View SE | North and west elevations

### OLD FITZHUGH ROAD HISTORIC DISTRICT | RESOURCE #17C

ANCILLARY STRUCTURE #17C	
CATEGORY ⊠Building ☐Site ☐Structure ☐Object	CONSTRUCTION DATE 1992
CURRENT USE Storage shed	HISTORIC USE n/a, not historic age
NO. OF STORIES 1	EXTERIOR WALL CLADDING Aluminum lap siding
ROOF TYPE Gambrel	ROOF MATERIAL Corrugated metal
NOTES	

PRIORITY ASSESSMENT
PRIORITY ☐ High ☐ Medium ☐ Low
INTEGRITY Location Setting Design Materials Workmanship Feeling Association Not historic-age
ALTERATIONS Not historic-age; no alterations noted.
NOTES
ENDANGERED No Yes

## **PHOTOGRAPH**



View SE | North and west elevations

ID		 ~ A 7		П
ID	EN	CA	ш	IVI

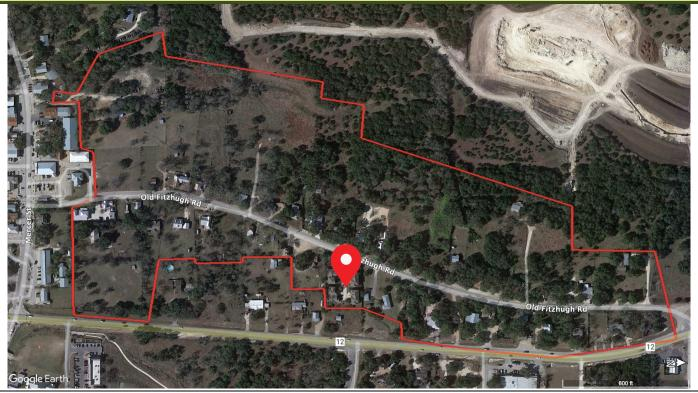
IDENTIFICATION		
ADDRESS 430 Old Fitzhugh Road		
CITY/TOWN Dripping Springs		
COUNTY Hays STATE TX		
HISTORIC NAME n/a		A SAME IN SECOND
		The state of the s
CURRENT NAME Old Fitzhugh To	ownhomes	
<b>LAT</b> 30.196905	<b>LONG</b> -98.088013	
PARCEL# See additional information		
LEGAL DESCRIPTION See additi		
OWNER NAME See additional info	ormation	
OWNER ADDRESS See additional	al information	
LUCTORIO LICE		
HISTORIC USE n/a, not historic ag CURRENT USE Domestic / Multip		
CORRENT OSE Domestic / Multip	le dweiling	
ARCHITECTURAL INFORM	MATION	
ARCHITECTURAL INFORM	IAIION	
	7	
CATEGORY ⊠Building ☐Site ☐		ACREAGE 0.948
CATEGORY Building Site ARCHITECTURAL STYLE(S) New		
CATEGORY Building Site ARCHITECTURAL STYLE(S) New NO. OF STORIES 2.5		PLAN Compound
CATEGORY Building Site ARCHITECTURAL STYLE(S) New NO. OF STORIES 2.5  ROOF TYPE Hipped	w Traditional - Craftsman	PLAN Compound  ROOF MATERIAL Asphalt shingle
CATEGORY Building Site ARCHITECTURAL STYLE(S) New NO. OF STORIES 2.5 ROOF TYPE Hipped WALL CLADDING Fiber cement, I	w Traditional - Craftsman masonry veneer	PLAN Compound  ROOF MATERIAL Asphalt shingle  WINDOWS Historic Replacement
CATEGORY Building Site ARCHITECTURAL STYLE(S) New NO. OF STORIES 2.5 ROOF TYPE Hipped WALL CLADDING Fiber cement, I	w Traditional - Craftsman masonry veneer	PLAN Compound  ROOF MATERIAL Asphalt shingle
CATEGORY Building Site ARCHITECTURAL STYLE(S) New NO. OF STORIES 2.5 ROOF TYPE Hipped WALL CLADDING Fiber cement, I WINDOW MATERIAL/CONFIGU	masonry veneer  RATION Vinyl frame, double-hu	PLAN Compound  ROOF MATERIAL Asphalt shingle  WINDOWS Historic Replacement  ng, 1/1; vinyl frame sliding casement; vinyl frame fixed single sash
CATEGORY Building Site ARCHITECTURAL STYLE(S) New NO. OF STORIES 2.5 ROOF TYPE Hipped WALL CLADDING Fiber cement, I WINDOW MATERIAL/CONFIGU	masonry veneer  RATION Vinyl frame, double-hu	PLAN Compound  ROOF MATERIAL Asphalt shingle  WINDOWS Historic Replacement
CATEGORY Building Site ARCHITECTURAL STYLE(S) New NO. OF STORIES 2.5  ROOF TYPE Hipped  WALL CLADDING Fiber cement, I WINDOW MATERIAL/CONFIGU  FRONT PORCH TYPE/PLACEME concrete deck	masonry veneer  RATION Vinyl frame, double-hu  ENT Porches at each unit entry	PLAN Compound  ROOF MATERIAL Asphalt shingle  WINDOWS Historic Replacement  ng, 1/1; vinyl frame sliding casement; vinyl frame fixed single sash  with a flat roof with gable accent, square composite posts, no railings, and
CATEGORY Building Site ARCHITECTURAL STYLE(S) New NO. OF STORIES 2.5 ROOF TYPE Hipped WALL CLADDING Fiber cement, I WINDOW MATERIAL/CONFIGU	masonry veneer  RATION Vinyl frame, double-hu  ENT Porches at each unit entry	PLAN Compound  ROOF MATERIAL Asphalt shingle  WINDOWS Historic Replacement  ng, 1/1; vinyl frame sliding casement; vinyl frame fixed single sash  with a flat roof with gable accent, square composite posts, no railings, and
CATEGORY Building Site ARCHITECTURAL STYLE(S) New NO. OF STORIES 2.5  ROOF TYPE Hipped  WALL CLADDING Fiber cement, I WINDOW MATERIAL/CONFIGU  FRONT PORCH TYPE/PLACEME concrete deck	masonry veneer  RATION Vinyl frame, double-hu  ENT Porches at each unit entry	PLAN Compound  ROOF MATERIAL Asphalt shingle  WINDOWS Historic Replacement  ng, 1/1; vinyl frame sliding casement; vinyl frame fixed single sash  with a flat roof with gable accent, square composite posts, no railings, and
CATEGORY Building Site ARCHITECTURAL STYLE(S) New NO. OF STORIES 2.5 ROOF TYPE Hipped WALL CLADDING Fiber cement, I WINDOW MATERIAL/CONFIGU FRONT PORCH TYPE/PLACEME concrete deck CHARACTER-DEFINING FEATU	masonry veneer  RATION Vinyl frame, double-hu  ENT Porches at each unit entry veneer  RES Decorative eave brackets,	PLAN Compound  ROOF MATERIAL Asphalt shingle  WINDOWS Historic Replacement  ng, 1/1; vinyl frame sliding casement; vinyl frame fixed single sash  with a flat roof with gable accent, square composite posts, no railings, and  multiple siding types
CATEGORY Building Site ARCHITECTURAL STYLE(S) New NO. OF STORIES 2.5 ROOF TYPE Hipped WALL CLADDING Fiber cement, I WINDOW MATERIAL/CONFIGU FRONT PORCH TYPE/PLACEME concrete deck CHARACTER-DEFINING FEATU	masonry veneer  RATION Vinyl frame, double-hu  ENT Porches at each unit entry venes.  RES Decorative eave brackets,  uildings are arranged at the north	PLAN Compound  ROOF MATERIAL Asphalt shingle  WINDOWS Historic Replacement  ng, 1/1; vinyl frame sliding casement; vinyl frame fixed single sash  with a flat roof with gable accent, square composite posts, no railings, and  multiple siding types  and south sides of the parcel facing a short paved cul-de-sac. Paved
CATEGORY Building Site ARCHITECTURAL STYLE(S) New NO. OF STORIES 2.5 ROOF TYPE Hipped WALL CLADDING Fiber cement, I WINDOW MATERIAL/CONFIGU FRONT PORCH TYPE/PLACEME concrete deck CHARACTER-DEFINING FEATU LANDSCAPE FEATURES The building drives lead to garages in each building	masonry veneer  RATION Vinyl frame, double-hu  ENT Porches at each unit entry veneer  RES Decorative eave brackets,  uildings are arranged at the north ing. Wood privacy fences surrour	PLAN Compound  ROOF MATERIAL Asphalt shingle  WINDOWS Historic Replacement  ng, 1/1; vinyl frame sliding casement; vinyl frame fixed single sash  with a flat roof with gable accent, square composite posts, no railings, and  multiple siding types
CATEGORY Building Site ARCHITECTURAL STYLE(S) New NO. OF STORIES 2.5 ROOF TYPE Hipped WALL CLADDING Fiber cement, I WINDOW MATERIAL/CONFIGU FRONT PORCH TYPE/PLACEME concrete deck CHARACTER-DEFINING FEATU LANDSCAPE FEATURES The building drives lead to garages in each building landscaping beds with young trees in the concrete section of the c	masonry veneer  RATION Vinyl frame, double-hu  ENT Porches at each unit entry of the control of	PLAN Compound  ROOF MATERIAL Asphalt shingle  WINDOWS Historic Replacement  ng, 1/1; vinyl frame sliding casement; vinyl frame fixed single sash  with a flat roof with gable accent, square composite posts, no railings, and  multiple siding types  and south sides of the parcel facing a short paved cul-de-sac. Paved  d the backyards and line the east side of the parcel. Stone-lined  g trees line the cul-de-sac. Grassy lawn covers the remainder of the parcel.
CATEGORY Building Site ARCHITECTURAL STYLE(S) New NO. OF STORIES 2.5 ROOF TYPE Hipped WALL CLADDING Fiber cement, I WINDOW MATERIAL/CONFIGU FRONT PORCH TYPE/PLACEME concrete deck CHARACTER-DEFINING FEATU LANDSCAPE FEATURES The building drives lead to garages in each building	masonry veneer  RATION Vinyl frame, double-hu  ENT Porches at each unit entry of the control of	PLAN Compound  ROOF MATERIAL Asphalt shingle  WINDOWS Historic Replacement  ng, 1/1; vinyl frame sliding casement; vinyl frame fixed single sash  with a flat roof with gable accent, square composite posts, no railings, and  multiple siding types  and south sides of the parcel facing a short paved cul-de-sac. Paved  d the backyards and line the east side of the parcel. Stone-lined  g trees line the cul-de-sac. Grassy lawn covers the remainder of the parcel.
CATEGORY Building Site ARCHITECTURAL STYLE(S) New NO. OF STORIES 2.5 ROOF TYPE Hipped WALL CLADDING Fiber cement, I WINDOW MATERIAL/CONFIGU FRONT PORCH TYPE/PLACEME concrete deck CHARACTER-DEFINING FEATU LANDSCAPE FEATURES The building drives lead to garages in each building landscaping beds with young trees in the concrete section of the c	masonry veneer  RATION Vinyl frame, double-hu  ENT Porches at each unit entry of the control of	PLAN Compound  ROOF MATERIAL Asphalt shingle  WINDOWS Historic Replacement  ng, 1/1; vinyl frame sliding casement; vinyl frame fixed single sash  with a flat roof with gable accent, square composite posts, no railings, and  multiple siding types  and south sides of the parcel facing a short paved cul-de-sac. Paved  d the backyards and line the east side of the parcel. Stone-lined  g trees line the cul-de-sac. Grassy lawn covers the remainder of the parcel.
CATEGORY Building Site ARCHITECTURAL STYLE(S) New NO. OF STORIES 2.5 ROOF TYPE Hipped WALL CLADDING Fiber cement, I WINDOW MATERIAL/CONFIGU FRONT PORCH TYPE/PLACEME concrete deck CHARACTER-DEFINING FEATU LANDSCAPE FEATURES The building drives lead to garages in each building landscaping beds with young trees in the concrete section of the c	masonry veneer  RATION Vinyl frame, double-hu  ENT Porches at each unit entry of the control of	PLAN Compound  ROOF MATERIAL Asphalt shingle  WINDOWS Historic Replacement  ng, 1/1; vinyl frame sliding casement; vinyl frame fixed single sash  with a flat roof with gable accent, square composite posts, no railings, and  multiple siding types  and south sides of the parcel facing a short paved cul-de-sac. Paved  d the backyards and line the east side of the parcel. Stone-lined  g trees line the cul-de-sac. Grassy lawn covers the remainder of the parcel.
CATEGORY Building Site ARCHITECTURAL STYLE(S) New NO. OF STORIES 2.5 ROOF TYPE Hipped WALL CLADDING Fiber cement, I WINDOW MATERIAL/CONFIGU FRONT PORCH TYPE/PLACEME concrete deck CHARACTER-DEFINING FEATU LANDSCAPE FEATURES The building drives lead to garages in each building landscaping beds with young trees in the concrete section of the c	masonry veneer  RATION Vinyl frame, double-hu  ENT Porches at each unit entry of the containing are arranged at the north ing. Wood privacy fences surrour line the drive near OFR, and your uildings, each containing two unit	PLAN Compound  ROOF MATERIAL Asphalt shingle  WINDOWS Historic Replacement  ng, 1/1; vinyl frame sliding casement; vinyl frame fixed single sash  with a flat roof with gable accent, square composite posts, no railings, and  multiple siding types  and south sides of the parcel facing a short paved cul-de-sac. Paved  d the backyards and line the east side of the parcel. Stone-lined  g trees line the cul-de-sac. Grassy lawn covers the remainder of the parcel.

### OLD FITZHUGH ROAD HISTORIC DISTRICT | RESOURCE #18A-D

ARCHITECTURAL HISTORY	
CONSTRUCTION DATE 2011	DISTRICT PERIOD OF SIGNIFICANCE 1881-1970
MOVED ⊠No ☐Yes, Date	
HISTORIC CONTEXT Not historic-age.	
DDIODITY ACCECCMENT	

PRIORITY ASSESSMENT
PRIORITY High Medium Low
INTEGRITY □Location □Setting □Design □Materials □Workmanship □Feeling □Association ☑Not historic-age
ALTERATIONS Not historic-age; no alterations noted.
NOTES
ENDANGERED No Yes

# **LOCATION MAP**



#### **IDENTIFICATION — ADDITIONAL INFORMATION**

PARCEL# R136041, R136042, R136043, R136044, R136045, R136046, R136047, R136048

**LEGAL DESCRIPTION** OLD FITZHUGH TOWNHOMES, UNIT 1, 12.5% COMMON AREA INTEREST, PHILIP A SMITH SURVEY; OLD FITZHUGH TOWNHOMES, UNIT 2, 12.5% COMMON AREA INTEREST, PHILIP A SMITH SURVEY; OLD FITZHUGH TOWNHOMES, UNIT 3, 12.5% COMMON AREA INTEREST, PHILIP A SMITH SURVEY; OLD FITZHUGH TOWNHOMES, UNIT 4, 12.5% COMMON AREA INTEREST, PHILIP A SMITH SURVEY; OLD FITZHUGH TOWNHOMES, UNIT 5, 12.5% COMMON AREA INTEREST, PHILIP A SMITH SURVEY; OLD FITZHUGH TOWNHOMES, UNIT 7, 12.5% COMMON AREA INTEREST, PHILIP A SMITH SURVEY; OLD FITZHUGH TOWNHOMES, UNIT 8, 12.5% COMMON AREA INTEREST, PHILIP A SMITH SURVEY;

**OWNERS** Unit 1: Cox, Cameron & Kathryn, 205 Glen Ellen Ct, Driftwood, TX 78619

Unit 2: Oswald, Erich, 397 Julieanne Cv, Dripping Springs, TX 78620

Unit 3: Berg, Stacy Cameron, 430 Old Fitzhugh Rd, Dripping Springs, TX 78620

Unit 4: Blue Diamond Holdings Series LLC Series D, 6 Villa Jardin, San Antonio, TX 78230

Unit 5: Parsley, Julie C, 430 Old Fitzhugh Rd #5, Dripping Springs, TX 78620

Unit 6: Bibeau, Andrea & Gregory, 447 Whispering Wind Way, Austin, TX 78737

Unit 7: Fischer Michelle J & Frederick R, PO Box 312, Kendalia, TX 78027

Unit 8: Bibeau, Andrea & Gregory, 447 Whispering Wind Way, Austin, TX 78737



View NE | South (primary) and west elevations



View SE | North (primary) and west elevations

NT		$\sim \Lambda$	
 - 171	-	$\Delta$	
		-/-	

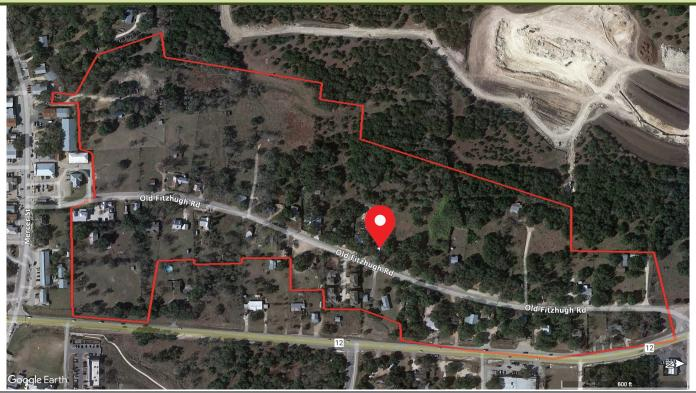
<b>ADDRESS</b> 501 Old Fitzhugh Road				
CITY/TOWN Dripping Springs				
COUNTY Hays STATE TX		STATE TX		
HISTORIC NAME Tom W. Ragland	House			
<b>CURRENT NAME</b> Sidecar Tasting	Room		Signar LASTITIC ROOM	
<b>LAT</b> 30.197390	LONG -98.088	3618		
PARCEL# R17914				
<b>LEGAL DESCRIPTION</b> ABS 415 P	HILIP A SMITH S	URVEY 0.4866 A	c	
GEO#90401219				
OWNER NAME Sidecar Tasting Ro	oom			
OWNER ADDRESS 3850 Bell Spr	ings Rd			
Dripping Sprir	ngs, TX			
HISTORIC USE Domestic / Single	Dwelling		'	
CURRENT USE Commerce / Resta	nurant			
ARCHITECTURAL INFORM	IATION			
CATEGORY ⊠Building ☐Site ☐	Structure Dob	ject	ACREAGE 0.4866	
ARCHITECTURAL STYLE(S) Veri	nacular Craftsma	n		
NO. OF STORIES 1			PLAN Rectangular	
ROOF TYPE Front gable ROOF MATERIAL Corrugated metal		ROOF MATERIAL Corrugated metal		
WALL CLADDING Vertical composite plank  WINDOWS ☐ Historic ☐ Replacement				
WINDOW MATERIAL/CONFIGURATION Vinyl frame, fixed single sash; vinyl frame, double-hung, 6/6				
FRONT PORCH TYPE/PLACEME	NT Extends acr	oss the east (prir	mary) elevation with a front gable roof and non-historic wood posts and	
railings				
CHARACTER-DEFINING FEATUR	RES Exposed ra	fter tails		
	=		e parcel. Historic masonry fenceposts remain in front of the building, and	
			corner of the building and now serves as a planter. A gravel lot sits	
			everal trees to the east and south of the building; grass covers the rest of t, accessible from OFR by a gravel drive on the neighboring parcel to the	
south.	its beriirid trie bu	liding to the wes	t, accessible from Or K by a graver drive on the heighboring parcer to the	
NOTES				
ANCILLARY STRUCTURES No	o ⊠Yes Shed at	northwest corne	er of the main building	

### OLD FITZHUGH ROAD HISTORIC DISTRICT | RESOURCE #19A

ARCHITECTURAL HISTORY			
CONSTRUCTION DATE c. 1939	DISTRICT PERIOD OF SIGNIFICANCE 1881-1970		
MOVED No Yes, Date			
HISTORIC CONTEXT Property was originally part of P.L. Turner landholdings, sold to T.W. Ragland in 1939. Ragland built a home that year,			
using reclaimed lumber from the former Dripping Springs Hotel. He or	wned the property until he sold it to M.T. and Abbie Lee Jones in 1963.		
Billie Lynn Taylor inherited the property in 1982, and later sold it to Lila	a Murray in 2002. Property was converted to commercial use c. 2015. Now		
the Sidecar Tasting Room. Roark suggests the building may have bee	n moved but this is not supported by historic aerial analysis.		

PRIORITY ASSESSMENT
PRIORITY High Medium Low
INTEGRITY
<b>ALTERATIONS</b> Non-historic roof; non-historic windows; non-historic siding; altered front porch gable; non-historic front porch posts/railings.
NOTES Gravel landscaping and parking lots, which cover a significant portion of the parcel, detract from the feeling/assocation of a rural
landscape.
ENDANGERED No Yes

## **LOCATION MAP**






View NW | East (primary) and south elevations




View W | East elevation

### OLD FITZHUGH ROAD HISTORIC DISTRICT | RESOURCE #19A



View W | Masonry posts




View W | Well

### OLD FITZHUGH ROAD HISTORIC DISTRICT | RESOURCE #19B

ANCILLARY STRUCTURE #19B					
CATEGORY Building Site Structure Object	CONSTRUCTION DATE c. 2021				
CURRENT USE Shed	HISTORIC USE n/a; not historic age				
NO. OF STORIES 1	EXTERIOR WALL CLADDING Vertical composite plank				
ROOF TYPE Gable	ROOF MATERIAL Corrugated metal				
NOTES					
PRIORITY ASSESSMENT					
PRIORITY ☐ High ☐ Medium ☐ Low					
INTEGRITY  Location  Setting  Design  Materials  Workmanship  Feeling  Association  Not historic-age					
ALTERATIONS Not historic-age; no alterations noted.					
NOTES					

## **PHOTOGRAPH**

**ENDANGERED** ⊠No ☐Yes



View NW | South elevation

ID		1TI	ы	CI	T		N
	4 – 1	411	П		411	U	IN

<b>ADDRESS</b> 511 Old Fitzhugh Road		
CITY/TOWN Dripping Springs		
COUNTY Hays STATE TX		
HISTORIC NAME J.D. and Willie Edna Ragland House		
CURRENT NAME Pink West Salor	1	
<b>LAT</b> 30.197152	LONG -98.088699	
PARCEL# R17915		
<b>LEGAL DESCRIPTION</b> ABS 415 P	S SMITH SURVEY 0.504 AC	-Dink (2)
GEO#90401220		
OWNER NAME Carter, Deborah		
OWNER ADDRESS 511 Old Fitzhu	gh Road	
Dripping Sprir	ngs, TX 78620	
HISTORIC USE Domestic / Single		
CURRENT USE Commerce / Spec	ialty Store	
ARCHITECTURAL INFORM		
		ACREAGE 0.504
ARCHITECTURAL STYLE(S) Nat	ional Folk - Massed Plan	
NO. OF STORIES 1		PLAN Rectangular
ROOF TYPE Side gable		ROOF MATERIAL Standing seam metal
WALL CLADDING Asbestos shing		WINDOWS ☐ Historic ☑ Replacement
WINDOW MATERIAL/CONFIGUR	RATION Vinyl frame, double-hu	ng, 1/1; Vinyl frame, sliding casement, 1/1
	<b>NT</b> Extends across the east (pr	imary) elevation with a shed roof. North and south portions enclosed with a
centered recessed entrance.		
CHARACTER-DEFINING FEATUR	<b>RES</b> Minimal detailing, low-pitch	ed, side gable roofline with shed roof porch
LANDSCADE FEATURES The box		
	•	ne parcel. A gravel drive extends along the north side of the parcel,
connecting OFR to a large gravel par	king lot to the west of the building	ng. Historic masonry fenceposts remain on the east side of the parcel and
connecting OFR to a large gravel par flank a masonry sidewalk that leads t	king lot to the west of the building	
connecting OFR to a large gravel par	king lot to the west of the building	ng. Historic masonry fenceposts remain on the east side of the parcel and
connecting OFR to a large gravel par flank a masonry sidewalk that leads t	king lot to the west of the building	ng. Historic masonry fenceposts remain on the east side of the parcel and
connecting OFR to a large gravel par flank a masonry sidewalk that leads t	king lot to the west of the building	ng. Historic masonry fenceposts remain on the east side of the parcel and
connecting OFR to a large gravel par flank a masonry sidewalk that leads t	rking lot to the west of the building to the primary entrance. Grass, tr	ng. Historic masonry fenceposts remain on the east side of the parcel and

#### OLD FITZHUGH ROAD HISTORIC DISTRICT | RESOURCE #20

### **ARCHITECTURAL HISTORY**

**CONSTRUCTION DATE** c. 1941

**DISTRICT PERIOD OF SIGNIFICANCE** 1881-1970

MOVED ⊠No ☐Yes, Date

**HISTORIC CONTEXT** Originally part of P.L. Turner landholdings, sold to T.W. Ragland in 1938. Ragland subdivided the property and sold this lot to J.D. and Willie Edna Ragland in 1940, they constructed the home soon after. Property passed to C.H. A. Wallace in 1946, to T.W. Ragland in 1950, James L. and Virgina Eastwood sold to Melvin J. and Mae Williamson in 1952, then to Austin Frances Glass 1967, Virginia Lee Thomas, to Rosemary Kay Baen 1974, Fred Garnett in 1993. Converted to commercial use c. 2010. Now the Pink West hair salon.

#### **LOCATION MAP**





View SW | East (primary) and north elevations



View SW | Masonry posts

north of the main building. Grass, trees, and shrubs cover the remainder of the parcel.

**ANCILLARY STRUCTURES** ☐ No ☐ Yes Garage to the north of the main building

10			A 4	
11 )	-r		CA	 101

NOTES

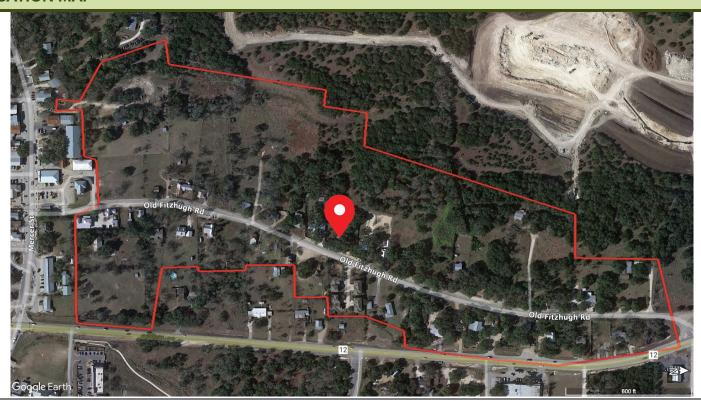
ADDRESS 519 Old Fitzhugh Road			
CITY/TOWN Dripping Springs			
COUNTY Hays	STATE TX		
HISTORIC NAME Jim and Nora	Howard House		
CURRENT NAME n/a			
<b>LAT</b> 30.196792	LONG -98.088869		
PARCEL# R17916			
<b>LEGAL DESCRIPTION</b> A0415 P	HILIP A SMITH SURVEY, ACRES 0	.84	
OWNER NAME Satterfield Reso	urces LLC		
OWNER ADDRESS 1491 Hazy H	fills Loop		
Dripping Sp	orings, TX 78620		
HISTORIC USE Domestic / Sing	le Dwelling		
CURRENT USE Domestic / Sing	le Dwelling		
ARCHITECTURAL INFOR	MATION		
CATEGORY ⊠Building ☐Site	Structure Object	ACREAGE 0.84	
ARCHITECTURAL STYLE(S) N	ational Folk - Gable-Front		
NO. OF STORIES 1.5		PLAN Rectangular	
ROOF TYPE Front gable		ROOF MATERIAL Asphalt shingle	
WALL CLADDING Wood clapbo	oard	WINDOWS Alistoric Replacement	
WINDOW MATERIAL/CONFIG	URATION Wood-sash, double-hi	ung, 1/1; some historic exterior wood-frame screens remain extant	
FRONT PORCH TYPE/PLACEN	<b>MENT</b> One-bay stoop with a front	gable roof, square wood posts, and wood deck	
		sposed rafter tails, brick masonry chimney on north elevation	
LANDSCAPE FEATURES The building sits near the east side of the parcel. A gravel drive extends from OFR to the garage, located to the			

### OLD FITZHUGH ROAD HISTORIC DISTRICT | RESOURCE #21A

ARCHITECTURAL HISTORY	
CONSTRUCTION DATE c. 1936	DISTRICT PERIOD OF SIGNIFICANCE 1881-1970
MOVED ⊠No □Yes, Date	
HISTORIC CONTEXT Property was originally part of P.L. Turner lan	dholdings, sold to J.H. Howard and Nora Bryant in 1936. The house was
likely built shortly after. Property was sold to Clarence Williamson and $% \left( 1\right) =\left( 1\right) +\left( 1\right) +\left$	William McNair, and then Betty and Charlie Haydon in 1959. The property
remained in the Haydon family until 2022.	
PRIORITY ASSESSMENT	
PRIORITY ☐ High ☐ Medium ☐ Low	
INTEGRITY	rkmanship 🛮 Feeling 🖾 Association 🔲 Not historic-age
ALTERATIONS Historic-age south addition	
NOTES	

# **LOCATION MAP**

**ENDANGERED** ⊠No ☐Yes





View NW | East (primary) and south elevations



View W | East (primary) elevation

### OLD FITZHUGH ROAD HISTORIC DISTRICT | RESOURCE #21B

ANCILLARY STRUCTURE #21B	
CATEGORY ⊠Building ☐Site ☐Structure ☐Object	CONSTRUCTION DATE c. 1936
CURRENT USE Garage/shed	HISTORIC USE Garage
NO. OF STORIES 1	EXTERIOR WALL CLADDING Corrugated metal
ROOF TYPE Front gable	ROOF MATERIAL Corrugated metal
<b>NOTES</b> Likely constructed at the same time as the main building.	

PRIORITY ASSESSMENT
PRIORITY High Medium Low
INTEGRITY   ☐ Location ☐ Setting ☐ Design ☐ Materials ☐ Workmanship ☐ Feeling ☐ Association ☐ Not historic-age
<b>ALTERATIONS</b> Non-original roof; non-original siding; non-original doors.
NOTES Despite replacement materials, the structure retains importance as one of the few early historic-age automobile-related ancillary
structures to remain extant in the district.
ENDANGERED No Yes

## **PHOTOGRAPH**



View W | East (primary) elevation

ID			C /	•		N
ıu		ГΙ		м	U	N

ADDRESS 515 Old Fitzhugh Road					
CITY/TOWN Dripping Springs					
COUNTY Hays STATE TX					
HISTORIC NAME Jesse E. Ragland House					
CURRENT NAME n/a					
<b>LAT</b> 30.196589	<b>LONG</b> -98.088948				
PARCEL# See additional information	n				
LEGAL DESCRIPTION See addition	onal information				
OWNER NAME See additional info	rmation				
OWNER ADDRESS See additional	information				
HISTORIC USE Domestic / Single I	Dwelling				
CURRENT USE Domestic / Single	Dwelling				
ARCHITECTURAL INFORM					
CATEGORY ⊠Building ☐Site ☐		ACREAGE 0.84			
ARCHITECTURAL STYLE(S) Veri	nacular Craftsman				
NO. OF STORIES 1		PLAN L-plan			
ROOF TYPE Cross gable		ROOF MATERIAL Standing seam metal			
WALL CLADDING Polygonal rubb	e limestone	WINDOWS ☐ Historic ☐ Replacement			
WINDOW MATERIAL/CONFIGURATION Vinyl frame, double-hung, 1/1					
FRONT PORCH TYPE/PLACEME	NT Center of east (primary) elev	ration with front gable roof and limestone piers			
CHARACTER-DEFINING FEATUR	RES Polygonal rubble limestone	cladding, exposed rafter tails, north elevation limestone chimney			
LANDSCAPE FEATURES The ma	in buliding sits near the southeas	t corner of parcel R17917. A large ancillary building and a paved parking			
lot straddles the northeast corner of parcel R17917 and the southeast corner of parcel R17916. A wood picket fence encircles the front yard in					
front of the main building. Gravel covers the area between the picket fence and OFR. Grassy lawn with trees and landscaping beds cover the					
remainder of parcel R17917.					
NOTES Resources 22A and 22C are located on parcel R17917. Resource 22B straddles parcels R17917 and R17916.					
ANCILLADV STRUCTURES INV					
ANCILLARY STRUCTURESNO	Yes Building to the north of	the main building, shed at the southwest corner of the parcel			

#### OLD FITZHUGH ROAD HISTORIC DISTRICT | RESOURCE #22A

ARCHITECTURAL HISTORY	
CONSTRUCTION DATE c. 1941	DISTRICT PERIOD OF SIGNIFICANCE 1881-1970
MOVED ⊠No ☐Yes, Date	

**HISTORIC CONTEXT** P.L. Turner sold this property to J. and Nora Howard in 1936. They subdivided the lot and sold this portion to Jesse E. Ragland in 1941. The Ragland's owned the property until 1970 when they sold to Eddie W. Needham. Needham sold to Sherri Lynne Johnson (later Bennett) in 1996.

PRIORITY ASSESSMENT		
PRIORITY High Medium Low		
INTEGRITY ☐ Location ☐ Setting ☐ Design ☐ Materials ☐ Workmanship ☐ Feeling ☐ Association ☐ Not historic-age		
ALTERATIONS Addition on south elevation; non-original roof; non-original windows.		
<b>NOTES</b> The south addition is significant in size, but it does not overly detract from the integrity of the building.		
ENDANGERED No Yes		

## **LOCATION MAP**





View W | East (primary) elevation



View NW | East (primary) and south elevations

## OLD FITZHUGH ROAD HISTORIC DISTRICT | RESOURCE #22A

## **IDENTIFICATION — ADDITIONAL INFORMATION**

PARCEL# R17917, R17916

LEGAL DESCRIPTION A0415 PHILIP A SMITH SURVEY, ACRES 0.5; A0415 PHILIP A SMITH SURVEY, ACRES 0.84

**OWNERS** R17917: Martin, Kerry & Lee Ann, 515 Old Fitzhugh Road, Dripping Springs, TX 78620


R17916: Satterfield Resources LLC, 1491 Hazy Hills Loop, Dripping Springs, TX 78620

#### OLD FITZHUGH ROAD HISTORIC DISTRICT | RESOURCE #22B

ANCILLARY STRUCTURE #22B	
CATEGORY ⊠Building ☐Site ☐Structure ☐Object	CONSTRUCTION DATE Unknown
CURRENT USE Commerce / Specialty Store	HISTORIC USE Unknown
NO. OF STORIES 1	EXTERIOR WALL CLADDING EIFS, vinyl shingles, limestone
	veneer
ROOF TYPE Front gable	ROOF MATERIAL Corrugated metal
NOTES Straddles parcels R17917 and R17916.	

PRIORITY ASSESSMENT
PRIORITY ☐ High ☐ Medium ☐ Low
INTEGRITY  □Location  □Setting  □Design  □Materials  □Workmanship  □Feeling  □Association  □Not historic-age
<b>ALTERATIONS</b> Limestone veneer and piers added c. 2016; vinyl gable shingles added c. 2019.
<b>NOTES</b> Waits states that Mrs. Sherri Lynne Bennett established an upholstery business "in a building next to her house" in 1993 but does not specify if the building was constructed at that time. Unable to confirm presense on historic aerials due to dense tree cover. Does not appear to
have been surveyed by Roark in 2014.
ENDANGERED No Yes

## **PHOTOGRAPH**




View W | East (primary) elevation

#### OLD FITZHUGH ROAD HISTORIC DISTRICT | RESOURCE #22C

ANCILLARY STRUCTURE #22C				
CONSTRUCTION DATE Unknown				
HISTORIC USE Unknown				
EXTERIOR WALL CLADDING Wood				
ROOF MATERIAL Corrugated metal				
NOTES				
PRIORITY ASSESSMENT				
PRIORITY High Medium Low				
INTEGRITY ☐Location ☐Setting ☐Design ☐Materials ☐Workmanship ☐Feeling ☐Association ☒Not historic-age				
ALTERATIONS Not historic-age; no alterations noted.				
NOTES				

## **PHOTOGRAPH**

**ENDANGERED** ⊠No ☐Yes



View W | East (primary) elevation

elevation of the house. Grass, trees, and shrubs cover the remainder of the parcel.

				_		N 11
•	1	NII	ΊF	$\Lambda$ I	IC)	
		171		=\		$\mathbf{I}$

NOTES

ADDRESS 400 Old Fitzhugh Road

<b>CITY/TOWN</b> Dripping Springs				
COUNTY Hays STATE TX				
HISTORIC NAME John T. Spaw	/ House			
CURRENT NAME n/a				
<b>LAT</b> 30.196538	LONG -98.088399			
PARCEL# R17925				
LEGAL DESCRIPTION ABS 04	15 9-2316-01-17 P A SMITH SUR\	VEY		
0.850 AC GEO#90401234				
OWNER NAME Austin, Bart & T	huanh, T Ho	The state of the s		
OWNED ADDRESS OF 47 Change	-1i Ci			
OWNER ADDRESS 8517 Steam				
Austin, TX	76745			
HISTORIC USE Domestic / Sing	 ale Dwelling			
CURRENT USE Domestic / Sing	·			
	,			
ARCHITECTURAL INFOR	RMATION			
<b>CATEGORY</b> ⊠Building ☐Site	Structure Object	ACREAGE 0.850		
ARCHITECTURAL STYLE(S)	National Folk - Pyramidal Family	·		
NO. OF STORIES 1		PLAN Compound		
ROOF TYPE Hipped		ROOF MATERIAL Asphalt shingle		
WALL CLADDING Coursed squ	uare rubble limestone	WINDOWS ☐ Historic ☐ Replacement		
WINDOW MATERIAL/CONFIG	<b>URATION</b> Vinyl frame, double	e-hung, 6/6		
FRONT PORCH TYPE/PLACE	MENT Extends across south ha	olf of the west (primary) elevation with a shed roof and wood posts		
CHARACTER-DEFINING FEAT	URES Pyramidal roof with little	e to no eave overhang, coursed square rubble limestone exterior walls		
	The state of the s	vice no care cromany, coancoa equal e nassie innecente criterio. Tranc		
LANDSCAPE FEATURES The	huilding sits near the northwest	corner of the parcel. A gravel lot covers the southwest corner of the parcel. A		
	•	re metal fence with wood posts encloses a small area along the south		
1	5 5 5 5 5 7 7 7 7 7 7 7 7 7 7 7 7 7 7 7			

**ANCILLARY STRUCTURES** No Yes Shed to the east (rear) of the main building, shed to the south of the main building

#### OLD FITZHUGH ROAD HISTORIC DISTRICT | RESOURCE #23A

ARCHITECTURAL HISTORY				
CONSTRUCTION DATE c. 1913	DISTRICT PERIOD OF SIGNIFICANCE 1881-1970			
MOVED No Yes, Date				
HISTORIC CONTEXT Built by John T. Spaw, originally with wood siding, using lumber from the old Middlebrook school and church. Spaw				
added stones personally hauled from Creek Road at a later time. The building remained in the Spaw family, inherited by subsequent				
generations, until it was sold in 2002.				

PRIORITY ASSESSMENT
PRIORITY High Medium Low
INTEGRITY
<b>ALTERATIONS</b> Stone veneer added during period of significance; non-original vinyl windows; non-original porch roof.
NOTES Vinyl windows somewhat detract from integrity of materials.
ENDANGERED No Yes

# **LOCATION MAP**





View NE | West (primary) and south elevations



View E | West (primary) elevation

#### OLD FITZHUGH ROAD HISTORIC DISTRICT | RESOURCE #23B

ANCILLARY STRUCTURE #22B				
CATEGORY Building Site Structure Object	CONSTRUCTION DATE c. 1915			
CURRENT USE Shed	HISTORIC USE Agriculture / Smokehouse			
NO. OF STORIES 1	EXTERIOR WALL CLADDING Asphalt shingle			
ROOF TYPE Gable	ROOF MATERIAL Corrugated metal			
NOTES According to the 2014 Roark survey, this is the last remaining smokehouse located within the survey area. Roark did not assign the				
resource a survey number.				
BRIGRIEV ACCESSIVE IT				

PRIORITY ASSESSMENT
PRIORITY High Medium Low
INTEGRITY   ☐ Location ☐ Setting ☐ Design ☐ Materials ☐ Workmanship ☐ Feeling ☐ Association ☐ Not historic-age
<b>ALTERATIONS</b> It appears the resource may have some replacement siding, but it was difficult to view from the public ROW.
NOTES
ENDANGERED No Yes

## **PHOTOGRAPH**




View NE | South (primary) and west elevations

#### OLD FITZHUGH ROAD HISTORIC DISTRICT | RESOURCE #23C

ANCILLARY STRUCTURE #22C				
CATEGORY ☐ Building ☐ Site ☐ Structure ☐ Object	CONSTRUCTION DATE Unknown - possibly historic-age			
CURRENT USE Shed	HISTORIC USE Unknown			
NO. OF STORIES 1	EXTERIOR WALL CLADDING Corrugated metal			
ROOF TYPE Gable	ROOF MATERIAL Corrugated metal			
NOTES Unable to confirm presence on historic aerials due to dense tree cover. Does not appear to have been surveyed by Roark in 2014.				

PRIORITY ASSESSMENT
PRIORITY High Medium Low
INTEGRITY   ☐ Location ☐ Setting ☐ Design ☐ Materials ☐ Workmanship ☐ Feeling ☐ Association ☐ Not historic-age
ALTERATIONS No apparent alterations.
NOTES
ENDANGERED No Yes

## **PHOTOGRAPH**



View E | West and south elevations

ID	ENI	ш	ICA	NI.
ш			LA	IV

ADDRESS 505 Old Fitzhugh Road		
CITY/TOWN Dripping Springs		
COUNTY Hays STATE		
HISTORIC NAME Jesse and Nora Howard House		
CURRENT NAME n/a		
<b>LAT</b> 30.196257	<b>LONG</b> -98.089039	
PARCEL# R17898		
<b>LEGAL DESCRIPTION</b> ABS 415 P GEO#90401208	HILIP A SMITH SURVEY 1.00 AC	
OWNER NAME Hungry Wolf LLC		
OWNER ADDRESS 207 Seneca D	)r	Control of the Contro
Austin, TX 78737		
HISTORIC USE Domestic / Single	Dwelling	
CURRENT USE Domestic / Single	Dwelling	
ARCHITECTURAL INFORM	IATION	
CATEGORY Building Site		ACREAGE 1.00
ARCHITECTURAL STYLE(S) Ver		
ARCHITECTURAL STYLE(S) Ver NO. OF STORIES 1.5		PLAN Rectangular
ARCHITECTURAL STYLE(S) Ver NO. OF STORIES 1.5 ROOF TYPE Side gable	nacular Bungalow	PLAN Rectangular  ROOF MATERIAL Standing-seam metal
ARCHITECTURAL STYLE(S) Ver NO. OF STORIES 1.5 ROOF TYPE Side gable WALL CLADDING Stucco, fiber ce	nacular Bungalow	PLAN Rectangular  ROOF MATERIAL Standing-seam metal  WINDOWS Historic Replacement
ARCHITECTURAL STYLE(S) Ver NO. OF STORIES 1.5 ROOF TYPE Side gable	nacular Bungalow	PLAN Rectangular  ROOF MATERIAL Standing-seam metal  WINDOWS Historic Replacement
ARCHITECTURAL STYLE(S) Verino. OF STORIES 1.5  ROOF TYPE Side gable  WALL CLADDING Stucco, fiber ce WINDOW MATERIAL/CONFIGURE	nacular Bungalow  ement lap  RATION Vinyl frame, double-hu	PLAN Rectangular  ROOF MATERIAL Standing-seam metal  WINDOWS Historic Replacement  ng, 6/6; Vinyl frame, fixed sash
ARCHITECTURAL STYLE(S) Verino. OF STORIES 1.5  ROOF TYPE Side gable  WALL CLADDING Stucco, fiber ce WINDOW MATERIAL/CONFIGURE	nacular Bungalow  ement lap  RATION Vinyl frame, double-hu	PLAN Rectangular  ROOF MATERIAL Standing-seam metal  WINDOWS Historic Replacement
ARCHITECTURAL STYLE(S) Verino. OF STORIES 1.5  ROOF TYPE Side gable  WALL CLADDING Stucco, fiber ce WINDOW MATERIAL/CONFIGURE  FRONT PORCH TYPE/PLACEME a concrete deck	ement lap  RATION Vinyl frame, double-hu  ENT Extends across east (prima	PLAN Rectangular  ROOF MATERIAL Standing-seam metal  WINDOWS ☐ Historic ☑ Replacement  ng, 6/6; Vinyl frame, fixed sash  y) elevation with a shed roof, arched fascia between stucco-clad piers, and
ARCHITECTURAL STYLE(S) Verino. OF STORIES 1.5  ROOF TYPE Side gable  WALL CLADDING Stucco, fiber ce WINDOW MATERIAL/CONFIGURE  FRONT PORCH TYPE/PLACEME a concrete deck	ement lap  RATION Vinyl frame, double-hu  ENT Extends across east (prima	PLAN Rectangular  ROOF MATERIAL Standing-seam metal  WINDOWS Historic Replacement  ng, 6/6; Vinyl frame, fixed sash
ARCHITECTURAL STYLE(S) Verino. OF STORIES 1.5  ROOF TYPE Side gable  WALL CLADDING Stucco, fiber ce WINDOW MATERIAL/CONFIGURE  FRONT PORCH TYPE/PLACEME a concrete deck	ement lap  RATION Vinyl frame, double-hu  ENT Extends across east (prima	PLAN Rectangular  ROOF MATERIAL Standing-seam metal  WINDOWS ☐ Historic ☑ Replacement  ng, 6/6; Vinyl frame, fixed sash  y) elevation with a shed roof, arched fascia between stucco-clad piers, and
ARCHITECTURAL STYLE(S) Verino. OF STORIES 1.5  ROOF TYPE Side gable  WALL CLADDING Stucco, fiber cer WINDOW MATERIAL/CONFIGURE  FRONT PORCH TYPE/PLACEME a concrete deck  CHARACTER-DEFINING FEATUR	ement lap  RATION Vinyl frame, double-hu  ENT Extends across east (prima	PLAN Rectangular  ROOF MATERIAL Standing-seam metal  WINDOWS ☐ Historic ☑ Replacement  ng, 6/6; Vinyl frame, fixed sash  y) elevation with a shed roof, arched fascia between stucco-clad piers, and
ARCHITECTURAL STYLE(S) Verino. OF STORIES 1.5  ROOF TYPE Side gable  WALL CLADDING Stucco, fiber companies with the state of the state	ement lap  RATION Vinyl frame, double-hu  ENT Extends across east (prima  RES Arched fascia between poi	PLAN Rectangular  ROOF MATERIAL Standing-seam metal  WINDOWS Historic Replacement  ng, 6/6; Vinyl frame, fixed sash  y) elevation with a shed roof, arched fascia between stucco-clad piers, and ch piers, south elevation polygonal coursed limestone chimney
ARCHITECTURAL STYLE(S) Verino. OF STORIES 1.5  ROOF TYPE Side gable  WALL CLADDING Stucco, fiber companies with the state of the state	ement lap  RATION Vinyl frame, double-hu  ENT Extends across east (prima  RES Arched fascia between poi	PLAN Rectangular  ROOF MATERIAL Standing-seam metal  WINDOWS Historic Replacement  ng, 6/6; Vinyl frame, fixed sash  y) elevation with a shed roof, arched fascia between stucco-clad piers, and ch piers, south elevation polygonal coursed limestone chimney  the parcel. A masonry sidewalk leads from OFR to the primary entrance.
ARCHITECTURAL STYLE(S) Verino. OF STORIES 1.5  ROOF TYPE Side gable  WALL CLADDING Stucco, fiber certain with the state of	ement lap  RATION Vinyl frame, double-hu  ENT Extends across east (prima  RES Arched fascia between poi	PLAN Rectangular  ROOF MATERIAL Standing-seam metal  WINDOWS Historic Replacement  ng, 6/6; Vinyl frame, fixed sash  y) elevation with a shed roof, arched fascia between stucco-clad piers, and ch piers, south elevation polygonal coursed limestone chimney  the parcel. A masonry sidewalk leads from OFR to the primary entrance.
ARCHITECTURAL STYLE(S) Verino. OF STORIES 1.5  ROOF TYPE Side gable  WALL CLADDING Stucco, fiber cer WINDOW MATERIAL/CONFIGURE  a concrete deck  CHARACTER-DEFINING FEATURE  LANDSCAPE FEATURES The burnown with the parents of the par	ement lap  RATION Vinyl frame, double-hu  ENT Extends across east (prima  RES Arched fascia between poi	PLAN Rectangular  ROOF MATERIAL Standing-seam metal  WINDOWS Historic Replacement  ng, 6/6; Vinyl frame, fixed sash  y) elevation with a shed roof, arched fascia between stucco-clad piers, and ch piers, south elevation polygonal coursed limestone chimney  the parcel. A masonry sidewalk leads from OFR to the primary entrance.
ARCHITECTURAL STYLE(S) Verino. OF STORIES 1.5  ROOF TYPE Side gable  WALL CLADDING Stucco, fiber cer WINDOW MATERIAL/CONFIGURE  a concrete deck  CHARACTER-DEFINING FEATURE  LANDSCAPE FEATURES The burnown with the parents of the par	ement lap  RATION Vinyl frame, double-hu  ENT Extends across east (prima  RES Arched fascia between poi	PLAN Rectangular  ROOF MATERIAL Standing-seam metal  WINDOWS Historic Replacement  ng, 6/6; Vinyl frame, fixed sash  y) elevation with a shed roof, arched fascia between stucco-clad piers, and ch piers, south elevation polygonal coursed limestone chimney  the parcel. A masonry sidewalk leads from OFR to the primary entrance.
ARCHITECTURAL STYLE(S) Verino. OF STORIES 1.5  ROOF TYPE Side gable  WALL CLADDING Stucco, fiber cer WINDOW MATERIAL/CONFIGURE  a concrete deck  CHARACTER-DEFINING FEATURE  LANDSCAPE FEATURES The burnown with the parents of the par	ement lap  RATION Vinyl frame, double-hu  ENT Extends across east (prima  RES Arched fascia between poi	PLAN Rectangular  ROOF MATERIAL Standing-seam metal  WINDOWS Historic Replacement  ng, 6/6; Vinyl frame, fixed sash  y) elevation with a shed roof, arched fascia between stucco-clad piers, and ch piers, south elevation polygonal coursed limestone chimney  the parcel. A masonry sidewalk leads from OFR to the primary entrance.

#### OLD FITZHUGH ROAD HISTORIC DISTRICT | RESOURCE #24

ARCHITECTURAL HISTORY			
CONSTRUCTION DATE c. 1936	DISTRICT PERIOD OF SIGNIFICANCE 1881-1970		
MOVED No Yes, Date			
HISTORIC CONTEXT The property was sold by Turner to J.H. and	Nora Byrant Howard in 1936, and they likely constructed the current		
dwelling. Nora Bryant sold the property to W.E. and Clarence McNair in 1949, and it later passed to Charlie "Buck" Haydon in 1959.			
NOTES			

PRIORITY ASSESSMENT
PRIORITY High Medium Low
INTEGRITY
<b>ALTERATIONS</b> Non-historic clerestory addition; 2013 covered porch on west (rear) elevation; non-original roof; non-original windows and
doors.
NOTES The clerestory addition detracts from integrity of design, feeling, and association.
ENDANGERED No Yes

# **LOCATION MAP**





View SW | East (primary) and north elevations



View NW | East (primary) and south elevations

IDFNTIF	<b>ICATION</b>
---------	----------------

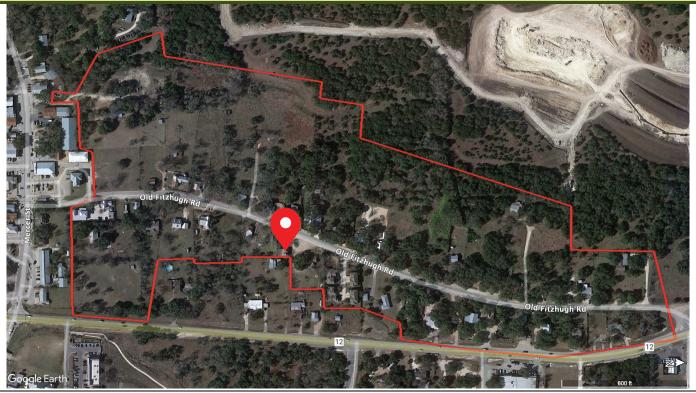
<b>ADDRESS</b> 330 Old Fitzhugh Road				
<b>CITY/TOWN</b> Dripping Springs				
COUNTY Hays	STATE TX			
HISTORIC NAME n/a				
CURRENT NAME n/a				
<b>LAT</b> 30.19610	<b>LONG</b> -98.08848			
PARCEL# R17924				
<b>LEGAL DESCRIPTION</b> ABS 415 P	A SMITH SURVEY 0.168 AC			
GEO#90401233				
OWNER NAME General Telephone	e Co of the Southwest			
OWNER ADDRESS PO Box 15220	06			
Irving, TX 750	15			
HISTORIC USE n/a; not historic ag	e			
CURRENT USE Industry / Commun	nications Facility			
ARCHITECTURAL INFORM	IATION			
CATEGORY ⊠Building ☐Site ☐	Structure Object	ACREAGE 0.168		
ARCHITECTURAL STYLE(S) No	Style			
NO. OF STORIES 1		PLAN Rectangular		
ROOF TYPE Flat		ROOF MATERIAL BUR		
WALL CLADDING Brick		WINDOWS None		
WINDOW MATERIAL/CONFIGUR	RATION n/a			
FRONT PORCH TYPE/PLACEME	NT n/a			
CHARACTER-DEFINING FEATUR	RES Windowless brick masonry	communications building with a flat roof		
	,	3 3		
LANDSCAPE FEATURES. The buil	ilding sits near the rear (east) of th	ne parcel. A wood privacy fenced area containing equipment extends from		
the west elevation. Paved parking with landscape islands cover the remainder of the parcel.				
and treet electrical area partially to				
NOTES				
NOTES				
<b>ANCILLARY STRUCTURES</b> ⊠No	o 🗌 Yes			

#### OLD FITZHUGH ROAD HISTORIC DISTRICT | RESOURCE #25

ARCHITECTURAL HISTORY	
CONSTRUCTION DATE c. 1985	DISTRICT PERIOD OF SIGNIFICANCE 1881-1970
MOVED ⊠No ☐Yes, Date	
HISTORIC CONTEXT n/a	

PRIORITY ASSESSMENT
PRIORITY High Medium Low
INTEGRITY □Location □Setting □Design □Materials □Workmanship □Feeling □Association ☑Not historic-age
ALTERATIONS Not historic-age, no alterations noted.
NOTES
ENDANGERED No Yes

# **LOCATION MAP**





View SE | North and west elevations



View E | West elevation

10	ш	A-	FIO	NII.
		ICA		

ADDRESS Old Fitzhugh Road (no s	street number listed)	
CITY/TOWN Dripping Springs		
COUNTY Hays STATE TX		
HISTORIC NAME n/a		
CURRENT NAME n/a		
<b>LAT</b> 30.195953	<b>LONG</b> -98.089164	
PARCEL# R17900		
<b>LEGAL DESCRIPTION</b> A0415 PH	LIP A SMITH SURVEY, ACRES 4	1.38
OWNER NAME Hungry Wolf LLC		
OWNER ADDRESS 207 Seneca D	)r	
Austin, TX 78	737	
HISTORIC USE Domestic / Second	dary Structure	
CURRENT USE Domestic / Secon	dary Structure	
ARCHITECTURAL INFORM	IATION	
CATEGORY Building Site		ACREAGE 4.38
ARCHITECTURAL STYLE(S) No		ACREAGE 4.36
NO. OF STORIES 1	Style	PLAN Rectangular
ROOF TYPE Front gable		ROOF MATERIAL Corrugated metal
WALL CLADDING Vertical wood p	alank	WINDOWS None
WINDOW MATERIAL/CONFIGU		WINDOWS None
FRONT PORCH TYPE/PLACEME	ENT n/a	
CHARACTER-DEFINING FEATU	RES n/a	
LANDSCAPE FEATURES The str	ucture sits near the northeast c	orner of the parcel. A curved paved drive provides access to the garage
from OFR. Grass and trees cover the	remainder of the parcel.	
NOTES		
ANCILLARY STRUCTURES ⊠N	o 🗌 Yes	

#### OLD FITZHUGH ROAD HISTORIC DISTRICT | RESOURCE #26

ARCHITECTURAL HISTORY					
CONSTRUCTION DATE c. 1980	DISTRICT PERIOD OF SIGNIFICANCE 1881-1970				
MOVED ⊠No ☐Yes, Date					
HISTORIC CONTEXT Property originally part of W.A. and Ila Mae Horner landholdings purchased in 1930. The Horners sold the property to Johnny Gonzales in 1979, then Donny Ray George (1983), Wanda Greer and Rose Glass, and later Olivia Gonzales. Numerous structures on the property have since been demolished.					

PRIORITY ASSESSMENT
PRIORITY High Medium Low
INTEGRITY Location Setting Design Materials Workmanship Feeling Association Not historic-age
<b>ALTERATIONS</b> Main residence (a mobile home) and numerous outbuildings on the property demolished ca. 2018.
NOTES
ENDANGERED No Yes

# **LOCATION MAP**





View SW | North and east elevations

IDENTIFICATION

#### OLD FITZHUGH ROAD HISTORIC DISTRICT | RESOURCE #27A

#### **ARCHITECTURAL HISTORY**

**CONSTRUCTION DATE 1923** 

**DISTRICT PERIOD OF SIGNIFICANCE** 1881-1970

**MOVED** ⊠No ☐Yes, Date

**HISTORIC CONTEXT** Around 1923, Samp McLendon built the small house north of his 1912 house (Resource 21A) and moved the telephone switchboard there. Ila Mae Horner and her husband Wallace moved into the house and Ila Mae took over as switchboard operator, a position she held for 37 years (until 1960). In 1962 James O. Roberts purchased the building and added the rock veneer at that time. The property later passed to Mary Alice Roberts (1998), Alsia Ferrer (2015), and was rehabilitated as the Dog 'N' Bone business ca. 2019.

## PRIORITY ASSESSMENT

PRIORITY	⊠High	Medium	∐Low
----------	-------	--------	------

ALTERATIONS C. 1962, exterior stone veneer installed; c. 2019, rehabilitated and converted to commercial use.

**NOTES** The gravel drives and parking lot, which cover a significant portion of the parcel, somewhat detract from the integrity of setting and the feeling/association of a rural landscape. Potentially eligible for listing on the NRHP due to its association with the early twentieth century development of telecommunications in Dripping Springs.

**ENDANGERED** ⊠No ☐Yes

#### **LOCATION MAP**





View E | West (primary) elevation



View SE | West (primary) and north elevations

#### OLD FITZHUGH ROAD HISTORIC DISTRICT | RESOURCE #27B

ANCILLARY STRUCTURE #27B					
CATEGORY ☐ Building ☐ Site ☐ Structure ☐ Object	CONSTRUCTION DATE c. 2019				
CURRENT USE Recreation	HISTORIC USE n/a, not historic age				
NO. OF STORIES 1	EXTERIOR WALL CLADDING Corrugated metal				
ROOF TYPE Shed	ROOF MATERIAL Corrugated metal				
NOTES					
PRIORITY ASSESSMENT					
PRIORITY ☐ High ☐ Medium ☐ Low					
INTEGRITY Location Setting Design Materials Work	manship Feeling Association Not historic-age				
ALTERATIONS Not historic-age; no alterations noted.					
NOTES					

## **PHOTOGRAPH**

**ENDANGERED** ⊠No ☐Yes



View NE | West and south elevations

#### OLD FITZHUGH ROAD HISTORIC DISTRICT | RESOURCE #27C

ANCILLARY STRUCTURE #27C	
CATEGORY ☐ Building ☐ Site ☐ Structure ☐ Object	CONSTRUCTION DATE c. 2019
CURRENT USE Commerce / Restaurant (food truck)	HISTORIC USE n/a; not historic-age
NO. OF STORIES 1	EXTERIOR WALL CLADDING Aluminum
ROOF TYPE Flat	ROOF MATERIAL Aluminum
NOTES	
DDIODITY ACCECCATAIT	

PRIORITY ASSESSMENT
PRIORITY High Medium Low
INTEGRITY Location Setting Design Materials Workmanship Feeling Association Not historic-age
ALTERATIONS Not historic-age; no alterations noted.
NOTES
ENDANGERED No Yes

## **PHOTOGRAPH**



View E | West elevation

ID			C /	•		N
ıu		ГΙ		м	U	N

IDENTIFICATION		
ADDRESS 301 Old Fitzhugh Road		
CITY/TOWN Dripping Springs		
COUNTY Hays STATE TX		
HISTORIC NAME Minnie Horner House  CURRENT NAME n/a		
CORRECT TAME 1//d		
<b>LAT</b> 30.195608	<b>LONG</b> -98.089345	
PARCEL# R17918		
<b>LEGAL DESCRIPTION</b> ABS 415 P	A SMITH SURVEY 0.50 AC	
GEO#90401224		
OWNER NAME Three Zero One C	old Fitzhugh LLC	Control of the Contro
OWNER ADDRESS 421 Sportsple.		CONTRACTOR
Dripping Sprir	ngs, TX 78620	
HISTORIC USE Domestic / Single	Dwelling	
<b>CURRENT USE</b> Domestic / Single	Dwelling	
ARCHITECTURAL INFORM	IATION	
CATEGORY ⊠Building ☐Site ☐	Structure Object	ACREAGE 0.50
ARCHITECTURAL STYLE(S) Min	imal Traditional	
NO. OF STORIES 1		PLAN Rectangular
ROOF TYPE Front gable, shed		ROOF MATERIAL Corrugated metal
WALL CLADDING Aluminum lap		WINDOWS Mistoric Replacement
WINDOW MATERIAL/CONFIGUR	RATION Aluminum-frame, doub	e-hung, horizontal 2/2
FRONT PORCH TYPE/PLACEME	NT Recessed into southeast co	ner with square wood posts and a concrete deck with limestone apron
CHARACTER-DEFINING FEATUR	RES Exposed rafter tails, alumini	ım-frame windows, limestone porch apron
LANDSCAPE FEATURES The bu	ilding sits near the northeast corr	er of the parcel. Grassy lawn and trees cover the remainder of the parcel.
NOTES		
ANCILLARY STRUCTURES N		

#### OLD FITZHUGH ROAD HISTORIC DISTRICT | RESOURCE #28

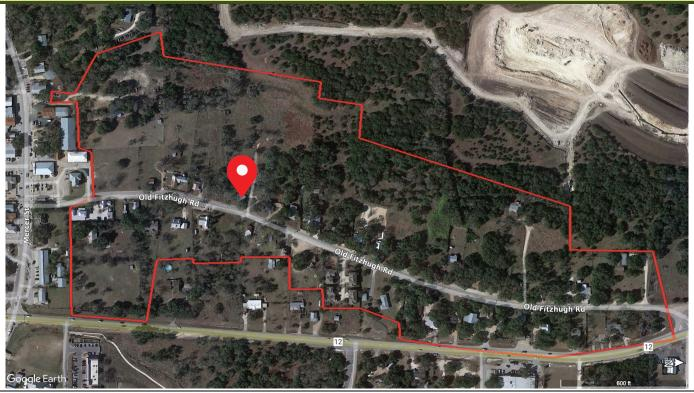
# ARCHITECTURAL HISTORY CONSTRUCTION DATE 1950 DISTRICT PERIOD OF SIGNIFICANCE 1881-1970

MOVED ⊠No ☐Yes, Date

**HISTORIC CONTEXT** P.L. Turner sold to W.A. and Ila Mae Horner in 1930. A house was constructed on the property in 1950, later home to their daughter Minnie. Minnie Horner provided ice to the community from the 1920s through 1950s and kept an icehouse in a small insulated wood building downtown. Mrs. Horner also sold milk, cream, and butter, and often would sell her goods from her Model T coupe. The Horners sold the property to Virgil and Bonnie Prescott, and it remained in their family until 2018 when it was sold to Barbara Jannard.

PRIORITY ASSESSMENT
PRIORITY High Medium Low
INTEGRITY
<b>ALTERATIONS</b> Possibly historic-age addition on north elevation; non-original aluminum lap siding.
NOTES
ENDANGERED No Yes

#### **LOCATION MAP**





View W | East (primary) elevation



View SW | East (primary) and north elevations

 _			 	-	
 7=	<b>R</b> I-	ΓIF	ΛТ		
 ,_	1		$\Delta$		

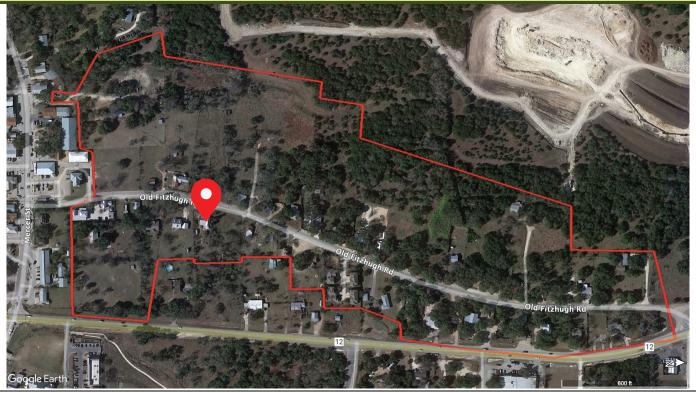
ADDRESS 250 Old Fitzhugh Road					
CITY/TOWN Dripping Springs					
COUNTY Hays STATE TX					
HISTORIC NAME W.S. McClendon	1 House and Telephone Exchange				
CURRENT NAME n/a					
<b>LAT</b> 30.195130	<b>LONG</b> -98.088955				
PARCEL# R121424					
LEGAL DESCRIPTION CANNON	ESTATES WEST, Lot 7B, ACRES				
0.888					
OWNER NAME Haydon, Charles V	№ & Sherry E				
OWNER ADDRESS 601 Gatlin Cre	ek Rd				
Dripping Spri	ngs, TX 78620				
HISTORIC USE Domestic / Single	Dwelling				
CURRENT USE Domestic / Single	Dwelling				
-	-				
ARCHITECTURAL INFORM					
CATEGORY ⊠Building ☐Site ☐		ACREAGE 0.888			
ARCHITECTURAL STYLE(S) Fol	k Victorian				
NO. OF STORIES 1		<b>PLAN</b> T-plan			
ROOF TYPE Cross gable R		ROOF MATERIAL Standing seam metal			
WALL CLADDING Wood clapboard WINDOWS ☐ Historic ☐ Replacement					
WINDOW MATERIAL/CONFIGURATION Wood-sash, double-hung, 2/2					
FRONT PORCH TYPE/PLACEME	<b>NT</b> Extends across south 2/3 of	west (primary) elevation with a hipped roof, turned wood columns, wood			
railings, and a wood deck.					
CHARACTER-DEFINING FEATURES Brick chimney on the south elevation, turned wood porch columns, partial-width inset front porch,					
angled exterior at projecting front gable purpose-built to house the telephone switchboard.					
LANDSCAPE FEATURES The building sits near the southwest corner of the parcel. A wood picket fence surrounds the house on the west,					
north, and south elevations. A circular gravel drive wraps around a grassy landscaping bed between OFR and the picket fence. Grass, trees,					
and shrubs cover the remainder of the parcel.					
NOTES					
ANCILLARY STRUCTURES N	o Yes Shed near the northeast	corner of the main building, shed near the east side of the parcel			

#### OLD FITZHUGH ROAD HISTORIC DISTRICT | RESOURCE #31A

ARCHITECTURAL HISTORY				
CONSTRUCTION DATE c. 1900	DISTRICT PERIOD OF SIGNIFICANCE 1881-1970			
MOVED No Yes, Date				
HISTORIC CONTEXT W. S. "Samp" McLendon home built 1912 with a unique angled room in projecting front gable to house telephone				
switchboard. The only L-plan dwelling remaining in the city (per HHM). Restored in 1995 by Charlie Haydon.				


PRIORITY ASSESSMENT
PRIORITY High Medium Low
INTEGRITY
<b>ALTERATIONS</b> C. 2003, east elevation addition; non-historic windows; non-historic front door.
NOTES Potentially individually eligible for the NRHP due to its association with early twentieth century development of telecommunications in
Dripping Springs.
ENDANGERED No Yes

# **LOCATION MAP**





View E | West (primary) elevation



View NE | West (primary) and south elevations

#### OLD FITZHUGH ROAD HISTORIC DISTRICT | RESOURCE #31B

ANCILLARY STRUCTURE #31B				
CATEGORY ⊠Building □Site □Structure □Object	CONSTRUCTION DATE Unknown, historic-age			
CURRENT USE Outbuilding	HISTORIC USE Outbuilding			
NO. OF STORIES 1	EXTERIOR WALL CLADDING Unknown, not visible from ROW			
ROOF TYPE Gable	ROOF MATERIAL Corrugated metal			
NOTES Along the east (rear) side of the parcel, surrounded by trees, grass, and shrubs; limited visibility from OFR.				

PRIORITY ASSESSMENT
PRIORITY High Medium Low
INTEGRITY   ☐ Location ☐ Setting ☐ Design ☐ Materials ☐ Workmanship ☐ Feeling ☐ Association ☐ Not historic-age
ALTERATIONS Unknown - not visible from public ROW.
NOTES Building appears on 1962 historic aerial photograph.
ENDANGERED No Yes

## **PHOTOGRAPH**




Google Earth 2017 Aerial | Roof

#### OLD FITZHUGH ROAD HISTORIC DISTRICT | RESOURCE #31C

ANCILLARY STRUCTURE #31C				
CATEGORY Building Site Structure Object	CONSTRUCTION DATE Unknown, historic-age			
CURRENT USE Outbuilding	HISTORIC USE Outbuilding			
NO. OF STORIES 1	EXTERIOR WALL CLADDING Unknown, not visible from ROW			
ROOF TYPE Hipped ROOF MATERIAL Asphalt shingle				
NOTES Located to the east of the main house; surrounded by trees, grass, and shrubs; limited visibility from OFR.				

PRIORITY ASSESSMENT
PRIORITY High Medium Low
INTEGRITY   ☐ Location ☐ Setting ☐ Design ☐ Materials ☐ Workmanship ☐ Feeling ☐ Association ☐ Not historic-age
ALTERATIONS Unknown - not visible from public ROW.
NOTES Building appears on 1962 historic aerial photograph
ENDANGERED No Yes

## **PHOTOGRAPH**



Google Earth 2017 Aerial | Roof

IDENTIFICATION	ID	EN	П	FI	CA	T	O	N
----------------	----	----	---	----	----	---	---	---

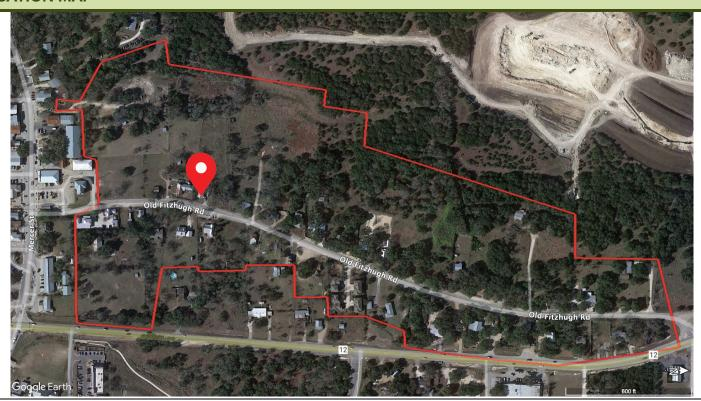
ADDRESS 251 Old Fitzhugh Road		\$F. v		
CITY/TOWN Dripping Springs		and the second s		
COUNTY Hays STATE TX				
HISTORIC NAME Walter and Gert CURRENT NAME n/a	rude Clayton House			
CORREIT HAME 11/4				
<b>LAT</b> 30.195015	<b>LONG</b> -98.089481			
PARCEL# R17920				
<b>LEGAL DESCRIPTION</b> A0415 PH	ILIP A SMITH SURVEY, ACRES 0.3	87		
OWNER NAME Casedy, Maureen	N	Company of the contract of the		
OWNER ADDRESS 910 County R	oad 126A			
Kingsland, TX	78639			
HISTORIC USE Domestic / Single	Dwolling			
CURRENT USE Domestic / Single				
CORREIT OSE Domestic / Single	Dweiling			
ARCHITECTURAL INFORM	MATION			
CATEGORY ⊠Building ☐Site ☐	Structure Object	ACREAGE 0.37		
ARCHITECTURAL STYLE(S) Mir	nimal Traditional			
NO. OF STORIES 1.5		PLAN Rectangular		
ROOF TYPE Front gable		ROOF MATERIAL Corrugated metal		
WALL CLADDING Wood clapboard		WINDOWS ⊠Historic ⊠Replacement		
WINDOW MATERIAL/CONFIGURATION Largely replacement: vinyl frame, double hung, 6/6. One extant historic window on the north				
elevation: wood frame, double hung	, Queen Anne style multi-lite/1.			
FRONT PORCH TYPE/PLACEMENT Centered 1-bay stoop with a front gable bracketed awning and a concrete deck with limestone apron.				
Deck extends beyond the awning footprint. Side 1-bay stoop on east end of north elevation with a front gable roof, square wood posts, and				
concrete deck.				
CHARACTER-DEFINING FEATURES Overhanging eaves with exposed rafter tails, minimal detailing				
I ANDSCAPE FEATURES The but		e parcel. A stone sidewalk leads from OFR to the primary entrance. A		
gravel drive leads from OFR to the carport located to the north of the building. A chainlink fence surrounds the yard behind the house. Trees,				
shrubs, and grass covers the remainder of the property.				
NOTES				
10123				
ANCILLARY STRUCTURES ☐ No ☐ Yes Carport to the north of the main building, shed to the west of the main building				

#### OLD FITZHUGH ROAD HISTORIC DISTRICT | RESOURCE #32A

ARCHITECTURAL HISTORY				
CONSTRUCTION DATE c. 1951	DISTRICT PERIOD OF SIGNIFICANCE 1881-1970			
MOVED No Yes, Date				
HISTORIC CONTEXT Originally part of the I.V. and Katie Davis trac	t, subdivided and sold to JW Butler in 1949. Walter and Gertrude Clayton			
purchased it in 1951 and built a home. Stayed in the Clayton family until sold to James and Martha Flaherty in 1980s, then Richard and Katherine				
Wright, Tim Wright, and Maureen Casedy (1994).				
PRIORITY ASSESSMENT				
PRIORITY ☐ High ☐ Medium ☐ Low				
INTEGRITY ☐ Location ☐ Setting ☐ Design ☐ Materials ☐ Workmanship ☐ Feeling ☐ Association ☐ Not historic-age				
<b>ALTERATIONS</b> Non-original windows; non-original front door; possible historic-age rear addition and side porch on north elevation.				
NOTES				
NOTES				

# **LOCATION MAP**

**ENDANGERED** ⊠No ☐Yes





View W | East (primary) elevation




View SW | East (primary) and north elevations

## OLD FITZHUGH ROAD HISTORIC DISTRICT | RESOURCE #32B

ANCILLARY STRUCTURE #32B				
CATEGORY ☐ Building ☐ Site ☐ Structure ☐ Object	CONSTRUCTION DATE c. 2000			
CURRENT USE Carport	HISTORIC USE n/a; not historic-age			
NO. OF STORIES 1	EXTERIOR WALL CLADDING Lap siding in gables			
ROOF TYPE Front gable	ROOF MATERIAL Corrugated metal			
NOTES				
PRIORITY ASSESSMENT				
PRIORITY ☐ High ☐ Medium ☐ Low				
INTEGRITY ☐Location ☐Setting ☐Design ☐Materials ☐Workmanship ☐Feeling ☐Association ☒Not historic-age				
ALTERATIONS Not historic-age; no alterations noted.				
NOTES				

## **PHOTOGRAPH**

**ENDANGERED** ⊠No ☐Yes



View SW | East and north elevations

## OLD FITZHUGH ROAD HISTORIC DISTRICT | RESOURCE #32C

ANCILLARY STRUCTURE #32C				
CATEGORY ⊠Building □Site □Structure □Object	CONSTRUCTION DATE c. 2000			
CURRENT USE Shed	HISTORIC USE n/a; not historic-age			
NO. OF STORIES 1	EXTERIOR WALL CLADDING Vertical wood plank			
ROOF TYPE Gable ROOF MATERIAL Corrugated metal				
NOTES				
PRIORITY ASSESSMENT				
PRIORITY ☐ High ☐ Medium ☐ Low				
INTEGRITY ☐Location ☐Setting ☐Design ☐Materials ☐Workmanship ☐Feeling ☐Association ☒Not historic-age				
ALTERATIONS Not historic-age; no alterations noted.				
NOTES				

## **PHOTOGRAPH**

**ENDANGERED** ⊠No ☐Yes



View SW | East and north elevations

## OLD FITZHUGH ROAD HISTORIC DISTRICT | RESOURCE #32D

ANCILLARY STRUCTURE #32D	
CATEGORY Building Site Structure Object	CONSTRUCTION DATE c. 2016
CURRENT USE Shed	HISTORIC USE n/a; not historic-age
NO. OF STORIES 1	EXTERIOR WALL CLADDING Unknown, not visible from ROW
ROOF TYPE Gable	ROOF MATERIAL Metal
NOTES	

PRIORITY ASSESSMENT
PRIORITY ☐ High ☐ Medium ☐ Low
INTEGRITY Location Setting Design Materials Workmanship Feeling Association Not historic-age
ALTERATIONS Not historic-age; no alterations noted.
NOTES
ENDANGERED No Yes

## **PHOTOGRAPH**



View Google Earth 2023 Aerial | Roof

	ITIF		

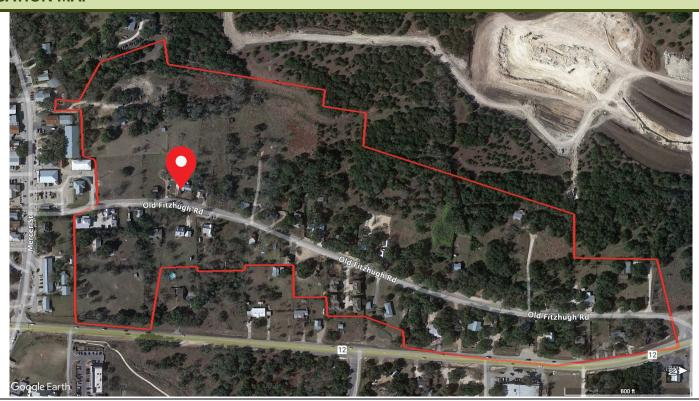
ADDRESS 215 Old Fitzhugh Road		
CITY/TOWN Dripping Springs		
COUNTY Hays STATE TX		
HISTORIC NAME K. M. Davis House		
CURRENT NAME n/a		1 bh
<b>LAT</b> 30.194724 <b>LONG</b> -98.08	9560	
PARCEL# R17921		
<b>LEGAL DESCRIPTION</b> ABS 415 9-2316-02-19 P A	SMITH SURVEY	
1.789 AC GEO#90401229		
<b>OWNER NAME</b> 215 Old Fitzhugh Limited Partners	hip	
OWNER ADDRESS 350 Dripping Springs Ranch F	RD	A THE COLUMN THE PARTY OF THE
Dripping Springs, TX 78620		
HISTORIC USE Domestic / Single Dwelling		
CURRENT USE Domestic / Single Dwelling		
ARCHITECTURAL INFORMATION		
CATEGORY ⊠Building ☐Site ☐Structure ☐O	bject <b>A</b>	CREAGE 1.789
ARCHITECTURAL STYLE(S) Craftsman		
NO. OF STORIES 1	P	<b>LAN</b> L-plan
ROOF TYPE Cross gable	R	OOF MATERIAL Corrugated metal
WALL CLADDING Wood clapboard, limestone ver	neer on W	<b>/INDOWS</b> ⊠Historic □Replacement
addition west (rear) elevation		
WINDOW MATERIAL/CONFIGURATION Wood	frame, double hung	, 1/1 with non-historic exterior aluminum frame storm windows
FRONT PORCH TYPE/PLACEMENT Centered of	on the historic east (p	orimary) elevation with a clipped front gable roof, tapered wood posts,
non-original wood railings, and a concrete deck with		
CHARACTER-DEFINING FEATURES Exposed ra	after tails, tapered po	orch posts, clipped roof gables, projecting front porch
LANDSCAPE FEATURES The building sits near to	he northeast corner	of the parcel. A wire fence atop a low limestone wall extends along the
	-	ds from OFR to the south of the building. A stone sidewalk leads from
the drive to the west (rear) elevation entrance. Grass	covers the remaind	er of the parcel with some scattered trees.
NOTES The house has two side-by-side primary en	trances on the east	elevation. Both doors are replacements.
ANCILLARY STRUCTURES No Yes I. V. Da	ıvis, Jr. House Additi	on near the southeast corner of the parcel, shed to the west of the
main building		

## OLD FITZHUGH ROAD HISTORIC DISTRICT | RESOURCE #33A

ARCHITECTURAL HISTORY	
CONSTRUCTION DATE c. 1941	DISTRICT PERIOD OF SIGNIFICANCE 1881-1970
MOVED No Yes, Date	
HISTORIC CONTEXT Built by local carpenter (per HHM). Katie Dav	ris dismantled the main portion of the ca. 1902 home directly south to
construct the residence. Roark gave the building a high preservation $\boldsymbol{\mu}$	priority rating due it being one of the few "traditional family farms that were
once common within the study area." Waits states Katie Davis never li	ved in the house but rented it out.
PRIORITY ASSESSMENT	
PRIORITY High Medium Low	
INTEGRITY \( \subseteq \text{Location} \subseteq \subseteq \text{Setting} \subseteq \text{Design} \subseteq \text{Materials} \subseteq \text{Workstandard}	rkmanship Neeling Association Not historic-age
<b>ALTERATIONS</b> c. 1980, north ell addition; non-historic front doors	
<b>NOTES</b> The c. 1980 addition is significant in size, but it is compatible	e with the existing building and does not overly detract from the integrity
of the building.	

# **LOCATION MAP**

**ENDANGERED** ⊠No ☐Yes



## **PHOTOGRAPHS**



View W | East (primary) elevation



View NW | East (primary) and south elevations

## OLD FITZHUGH ROAD HISTORIC DISTRICT | RESOURCE #33A



View NE | West (rear) and south elevations

## OLD FITZHUGH ROAD HISTORIC DISTRICT | RESOURCE #33B

ANCILLARY STRUCTURE #33B	
CATEGORY ⊠Building ☐Site ☐Structure ☐Object	CONSTRUCTION DATE c. 1916
CURRENT USE Shed	HISTORIC USE Domestic / Single Dwelling
NO. OF STORIES 1	EXTERIOR WALL CLADDING Wood clapboard
ROOF TYPE Side gable	ROOF MATERIAL Corrugated metal
*10==0 ··· · · · · · · · · · · · · · · · ·	

**NOTES** Waits stated this was a two-room 1916 addition to the original 1902 house. The main building was torn down in 1941, and Bradley Davis used the addition for storage. Roark assigned a high preservation priority rating due its role as one of the few "traditional family farms that were once common within the study area."

PRIORITY ASSESSMENT
PRIORITY High Medium Low
INTEGRITY
<b>ALTERATIONS</b> Loss of the main portion of the house occurred during the period of significance. Additional alterations include replacement
front doors and concealed windows.
NOTES This building is one of the oldest remaining dwellings in the area, and retains its limestone foundation and most of its original
clapboard siding.
ENDANGERED No Yes

## **PHOTOGRAPH**



View SW | East (primary) and north elevations

## OLD FITZHUGH ROAD HISTORIC DISTRICT | RESOURCE #33C

ANCILLARY STRUCTURE #33C				
CATEGORY Building Site Structure Object	CONSTRUCTION DATE c. 1970			
CURRENT USE Shed	HISTORIC USE Agriculture / Shed			
NO. OF STORIES 1	EXTERIOR WALL CLADDING Corrugated metal			
ROOF TYPE Shed ROOF MATERIAL Corrugated metal				
NOTES Although one of the few remaining agricultural outbuildings in the study area, this structure was constructed ca. 1970 and does not				
have associations with the early development of the property.				
PRIORITY ASSESSMENT				

PRIORITY ASSESSMENT
PRIORITY High Medium Low
INTEGRITY   ☐ Location ☐ Setting ☐ Design ☐ Materials ☐ Workmanship ☐ Feeling ☐ Association ☐ Not historic-age
ALTERATIONS No alterations noted.
NOTES
ENDANGERED No Yes

## **PHOTOGRAPH**



View W | East elevation

**ANCILLARY STRUCTURES** ☐No ☐Yes Garage to the north of the main building

ID	EN		ы	CI	T		N
	4 – 1	4 1 1	П		411	U	IN

ADDRESS 216 Old Fitzhugh Road		
CITY/TOWN Dripping Springs		
COUNTY Hays	STATE TX	A SOLUTION OF THE SOLUTION OF
HISTORIC NAME n/a, not historic age		
CURRENT NAME n/a		
<b>LAT</b> 30.194779 <b>LONG</b> -98.088	915	
PARCEL# R71262		ANNUAR NO.
<b>LEGAL DESCRIPTION</b> MYSTY'S ACRES LOT 11.00	AC	
OWNER NAME PKB Luna Enterprises LLC		
OWNER ADDRESS 1510 E Creek Dr		· · · · · · · · · · · · · · · · · · ·
Dripping Springs, TX 78620		
HISTORIC USE n/a, not historic age		
CURRENT USE Domestic / Single Dwelling		
ARCHITECTURAL INFORMATION		
CATEGORY ⊠Building ☐Site ☐Structure ☐Ob	ject <b>A</b>	CREAGE 1.00
ARCHITECTURAL STYLE(S) No style	·	
NO. OF STORIES 2	P	LAN Rectangular
ROOF TYPE Side gable	R	OOF MATERIAL Standing seam metal
WALL CLADDING Limestone veneer, wood clapbo	ard <b>V</b>	VINDOWS Historic Replacement
WINDOW MATERIAL/CONFIGURATION Double	hung, 1/1	
<b>FRONT PORCH TYPE/PLACEMENT</b> Extends acredeck.	oss the full west (p	rimary) elevation with a shed roof, square wood posts, and a concrete
CHARACTER-DEFINING FEATURES Gabled dorn	mers, limestone ve	neer exterior walls
LANDSCAPE FEATURES The building sits near the	e center of the par	cel. A gravel drive leads from OFR to the garage. Grassy lawn covers
the remainder of the parcel with some trees at the sou	uthwest corner.	
NOTES		

## OLD FITZHUGH ROAD HISTORIC DISTRICT | RESOURCE #34A


ARCHITECTURAL HISTORY	
CONSTRUCTION DATE 1999	DISTRICT PERIOD OF SIGNIFICANCE 1881-1970
MOVED ⊠No ☐Yes, Date	
HISTORIC CONTEXT Original lot was part of the land sold from J.A.	A. Smith to Dr. E.P. Shelton in 1898. Later belonged to Edgar V. Shelton
(1954), John E. Shelton (1962), and Clarence Shelton (1968) who subdi	vided the lot. Misty and Russell Shelton built home 1996. Later sold to Lori
McCarter (2002) and Karen Shelton Britsch (2006). Now owned by PK	B Luna Enterprises LLC.
PRIORITY ASSESSMENT	
PRIORITY ☐ High ☐ Medium ☐ Low	
INTEGRITY Location Setting Design Materials Wo	rkmanship Feeling Association Not historic-age
ALTERATIONS Not historic-age; no alterations noted	
NOTES	

# **LOCATION MAP**

**ENDANGERED** ⊠No ☐Yes



## OLD FITZHUGH ROAD HISTORIC DISTRICT | RESOURCE #34A



View E | West (primary) elevation

## OLD FITZHUGH ROAD HISTORIC DISTRICT | RESOURCE #34B

ANCILLARY STRUCTURE #34B	
CATEGORY ⊠Building ☐Site ☐Structure ☐Object	CONSTRUCTION DATE 2003
CURRENT USE Garage	HISTORIC USE n/a, not historic age
NO. OF STORIES 1	EXTERIOR WALL CLADDING Wood clapboard
ROOF TYPE Front gable	ROOF MATERIAL Corrugated metal
NOTES	

PRIORITY ASSESSMENT
PRIORITY High Medium Low
INTEGRITY Location Setting Design Materials Workmanship Feeling Association Not historic-age
ALTERATIONS Not historic-age; no alterations noted.
NOTEC
NOTES
ENDANGERED No Yes

## **PHOTOGRAPH**



View E | West (primary) elevation

ID	EN		ы	CI	T		N
	4 – 1	4 1 1	П		411	U	IN

ADDRESS 214 Old Fitzhugh Road		
CITY/TOWN Dripping Springs		
COUNTY Hays STATE TX		
HISTORIC NAME n/a		
CURRENT NAME n/a		
<b>LAT</b> 30.194438	<b>LONG</b> -98.088848	
PARCEL# R91736		
LEGAL DESCRIPTION CLARENC	E T SHELTON THE, LOT 2, ACRES	
1.06		
OWNER NAME Green, Kathy Ann	Huey & Robert	
OWNER ADDRESS 9003 Fairway	Hill Dr	Will a second se
Austin, TX 78	750	
HISTORIC USE n/a, not historic ag	je	
CURRENT USE Domestic / Single	Dwelling	
ARCHITECTURAL INFORM	IATION	
CATEGORY ⊠Building ☐Site ☐	Structure Object	ACREAGE 1.06
ARCHITECTURAL STYLE(S) Ran	ich	
NO. OF STORIES 1		PLAN Rectangular
ROOF TYPE Cross gable		ROOF MATERIAL Asphalt shingle
WALL CLADDING Stone veneer		WINDOWS Historic Replacement
WINDOW MATERIAL/CONFIGU	RATION Vinyl frame, double hu	ng, 9/6
	•	
FRONT PORCH TYPE/PLACEME	ENT Centered on the west (prima	ary) elevation underneath primary roof with turned wood columns and a
concrete deck at grade.		,,
CHARACTER-DEFINING FEATU	RES Stone veneer asymmetrical	front gable
	and tender, asymmetrical	3
I ANDSCADE FEATURES The but	ilding sits near the west side of th	ne parcel, set back from OFR. A half-circle gravel drive extends from OFR
	<u> </u>	of the building; a paved driveway . A low stone wall extends along the
west side of the parcel, along OFR.	icis of the parcer to cross in nont	or the building, a paved driveway. A low storie wall exterios along the
NOTES		
ANCILLARY STRUCTURES ⊠N	o 🗌 Yes	

#### **OLD FITZHUGH ROAD HISTORIC DISTRICT | RESOURCE #35**

# ARCHITECTURAL HISTORY CONSTRUCTION DATE 1999 DISTRICT PERIOD OF SIGNIFICANCE 1881-1970 MOVED No Yes, Date

**HISTORIC CONTEXT** J.A. Smith built the first residence in 1883, later purchased in 1898 by Dr. E.P. Shelton. Shelton and his family resided in the home throughout his life. Later belonged to Edgar V. Shelton (1954), John E. Shelton (1962), and Clarence Shelton (1968) who subdivided the lot. The old home fell into disrepair and was demolished in the late twentieth century. Ruthie May and Jack Huey purchased the lot in 1998 and likely built the current dwelling soon after.

PRIORITY ASSESSMENT
PRIORITY High Medium Low
INTEGRITY Location Setting Design Materials Workmanship Feeling Association Not historic-age
ALTERATIONS Not historic-age; no alterations noted
NOTES
ENDANGERED No Yes

## **LOCATION MAP**



## **PHOTOGRAPHS**



View NE | West (primary) and south elevations

ID	EN		ы	CI	T		N
	4 – 1	4 1 1	П		411	U	IN

		_
ADDRESS 150 Old Fitzhugh Road		
CITY/TOWN Dripping Springs		
COUNTY Hays	STATE TX	
HISTORIC NAME I.C.P/ McLendor	n House	
CURRENT NAME n/a		
<b>LAT</b> 30.194211	LONG -98.089213	
PARCEL# R23576		
LEGAL DESCRIPTION WIT CHAP	MAN #2 BLK N PT 6 ABS 415 PA	
SMITH AC 0.28 9-2210-03-02 GEO	#90403766	
OWNER NAME Scott, John Jr		
OWNER ADDRESS PO Box 115		
	ngs, TX 78620	
Dripping Spin	193, 17, 70020	
HISTORIC USE Domestic / Single	Dwelling: Industry / Communicati	ons
CURRENT USE Domestic / Single		UII S
CORRENT OSE Domestic/Single	Dweiling	
ARCHITECTURAL INFORM	IATION	
<b>CATEGORY</b> ⊠Building □Site □	Structure Object	ACREAGE 0.28
ARCHITECTURAL STYLE(S) Nat	ional Folk - Massed-Plan	
NO. OF STORIES 1		PLAN Rectangular
ROOF TYPE Gable		ROOF MATERIAL Corrugated Metal
WALL CLADDING Aluminum lap s	siding	WINDOWS ⊠Historic □Replacement
	=	ing, 2/2. Non-historic metal storms cover all windows.
FRONT PORCH TYPE/PLACEME	NT Recessed into the southwes	t corner of the building. Infilled since the 1988 HHM survey.
	THE RECESSED THE SECURITY OF	t corner of the banding. Immed since the 1990 fill im barvey.
CHARACTER-DEFINING FEATUR	PES Ditched gable roof central I	mostono chimnov minimal dotailing
CHARACTER-DEI IMINGTEATOR	ALS Fitched gable 1001, central 1	mestone chiliney, minima detailing
		of the parcel. A gravel drive leads from OFR to the garage. A wood
	the south and east of the main bu	ilding. Grass covers the remainder of the parcel with trees along the
perimeter.		
NOTES		
		I
ANCILLARY STRUCTURES N	o ⊠Yes Garage to the southeas	of the main building

#### OLD FITZHUGH ROAD HISTORIC DISTRICT | RESOURCE #36A

## **ARCHITECTURAL HISTORY**

**CONSTRUCTION DATE** 1890

**DISTRICT PERIOD OF SIGNIFICANCE** 1881-1970

MOVED ⊠No ☐Yes, Date

**HISTORIC CONTEXT** Unnamed DS library source claims this is the I.C.P. McLendon House built in 1884 which later housed the telephone exchange until his son Samp built a new house at 115 OFR in 1912. The McLendon family sold the property to O.V. Stubbs in 1921. Subsequent sales of the property include to J.E. Spaw in 1925, I.D. Hedges in 1934, D.W. Crenshaw in 1936, O.J. Bean in 1937, John W. Ireland in 1957, and Bessie Ireland Scott in 1971.

Roark refers to the home as the Patton house, although deed records do not suggest he ever owned the property. If the source material is accurate, this is one of the oldest remaining homes in the district.

D	ы		Ы	ITY /	$\Lambda$ C	CE	22	МЕ	NIT
	KI	U				ЭE	22		I VI

PRIORITI ASSESSIMENT
PRIORITY High Medium Low
INTEGRITY  \( \subseteq \text{Location} \) \( \subseteq \text{Setting} \) \( \subseteq \text{Design} \) \( \subseteq \text{Materials} \) \( \subseteq \text{Workmanship} \) \( \subseteq \text{Feeling} \) \( \subseteq \text{Association} \) \( \subseteq \text{Not historic-age} \)
<b>ALTERATIONS</b> Post-1988, infilled front porch; non-original aluminum lap siding; non-original window and door surrounds.
<b>NOTES</b> Despite alterations to the porch and materials, the property retains high priority as one of the oldest extant dwellings in the district
and for its association with the early development of telecommunications in Dripping Springs.
ENDANGERED ☐ No ☐ Yes Building is leaning/sinking

## **LOCATION MAP**



## **PHOTOGRAPHS**



View NE | West and south elevations




View E | West elevation

## OLD FITZHUGH ROAD HISTORIC DISTRICT | RESOURCE #36B

ANCILLARY STRUCTURE #36B	
CATEGORY ⊠Building □Site □Structure □Object	CONSTRUCTION DATE 1910
CURRENT USE Garage	HISTORIC USE Outbuilding
NO. OF STORIES 1	EXTERIOR WALL CLADDING Vertical wood plank
ROOF TYPE Side Gable	ROOF MATERIAL Corrugated metal
NOTES One of the few remaining historic-age outbuildings associ	iated with early twentieth century development.

PRIORITY ASSESSMENT
PRIORITY High Medium Low
INTEGRITY   ☐ Location ☐ Setting ☐ Design ☐ Materials ☐ Workmanship ☐ Feeling ☐ Association ☐ Not historic-age
<b>ALTERATIONS</b> Replacement roof; non-original wood plank doors cover what appear to be historic wood doors with glazing.
NOTES
ENDANGERED No Yes

## **PHOTOGRAPH**



View E | West elevation

ID		 ~ A 7		П
ID	EN	CA	ш	IVI

ADDRESS 102 Old Fitzhugh Road
CITY/TOWN Dripping Springs

COUNTY Hays	STATE TX		
HISTORIC NAME W.T. Chapman Boarding House			
CURRENT NAME Eclectic Innova	tive Solutions LLC		
<b>LAT</b> 30.193815	LONG -98.089213		
PARCEL# R23575			
LEGAL DESCRIPTION WITCHAF	PMAN #2 9-2210-03-03 BLK S PT		
OF 6 & ABS 415 P A SMITH SURVEY	0.443 AC* GEO#90403765		
<b>OWNER NAME</b> Weeton Propertie	s LLC		
OWNER ADDRESS 6433 Soter P	kwy		
Austin, TX 78	3735		
HISTORIC USE Domestic / Boardi	ing House; Domestic / Single Dwe	lling	
CURRENT USE Commerce / Busin	ness		
ARCHITECTURAL INFORM	MATION		
CATEGORY ⊠Building ☐Site ☐	Structure Object	ACREAGE 0.443	
ARCHITECTURAL STYLE(S) No	Style		
NO. OF STORIES 2	-	PLAN Cross	
ROOF TYPE Cross gable		ROOF MATERIAL Standing seam metal	
WALL CLADDING Fiber cement a	and stone veneer	WINDOWS ☐ Historic ☐ Replacement	
WINDOW MATERIAL/CONFIGU	RATION Vinyl frame, fixed pane	with simulated check rail and divided lite grills	
FRONT PORCH TYPE/PLACEMI	<b>ENT</b> Centered on the south (prin	ary) elevation below an enclosed second-story. Features tapered wood	
columns atop stone piers and a con-	crete slab deck at grade.		
CHARACTER-DEFINING FEATU	RES Cross-gable massing, limes	tone veneer exterior walls	
LANDSCAPE FEATURES The ma	 ain building is located at the north	west corner of the parcel. A stepped stone wall extends along the west	
elevation of the main building. A secondary building is located at the southwest corner of the parcel and a carport and trash corral is located			
near the northeast corner of the parcel. A paved parking lot covers the remainder of the parcel with some landscaping beds and trees.			
NOTES			
ANCILLARY STRUCTURES IN	ANCILLARY STRUCTURES No Yes Secondary building at the south end of the parcel, carport and trash corral near the northeast		
ALIGILLANI SINOCIONES IN	In Myes Secondary building at the	ne south end of the narcel, carnort and trach corral near the northeast	
corner of the parcel	lo ⊠Yes Secondary building at tl	ne south end of the parcel, carport and trash corral near the northeast	

## OLD FITZHUGH ROAD HISTORIC DISTRICT | RESOURCE #37A

ARCHITECTURAL HISTORY	
CONSTRUCTION DATE 1881	DISTRICT PERIOD OF SIGNIFICANCE 1881-1970
MOVED ⊠No ☐Yes, Date	
HISTORIC CONTEXT In 1881, W.T. Chapman platted the towns	ite, and the Austin-Fredericksburg Road (roughly present-day
Mercer Street) was the main commercial core of the community	y. That year the first school opened, Dripping Springs Academy,
and Chapman constructed a two-story boarding house across	Fitzhugh Road to house students. The building was later converted
to a residence, and was remodeled several times throughout the	ne twentieth century, most recently ca. 2016 when the entire
exterior, and likely interior, was substantially altered.	
PRIORITY ASSESSMENT	
PRIORITY ☐ High ☐ Medium ☐ Low	
INTEGRITY \( \text{\text{Location}} \) \( \text{Setting} \) \( \text{Design} \) \( \text{Materials} \) \( \text{Workstandard} \)	orkmanship Feeling Association Not historic-age
<b>ALTERATIONS</b> Original building was remodeled and extensively al	tered beyond recognition c. 2016. Current structure retains similar form
	ent building is unrecognizable as an historic 1881 boarding house and
residence.	
NOTES	

# **LOCATION MAP**

**ENDANGERED** ⊠No ☐Yes



## **PHOTOGRAPHS**



View NE | South (primary) and west elevations



View SE | North and west elevations

## OLD FITZHUGH ROAD HISTORIC DISTRICT | RESOURCE #37B

ANCILLARY STRUCTURE #37B	
CATEGORY ☐ Building ☐ Site ☐ Structure ☐ Object	CONSTRUCTION DATE 2016
CURRENT USE Other / Carport and trash corral	HISTORIC USE n/a; not historic age
NO. OF STORIES 1	EXTERIOR WALL CLADDING Stone veneer
ROOF TYPE Shed	ROOF MATERIAL Standing seam metal
NOTES	

PRIORITY ASSESSMENT
PRIORITY High Medium Low
INTEGRITY Location Setting Design Materials Workmanship Feeling Association Not historic-age
ALTERATIONS Not historic-age; no alterations noted.
NOTES
ENDANGERED No Yes

## **PHOTOGRAPH**



View NE | South (primary) and west elevations

## OLD FITZHUGH ROAD HISTORIC DISTRICT | RESOURCE #37C

	OLD FITZHOOH ROAD HISTORIC DISTRICT   INLSOUNCE #37C
ANCILLARY STRUCTURE #37C	
CATEGORY ∑Building ☐Site ☐Structure ☐Object	CONSTRUCTION DATE 2016
CURRENT USE Commerce / Business	HISTORIC USE n/a; not historic age
NO. OF STORIES 1.5	EXTERIOR WALL CLADDING Fiber cement, stone veneer
ROOF TYPE Hipped, gable	ROOF MATERIAL Standing seam metal
NOTES	
PRIORITY ASSESSMENT	

PRIORITY ASSESSMENT
PRIORITY High Medium Low
INTEGRITY □Location □Setting □Design □Materials □Workmanship □Feeling □Association ☑Not historic-age
ALTERATIONS Not historic-age; no alterations noted.
NOTES
ENDANGERED No Yes

# **PHOTOGRAPH**



View S | North (primary) elevation

	ICAT	

ADDRESS 100 Old Fitzhugh Road		
CITY/TOWN Dripping Springs		
COUNTY Hays	STATE TX	
HISTORIC NAME D.W. Crenshaw / John E. Spaw House		
CURRENT NAME n/a		
<b>LAT</b> 30.193653	<b>LONG</b> -98.088678	
PARCEL# R17947		
LEGAL DESCRIPTION A0415 PHIL	LIP A SMITH SURVEY, ACRES 3.1	
OWNER NAME PKB Bebe Enterpri	ses LLC	
OWNER ADDRESS 1510 E Creek D	)r	
Dripping Sprin	gs, TX 78620	
HISTORIC USE Domestic / Single [	Dwelling	
CURRENT USE Domestic / Single I	Dwelling	
ARCHITECTURAL INFORM	ATION	
		ACDEACE 247
CATEGORY Building Site		ACREAGE 3.17
ARCHITECTURAL STYLE(S) Craf	tsman	BIAND
NO. OF STORIES 1		PLAN Rectangular
_		ROOF MATERIAL Corrugated metal
WALL CLADDING Wood clapboard		WINDOWS Historic Replacement
WINDOW MATERIAL/CONFIGUR	RATION Wood-sash, double-hu	ng, 1/1; historic wood-frame exterior screens
FRONT PORCH TYPE/PLACEME	NT One bay roughly centered of	on the primary (south) elevation with a front-gable roof, tapered box posts
on brick piers, and a concrete deck		
CHARACTER-DEFINING FEATUR	RES Exposed rafter tails, decora	tive exterior wood window screens
LANDSCAPE FEATURES The building sits near the southwest corner of the parcel. A gravel drive provides access from OFR. A low stone		
wall extends behind the main building Trees, shrubs, and grass cover the re		n building and the parcel perimeter and cluster at the center of the parcel.
NOTES The main building sits on pi	ers, installed c. 2016 due to struc	ctural issues.

**ANCILLARY STRUCTURES** No Yes Shed near the northeast corner of the main building, shed at the north side of the parcel

#### OLD FITZHUGH ROAD HISTORIC DISTRICT | RESOURCE #38A

## **ARCHITECTURAL HISTORY**

**CONSTRUCTION DATE** c. 1925

**DISTRICT PERIOD OF SIGNIFICANCE** 1881-1970

**MOVED** ⊠No ☐Yes, Date

**HISTORIC CONTEXT** Originally part of John Short Addition, eventually sold to I.C.P. McLendon, then John R. Hamilton (1886), R.H. Haines (1899), J.B. Middlebrooks (1906), and W.L. Dye (1916). D.W. Crenshaw and wife purchased in 1925 and demolished old structure to construct new home. Remained in Crenshaw family until 1939, sold to J.E. Spaw in 1941. Remained in Spaw family until ca. 2011. One of the few parcels within the district that still engages in small-scale agriculture.

#### **PRIORITY ASSESSMENT**

**PRIORITY** ⊠High ☐ Medium ☐ Low

INTEGRITY \( \text{Location} \) \( \text{Setting} \) \( \text{Design} \) \( \text{Materials} \) \( \text{Workmanship} \) \( \text{Feeling} \) \( \text{Association} \)

**ALTERATIONS** Possible early alterations prior to 1930; non-historic carport on north elevation; non-original porch railings; c. 2016, historic foundation removed and replaced with concrete piers

#### **NOTES**

**ENDANGERED** No Yes; Structural issues appear to have been addressed c. 2016 with concrete foundation piers. However, lower clapboards have not been replaced, leaving the apron and lower walls exposed to the elements and susceptible to rot and deterioration.

#### **LOCATION MAP**



## **PHOTOGRAPHS**



View NE | South (primary) and west elevations



View SE | North and west elevations

## OLD FITZHUGH ROAD HISTORIC DISTRICT | RESOURCE #38B

ANCILLARY STRUCTURE #38B		
CATEGORY ⊠Building ☐Site ☐Structure ☐Object	CONSTRUCTION DATE c. 1925	
CURRENT USE Outbuilding	HISTORIC USE Outbuilding	
NO. OF STORIES 1	EXTERIOR WALL CLADDING Vertical wood plank	
ROOF TYPE Gable	ROOF MATERIAL Corrugated metal	
NOTES Associated with 1920s Crenshaw homestead and subsistence farm/ranch		
PRIORITY ASSESSMENT		
PRIORITY ⊠High ☐ Medium ☐ Low		

PRIORITY ASSESSMENT
PRIORITY High Medium Low
INTEGRITY   ☐ Location ☐ Setting ☐ Design ☐ Materials ☐ Workmanship ☐ Feeling ☐ Association ☐ Not historic-age
<b>ALTERATIONS</b> No significant alterations noted.
NOTES
ENDANGERED No Yes

## **PHOTOGRAPH**



View E | West elevation

## OLD FITZHUGH ROAD HISTORIC DISTRICT | RESOURCE #38C

CONSTRUCTION DATE c. 2000
HISTORIC USE n/a; not historic-age
EXTERIOR WALL CLADDING Unknown; not visible from ROW
ROOF MATERIAL Metal

PRIORITY ASSESSMENT
PRIORITY High Medium Low
INTEGRITY Location Setting Design Materials Workmanship Feeling Association Not historic-age
ALTERATIONS Not historic-age; no alterations noted.
NOTES
ENDANGERED No Yes

# **PHOTOGRAPH**



View Google Earth 2024 Aerial | Roof

						N 11
•	1	NII	ΊF	$\Lambda$ I	IC)	
		171		=\		$\mathbf{I}$

ADDRESS 380 Mercer Street	
CITY/TOWN Dripping Springs	
COUNTY Hays S	TATE TX
HISTORIC NAME Garza Ranch/Garnett Ranch	
CURRENT NAME n/a	
<b>LAT</b> 30.193979 <b>LONG</b> -98.09054	
<b>PARCEL#</b> R17897, R23572	
<b>LEGAL DESCRIPTION</b> A0415 PHILIP A SMITH SURVE	Y, ACRES 1.02;
A0415 PHILIP A SMITH SURVEY, ACRES 3.53	
OWNER NAME Garza, Richard R & Rosa L	
OWNER ADDRESS 380 W Mercer St	
Dripping Springs, TX 78620	
HISTORIC USE Domestic / Single Dwelling	
CURRENT USE Domestic / Single Dwelling	
ARCHITECTURAL INFORMATION	
CATEGORY Building Site Structure Object	ACREAGE 4.55
CATEGORY ⊠Building □Site □Structure □Object ARCHITECTURAL STYLE(S) No Style	ACREAGE 4.55
	PLAN Rectangular
ARCHITECTURAL STYLE(S) No Style	
ARCHITECTURAL STYLE(S) No Style NO. OF STORIES 1	PLAN Rectangular
ARCHITECTURAL STYLE(S) No Style  NO. OF STORIES 1  ROOF TYPE Gable  WALL CLADDING Limestone, horizontal plank	PLAN Rectangular  ROOF MATERIAL Corrugated metal
ARCHITECTURAL STYLE(S) No Style  NO. OF STORIES 1  ROOF TYPE Gable  WALL CLADDING Limestone, horizontal plank	PLAN Rectangular  ROOF MATERIAL Corrugated metal  WINDOWS Alistoric Replacement
ARCHITECTURAL STYLE(S) No Style  NO. OF STORIES 1  ROOF TYPE Gable  WALL CLADDING Limestone, horizontal plank  WINDOW MATERIAL/CONFIGURATION Wood-sas  FRONT PORCH TYPE/PLACEMENT None	PLAN Rectangular  ROOF MATERIAL Corrugated metal  WINDOWS Alistoric Replacement
ARCHITECTURAL STYLE(S) No Style  NO. OF STORIES 1  ROOF TYPE Gable  WALL CLADDING Limestone, horizontal plank  WINDOW MATERIAL/CONFIGURATION Wood-sas  FRONT PORCH TYPE/PLACEMENT None	PLAN Rectangular  ROOF MATERIAL Corrugated metal  WINDOWS Mistoric Replacement  n, double-hung, 6/6; some with aluminum-frame storm windows
ARCHITECTURAL STYLE(S) No Style  NO. OF STORIES 1  ROOF TYPE Gable  WALL CLADDING Limestone, horizontal plank  WINDOW MATERIAL/CONFIGURATION Wood-sas  FRONT PORCH TYPE/PLACEMENT None  CHARACTER-DEFINING FEATURES Little ornament work zone	PLAN Rectangular  ROOF MATERIAL Corrugated metal  WINDOWS Historic Replacement  n, double-hung, 6/6; some with aluminum-frame storm windows  I, limestone exterior walls, location setback from main roads adjacent to agricultural
ARCHITECTURAL STYLE(S) No Style  NO. OF STORIES 1  ROOF TYPE Gable  WALL CLADDING Limestone, horizontal plank  WINDOW MATERIAL/CONFIGURATION Wood-sas  FRONT PORCH TYPE/PLACEMENT None  CHARACTER-DEFINING FEATURES Little ornament work zone  LANDSCAPE FEATURES The main building sits near	PLAN Rectangular  ROOF MATERIAL Corrugated metal  WINDOWS Historic Replacement  n, double-hung, 6/6; some with aluminum-frame storm windows  r, limestone exterior walls, location setback from main roads adjacent to agricultural the center of two adjacent, associated parcels. A gravel drive provides access from
ARCHITECTURAL STYLE(S) No Style  NO. OF STORIES 1  ROOF TYPE Gable  WALL CLADDING Limestone, horizontal plank  WINDOW MATERIAL/CONFIGURATION Wood-sas  FRONT PORCH TYPE/PLACEMENT None  CHARACTER-DEFINING FEATURES Little ornament work zone  LANDSCAPE FEATURES The main building sits near Mercer Street. Ruins associated with former residences as	PLAN Rectangular  ROOF MATERIAL Corrugated metal  WINDOWS Historic Replacement  n, double-hung, 6/6; some with aluminum-frame storm windows  I, limestone exterior walls, location setback from main roads adjacent to agricultural
ARCHITECTURAL STYLE(S) No Style  NO. OF STORIES 1  ROOF TYPE Gable  WALL CLADDING Limestone, horizontal plank  WINDOW MATERIAL/CONFIGURATION Wood-sas  FRONT PORCH TYPE/PLACEMENT None  CHARACTER-DEFINING FEATURES Little ornament work zone  LANDSCAPE FEATURES The main building sits near Mercer Street. Ruins associated with former residences a grass cover the remainder of the parcels.	PLAN Rectangular  ROOF MATERIAL Corrugated metal  WINDOWS Historic Replacement  n, double-hung, 6/6; some with aluminum-frame storm windows  r, limestone exterior walls, location setback from main roads adjacent to agricultural the center of two adjacent, associated parcels. A gravel drive provides access from
ARCHITECTURAL STYLE(S) No Style  NO. OF STORIES 1  ROOF TYPE Gable  WALL CLADDING Limestone, horizontal plank  WINDOW MATERIAL/CONFIGURATION Wood-sas  FRONT PORCH TYPE/PLACEMENT None  CHARACTER-DEFINING FEATURES Little ornament work zone  LANDSCAPE FEATURES The main building sits near Mercer Street. Ruins associated with former residences as	PLAN Rectangular  ROOF MATERIAL Corrugated metal  WINDOWS Historic Replacement  n, double-hung, 6/6; some with aluminum-frame storm windows  r, limestone exterior walls, location setback from main roads adjacent to agricultural the center of two adjacent, associated parcels. A gravel drive provides access from
ARCHITECTURAL STYLE(S) No Style  NO. OF STORIES 1  ROOF TYPE Gable  WALL CLADDING Limestone, horizontal plank  WINDOW MATERIAL/CONFIGURATION Wood-sas  FRONT PORCH TYPE/PLACEMENT None  CHARACTER-DEFINING FEATURES Little ornament work zone  LANDSCAPE FEATURES The main building sits near Mercer Street. Ruins associated with former residences a grass cover the remainder of the parcels.	PLAN Rectangular  ROOF MATERIAL Corrugated metal  WINDOWS Historic Replacement  n, double-hung, 6/6; some with aluminum-frame storm windows  r, limestone exterior walls, location setback from main roads adjacent to agricultural the center of two adjacent, associated parcels. A gravel drive provides access from
ARCHITECTURAL STYLE(S) No Style  NO. OF STORIES 1  ROOF TYPE Gable  WALL CLADDING Limestone, horizontal plank  WINDOW MATERIAL/CONFIGURATION Wood-sas  FRONT PORCH TYPE/PLACEMENT None  CHARACTER-DEFINING FEATURES Little ornament work zone  LANDSCAPE FEATURES The main building sits near Mercer Street. Ruins associated with former residences a grass cover the remainder of the parcels.	PLAN Rectangular  ROOF MATERIAL Corrugated metal  WINDOWS Historic Replacement  n, double-hung, 6/6; some with aluminum-frame storm windows  r, limestone exterior walls, location setback from main roads adjacent to agricultural the center of two adjacent, associated parcels. A gravel drive provides access from
ARCHITECTURAL STYLE(S) No Style  NO. OF STORIES 1  ROOF TYPE Gable  WALL CLADDING Limestone, horizontal plank  WINDOW MATERIAL/CONFIGURATION Wood-sas  FRONT PORCH TYPE/PLACEMENT None  CHARACTER-DEFINING FEATURES Little ornament work zone  LANDSCAPE FEATURES The main building sits near Mercer Street. Ruins associated with former residences a grass cover the remainder of the parcels.  NOTES	PLAN Rectangular  ROOF MATERIAL Corrugated metal  WINDOWS Historic Replacement  n, double-hung, 6/6; some with aluminum-frame storm windows  r, limestone exterior walls, location setback from main roads adjacent to agricultural the center of two adjacent, associated parcels. A gravel drive provides access from

#### OLD FITZHUGH ROAD HISTORIC DISTRICT | RESOURCE #40A

## **ARCHITECTURAL HISTORY**

**CONSTRUCTION DATE** c. 1965

**DISTRICT PERIOD OF SIGNIFICANCE** 1881-1970

MOVED ⊠No ☐Yes, Date

**HISTORIC CONTEXT** Property ownership of this parcel was difficult to discern; it appears it was inherited by W.S. Chapman's widow who conveyed it to her daughter Fannie Coopwood in 1918. Coopwood sold to W.S. Garnett, Sr. and W.S. Garnett, Jr. (deed mentions a well, an old barn) in 1935, then by Garnett's heirs to Mary Lou Haster in the 1950s, Epifanio and Francisco Garza in 1960, and Richard and Rosa Garza in 1974. This residence was likely constructed by members of the Garza family.

# **PRIORITY ASSESSMENT**

PRIORITY High Medium Low
INTEGRITY \( \subseteq \text{Location} \subseteq \subseteq \text{Setting} \subseteq \text{Design} \subseteq \text{Materials} \subseteq \text{Workmanship} \subseteq \text{Feeling} \subseteq \text{Association}
ALTERATIONS Much of the masonry veneer is in disrepair and is crumbling from the building's exterior. There appears to be a shed roof
addition on the north elevation.
ENDANGERED ☐No ☐Yes Deteriorated cladding has left the building structure exposed to the elements

## **LOCATION MAP**



## **PHOTOGRAPHS**



View SW | North and east elevations



View W | East elevation

## OLD FITZHUGH ROAD HISTORIC DISTRICT | RESOURCE #40B

ANCILLARY STRUCTURE #40B		
CATEGORY ⊠Building ☐Site ☐Structure ☐Object	CONSTRUCTION DATE c. 1975	
CURRENT USE Agriculture / Outbuilding	HISTORIC USE n/a; not historic-age	
NO. OF STORIES 1	<b>EXTERIOR WALL CLADDING</b> Corrugated metal, plywood panels	
ROOF TYPE Shed	ROOF MATERIAL Corrugated metal	
NOTES Likely constructed during the period of Garza family ownership		
PRIORITY ASSESSMENT		
PRIORITY High Medium Low		
INTEGRITY  Location  Setting  Design  Materials  Workmanship  Feeling  Association  Not historic-age		
ALTERATIONS Not historic-age; replacement siding.		
NOTES		
110123		

## **PHOTOGRAPH**

**ENDANGERED** ⊠No ☐ Yes



View NW | East and south elevations

## OLD FITZHUGH ROAD HISTORIC DISTRICT | RESOURCE #40C

ANCILLARY STRUCTURE #40C		
CATEGORY ☐ Building ☐ Site ☐ Structure ☐ Object	CONSTRUCTION DATE c. 1975	
CURRENT USE Agriculture / Outbuilding	HISTORIC USE n/a; not historic-age	
NO. OF STORIES 1	EXTERIOR WALL CLADDING Vertical wood plank, plywood	
ROOF TYPE Gable ROOF MATERIAL Corrugated metal		
NOTES Likely constructed during the period of Garza family ownership		
PRIORITY ASSESSMENT		
PRIORITY ☐ High ☐ Medium ☑ Low		
INTEGRITY Location Setting Design Materials Workmanship Feeling Association Not historic-age		
ALTERATIONS Not historic-age; replacement siding.		
NOTES		

## **PHOTOGRAPH**

**ENDANGERED** ⊠No ☐ Yes



View SW | North and east elevations

## OLD FITZHUGH ROAD HISTORIC DISTRICT | RESOURCE #40D

ANCILLARY STRUCTURE #40D	
CATEGORY Building Site Structure Object	CONSTRUCTION DATE c. 1960
CURRENT USE Agriculture / Outbuilding	HISTORIC USE Agriculture / Outbuilding
NO. OF STORIES 1	EXTERIOR WALL CLADDING Corrugated metal
ROOF TYPE Shed	ROOF MATERIAL Corrugated metal
NOTES	

PRIORITY ASSESSMENT
PRIORITY High Medium Low
INTEGRITY   ☐ Location ☐ Setting ☐ Design ☐ Materials ☐ Workmanship ☐ Feeling ☐ Association ☐ Not historic-age
ALTERATIONS No significant alterations noted.
NOTES
ENDANGERED No Yes

## **PHOTOGRAPH**




View W | North and east elevations

## OLD FITZHUGH ROAD HISTORIC DISTRICT | RESOURCE #40E

ANCILLARY STRUCTURE #40E		
CATEGORY ⊠Building ☐Site ☐Structure ☐Object	CONSTRUCTION DATE c. 1940	
CURRENT USE Agriculture / Barn	HISTORIC USE Agriculture / Barn	
NO. OF STORIES 1	EXTERIOR WALL CLADDING Vertical wood plank	
ROOF TYPE Broken Gable	ROOF MATERIAL Corrugated metal	
NOTES Likely constructed during the period of Garza family ownership		

PRIORITY ASSESSMENT
PRIORITY High Medium Low
INTEGRITY   ☐ Location ☐ Setting ☐ Design ☐ Materials ☐ Workmanship ☐ Feeling ☐ Association ☐ Not historic-age
ALTERATIONS No significant alterations noted, some missing roof material.
NOTES
NOTES
ENDANGERED No Yes

## **PHOTOGRAPH**



View SW | North and east elevations

## OLD FITZHUGH ROAD HISTORIC DISTRICT | RESOURCE #40F

ANCILLARY STRUCTURE #40F	
CATEGORY ☐ Building ☐ Site ☐ Structure ☐ Object	CONSTRUCTION DATE c. 1940
CURRENT USE Other / Ruin	HISTORIC USE Possible Domestic/Single Dwelling or
	Agricultural/Ranching
NO. OF STORIES n/a	EXTERIOR WALL CLADDING Limestone
ROOF TYPE n/a	ROOF MATERIAL n/a
NOTES Unclear if originally domestic or agricultural function. Sketch n	nap in Clear Springs, Limestone Ledges indicates the presence of "rock
nens" on the Garnett property so possible this historically served an ad-	ricultural/ranching purpose Likely constructed during the Garnett famliy

ownership.

PRIORITY ASSESSMENT
PRIORITY High Medium Low
INTEGRITY ☐ Location ☐ Setting ☐ Design ☐ Materials ☐ Workmanship ☐ Feeling ☐ Association ☐ Not historic-age
<b>ALTERATIONS</b> Limestone walls of a former structure, possibly a residence. Structure no longer has a roof, doors, or windows.
NOTES
ENDANGERED ☐ No ☑Yes Ruins, at risk of further deterioration/demolition.

## **PHOTOGRAPH**



View W | East elevation

## OLD FITZHUGH ROAD HISTORIC DISTRICT | RESOURCE #40G

ANCILLARY STRUCTURE #40G	
CATEGORY ☐ Building ☐ Site ☐ Structure ☐ Object	CONSTRUCTION DATE c. 1940
CURRENT USE Other / Ruin	HISTORIC USE Part of Domestic / Single Dwelling
NO. OF STORIES n/a	EXTERIOR WALL CLADDING n/a
ROOF TYPE n/a	ROOF MATERIAL n/a
NOTES This may be a remnant of the old Garnett family home	

PRIORITY ASSESSMENT
PRIORITY High Medium Low
INTEGRITY   ☐ Location ☐ Setting ☐ Design ☐ Materials ☐ Workmanship ☐ Feeling ☐ Association ☐ Not historic-age
<b>ALTERATIONS</b> This limestone chimney is all that remains of a former residence.
NOTES
ENDANGERED ☐ No ☐ Yes Ruins, at risk of further deterioration/demolition.

## **PHOTOGRAPH**



View SW | East elevation