

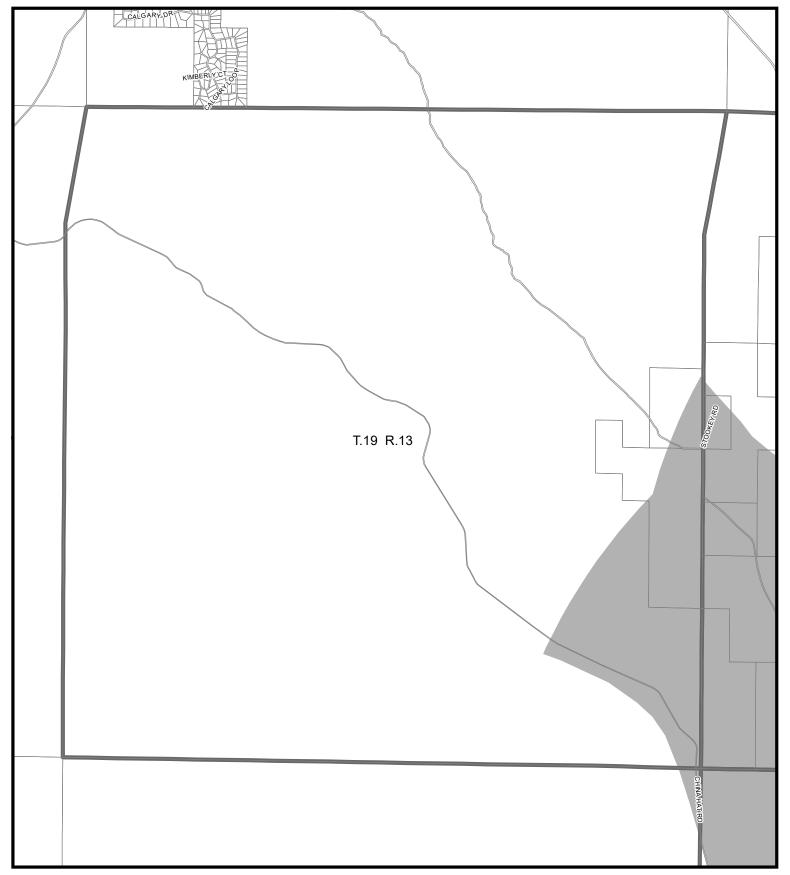
N:\Custom\County\CDD\Planning\PeterG\ODFWSageGrouse\2023Update...

DRAFT 2024 ODFW Sage Grouse Habitat Area Index Map



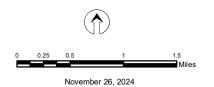
November 26, 2024





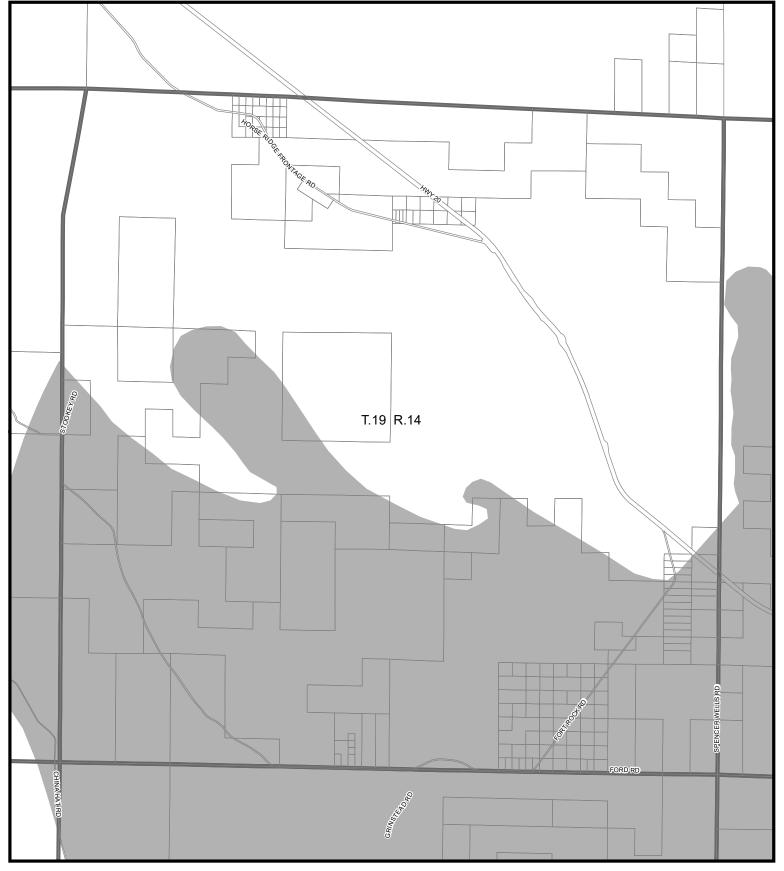
Map 1 of 24





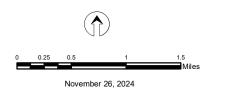


DISCLAMER:
The information on this map was derived from digital databases on Deschules County's GLIS
Care was taken in the creation of this map, but it is grouided "as is". Deschules County
cannot accept any responsibility for errors, cunissions, or positional accuracy in the digital
data or the underlying records. There are no warranties, express or implied, including the
warranty of mechanisability or fileses for a particular purpose, accompanying his product.



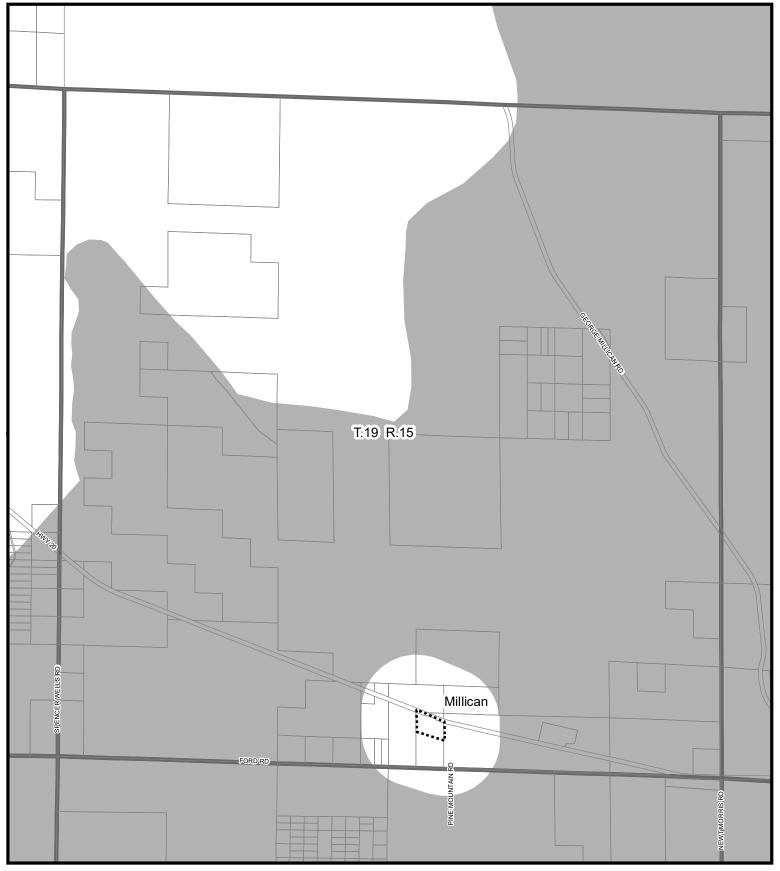
Map 2 of 24

Unincorporated Community Sage Grouse Map Index Core Low-Density



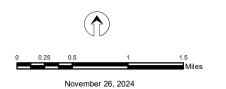


DISCLAMER:
The information on this map was derived from digital databases on Deschutes County's GLI
Care was taken in the creation of this map, but it is growled "as is". Deschutes County
cannot accept any responsibility for errors, omissions, or positional accuracy in the digital
data or the underlying records. There are no warranties, express or implied, including the
warranty of mechanishility or fitness of a paticular purpose, accompanying his product.



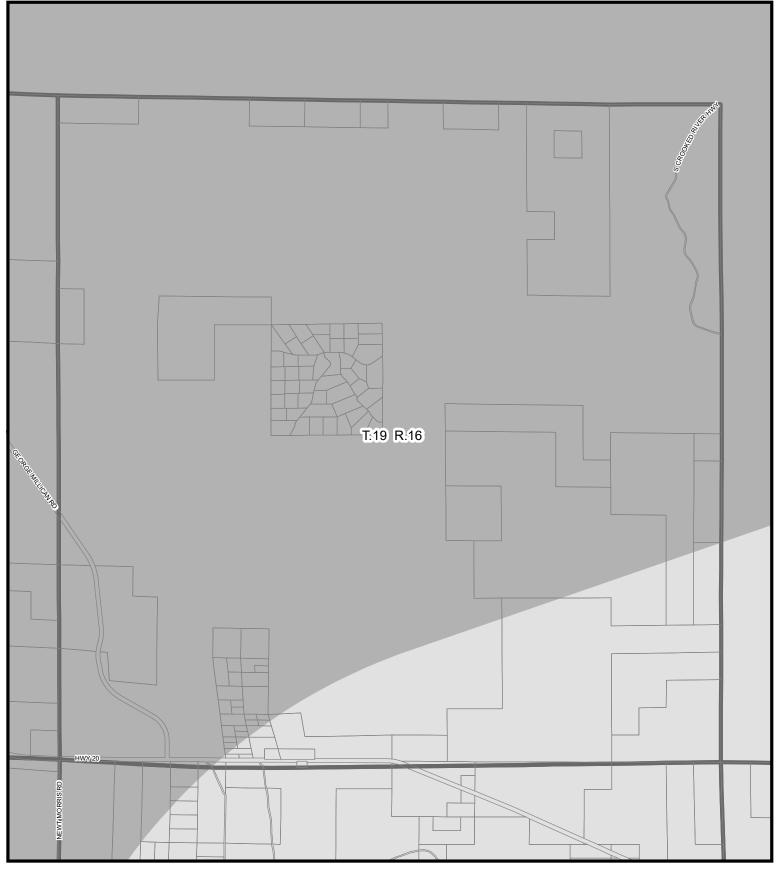
Map 3 of 24

Legend Unincorporated Community Sage Grouse Map Index Core Low-Density



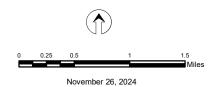


DISCLA MINER:
The information on his may are derived from digital disblases on Describes County's GL
Care was bleen in the creation of this map, but it is prodeed "as is." Described County
and a second of the county of the county of the county of the county of the county
and that or the underlying records. There are no warranties, express or implied, including the
warranty of merchantability or fiftees for a particular purpose, accompanying this product.
However, notification of any enersy will be appreciated.



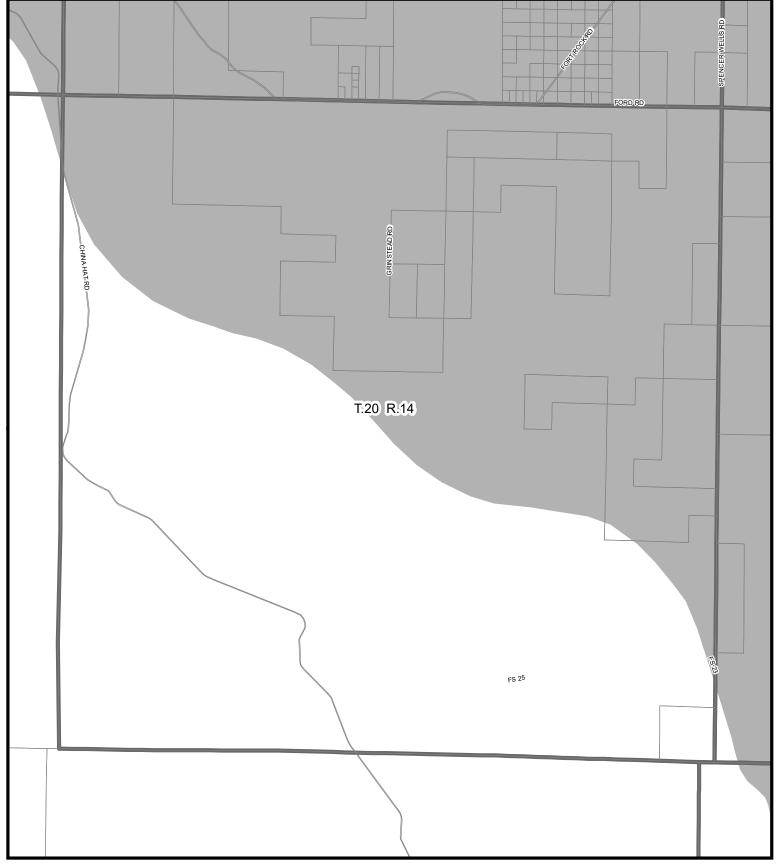
Map 4 of 24

Unincorporated Community Sage Grouse Map Index Core Low-Density



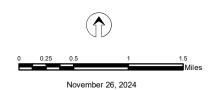


DISCLAMER:
The information on this map was derived from digital databases on Deschutes County's G.I.
Care was taken in the creation of this map, but it is provided "as its". Deschutes County
and the county of the



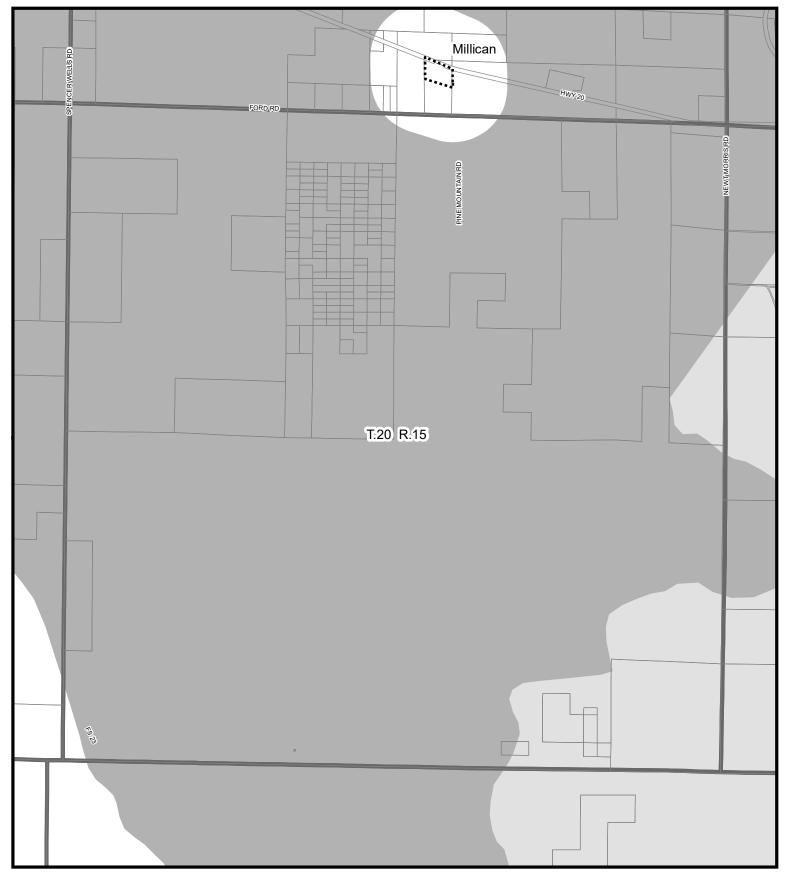
Map 5 of 24



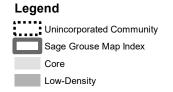


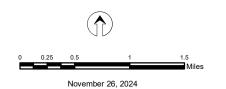


DISCLAMER:
The information on this map was derived from digital databases on Deschutes County's G.I.S.
Care was taken in the creation of this map, but it is growled "as is". Deschutes County,
cannot accept any responsibility for errors, cunissions, or positional accuracy in the digital
data or the underlying records. There are no warrantee, express or implied, including the
warranty of mechanicability or fitness for a particular purpose, accompanying his product.



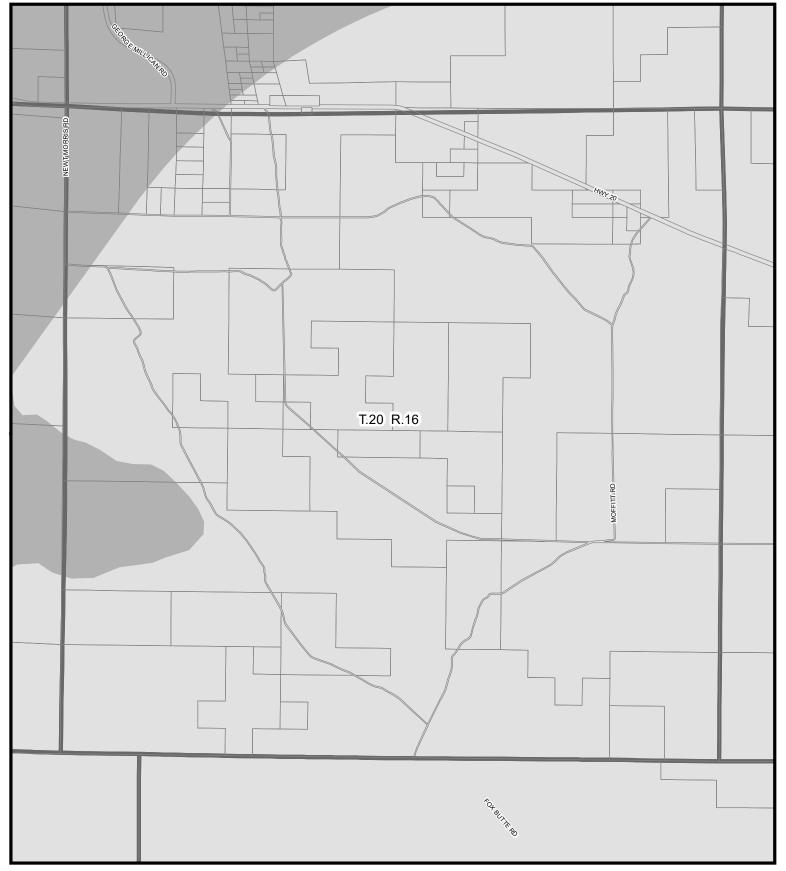
Map 6 of 24





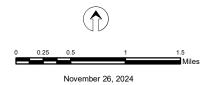


LIDGLA/MENET: On his map was derived from rigital databases on Deschutes County 6.1 The information in the restand with smap, but its gravided has it." Deschuted County cannot accept any responsibility for errors, omissions, or positional accuracy in the digital data or the underlying records. There are no warrantee, or opensor of milectin, including the warranty of merchantability or fitness for a particular purpose, accompanying this product. However, notification of any errors will be appreciated.



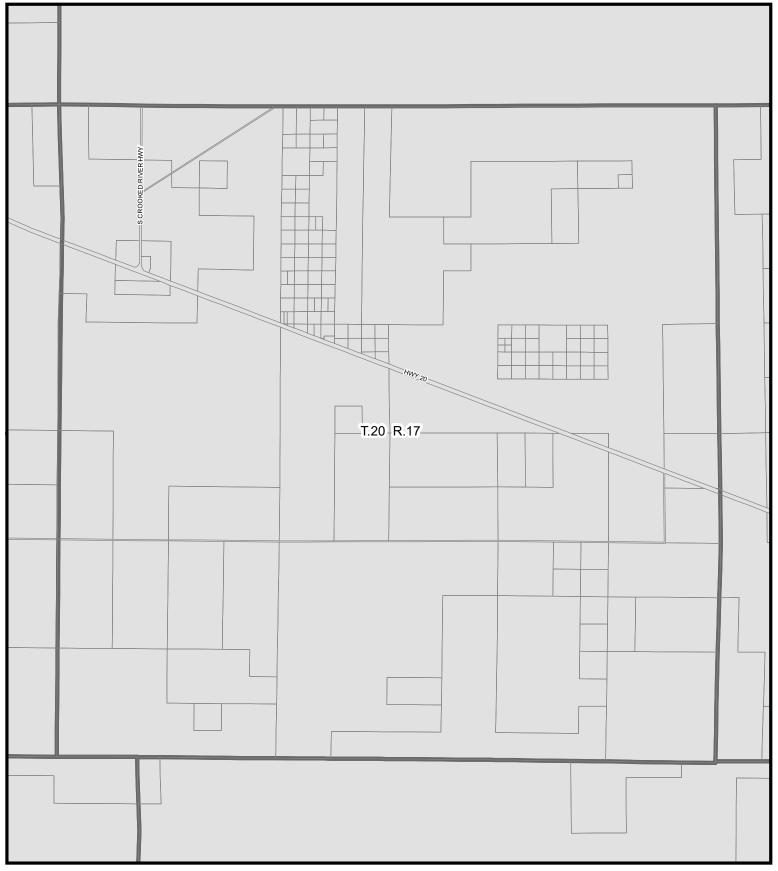
Map 7 of 24





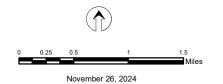


DISCLAMER:
The information on this map was derived from digital databases on Deschutes County's GLI
Care was taken in the creation of this map, but it is grouided "as is". Deschutes County
cannot accept any responsibility for errors, omissions, or positional accuracy in the digital
data or the underlying records. There are no warrantee, oppress or implied, including the
warranty of mechanisability or fitness for a particular purpose, accompanying his product.



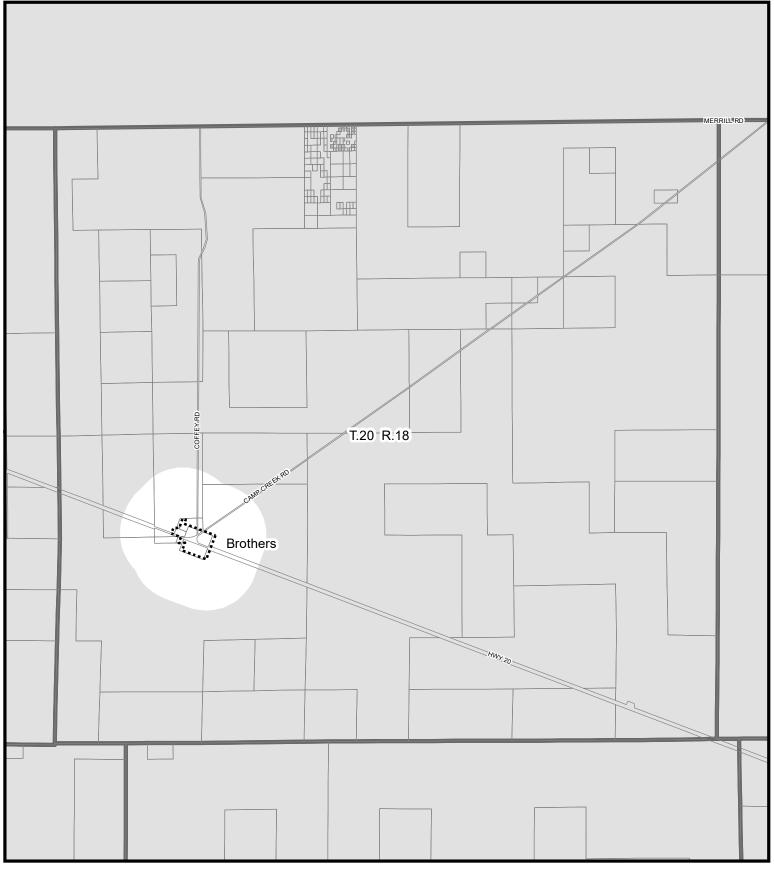
Map 8 of 24

Unincorporated Community Sage Grouse Map Index Core Low-Density



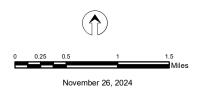


DISCLAMER:
The information on this map was derived from digital databases on Deschutes County's GLI
Care was taken in the creation of this map, but it is growled "as is". Deschutes County
cannot accept any responsibility for errors, omissions, or positional accuracy in the digital
data or the underlying records. There are no warranties, express or implied, including the
warranty of mechanishility or fitness of a paticular purpose, accompanying his product.



Map 9 of 24

Legend Unincorporated Community Sage Grouse Map Index Core Low-Density





DISCLAMED:

The information on this map was derived from digital databases on Deschules Counlys G.

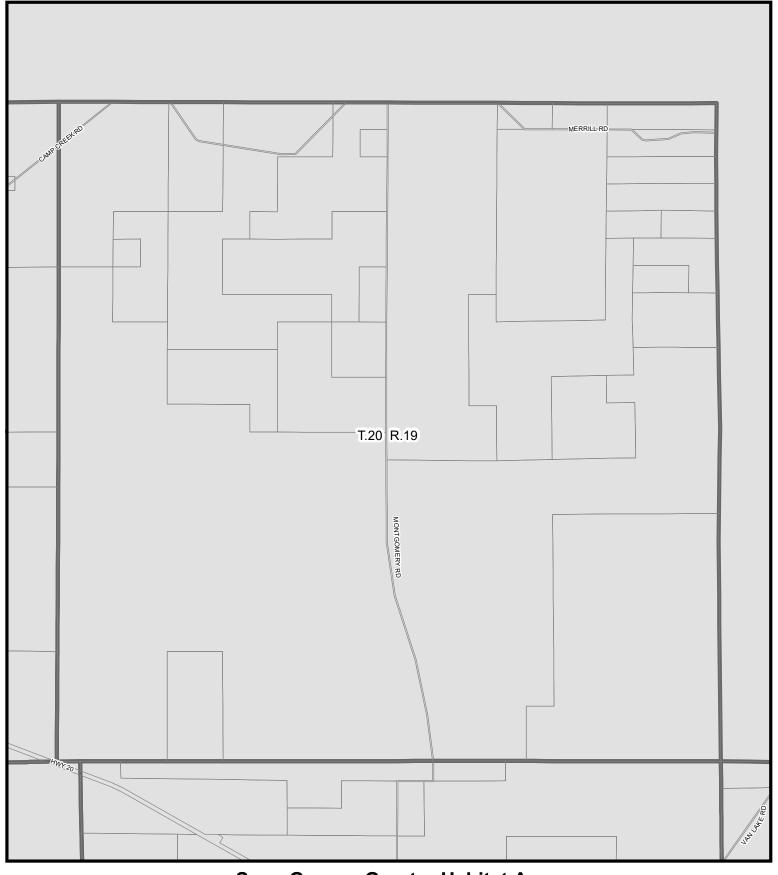
Care was taken in the creation of this map, but it is growled "as is." Deschules Counly

Care was taken in the creation of this map, but it is growled "as is." Deschules Counly

attained accept any responsibility for errors, omissions, or positional accuracy in the digital

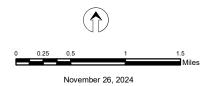
attain or the underlying records. There are no warrantee, express or implied, including the

warranty of merchantability of these soft or a particular purpose, accompanying his product.



Map 10 of 24

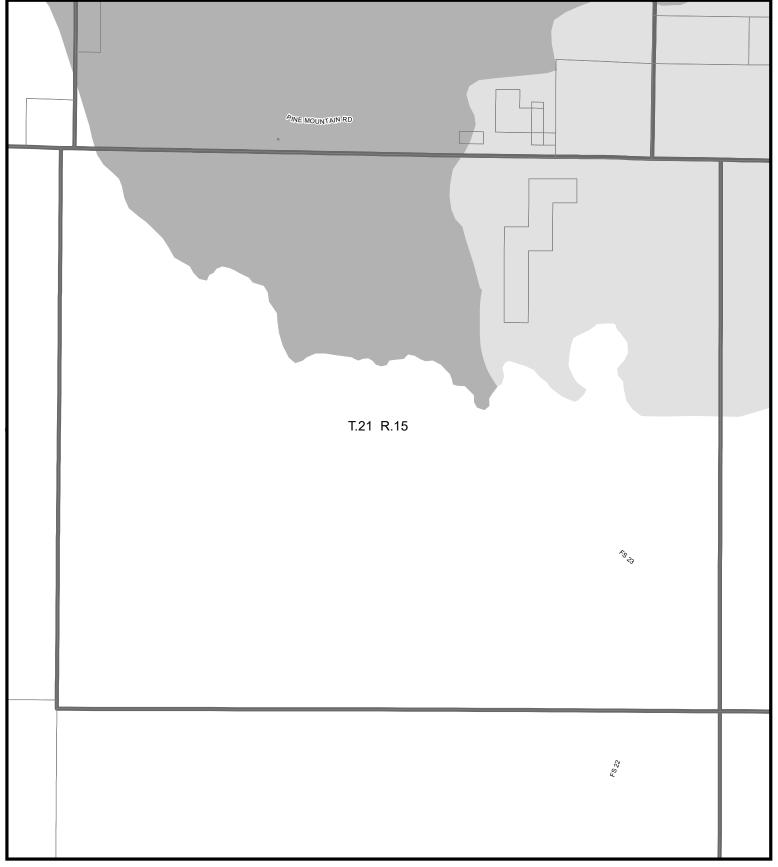
Unincorporated Community Sage Grouse Map Index Core Low-Density





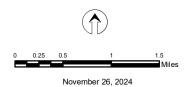
DISCLAMER:

The information on this map was derived from digital databases on Deschutes County's G.I.
Care was blacen in the creation of this map, but it is provided "as is". Deschutes County's G.I.
Care was taken in the creation of this map, but it is provided "as is". Deschutes County
data of the underlying records. There are no warrantee, openess or implied, including the
warranty of metchantability or fiftees for a particular purpose, accompanying this product.
However, notification of any errors will be appreciated.



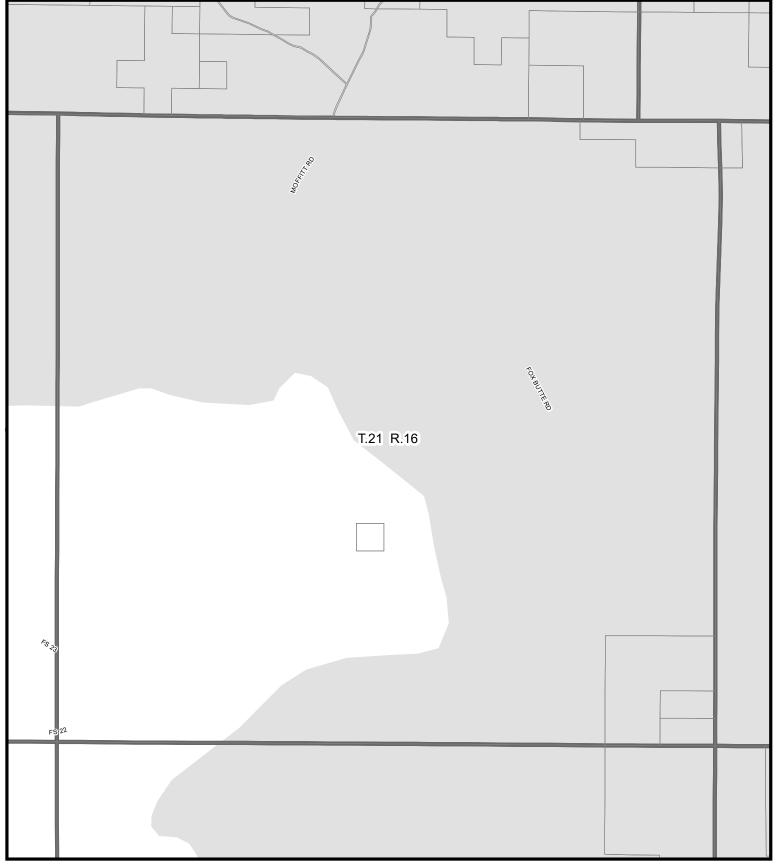
Map 11 of 24





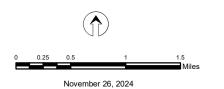


DISCLAMER:
The information on this map was derived from digital databases on Deschutes County's G.I.S.
Care was taken in the creation of this map, but it is grouided "as is". Deschutes County
cannot accept any responsibility for errors, cunissions, or positional accuracy in the digital
data or the underlying records. There are no warrantee, express or implied, including the
warranty of mechanisability or fileses for a particular purpose, accompanying his product.



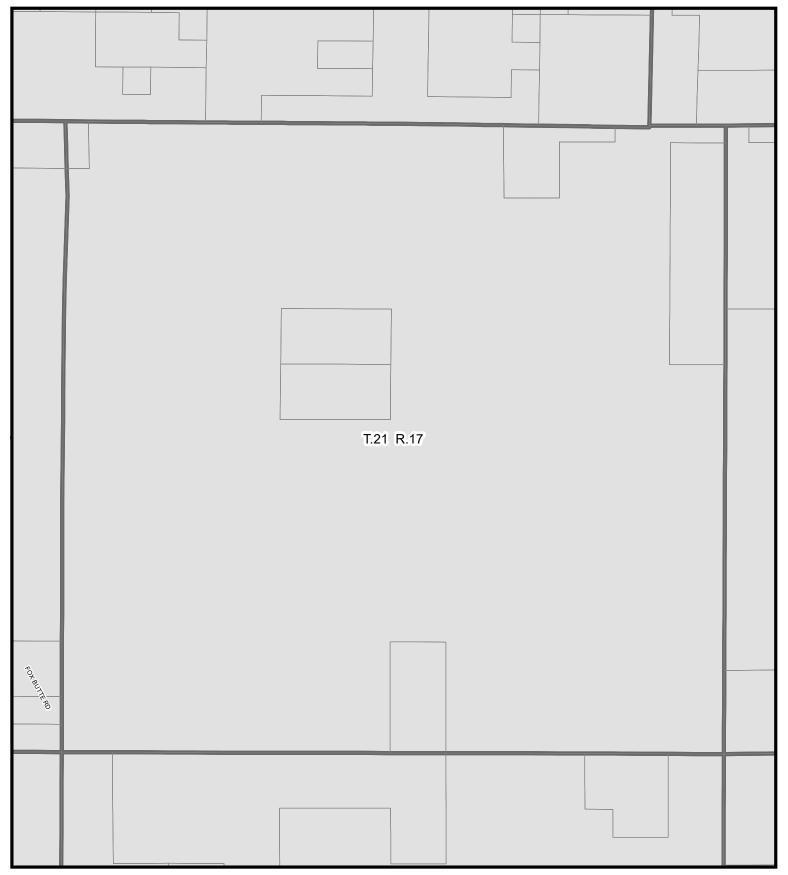
Map 12 of 24





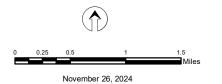


DISCLAMER:
The information on this map was derived from digital databases on Deschutes County's G.I.3.
Care was taken in the creation of this map, but it is grouided "as is". Deschutes County
cannot accept any responsibility for errors, omissions, or positional accuracy in the digital
data or the underlying records. There are no warranties, express or implied, including the
warranty of mechanisability or fitness for a particular purpose, accompanying his product.



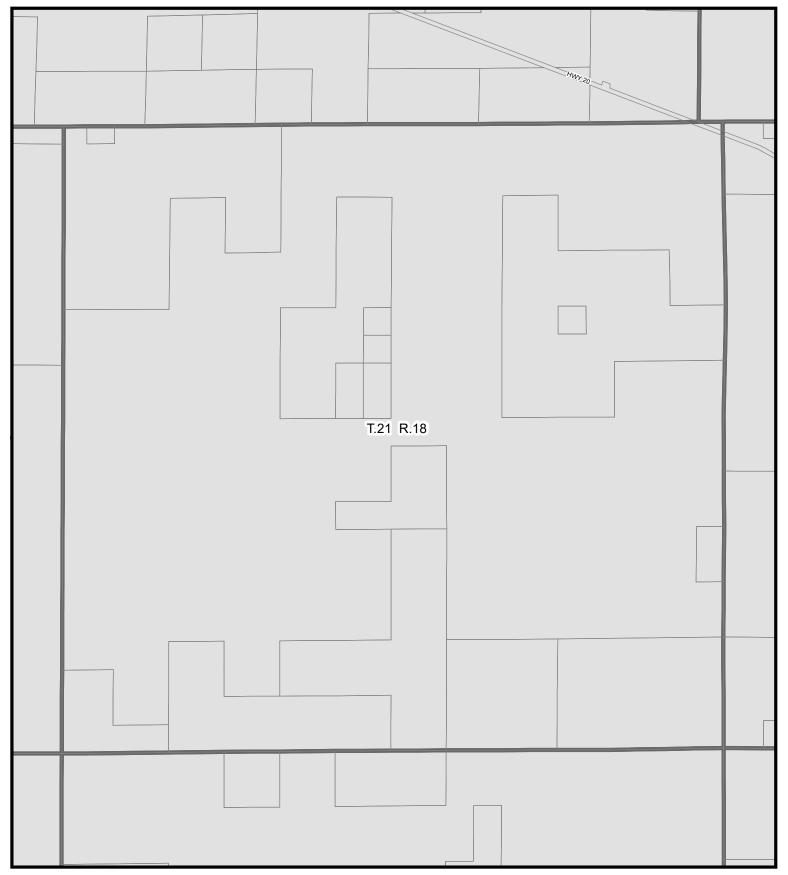
Map 13 of 24





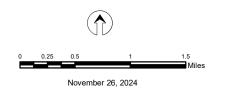


DISCLAMER:
The information on this map was derived from digital databases on Deschules County's GLIS
Care was taken in the creation of this map, but it is grouided "as is". Deschules County
cannot accept any responsibility for errors, cunissions, or positional accuracy in the digital
data or the underlying records. There are no warranties, express or implied, including the
warranty of mechanisability or fitness for a particular purpose, accompanying his product.



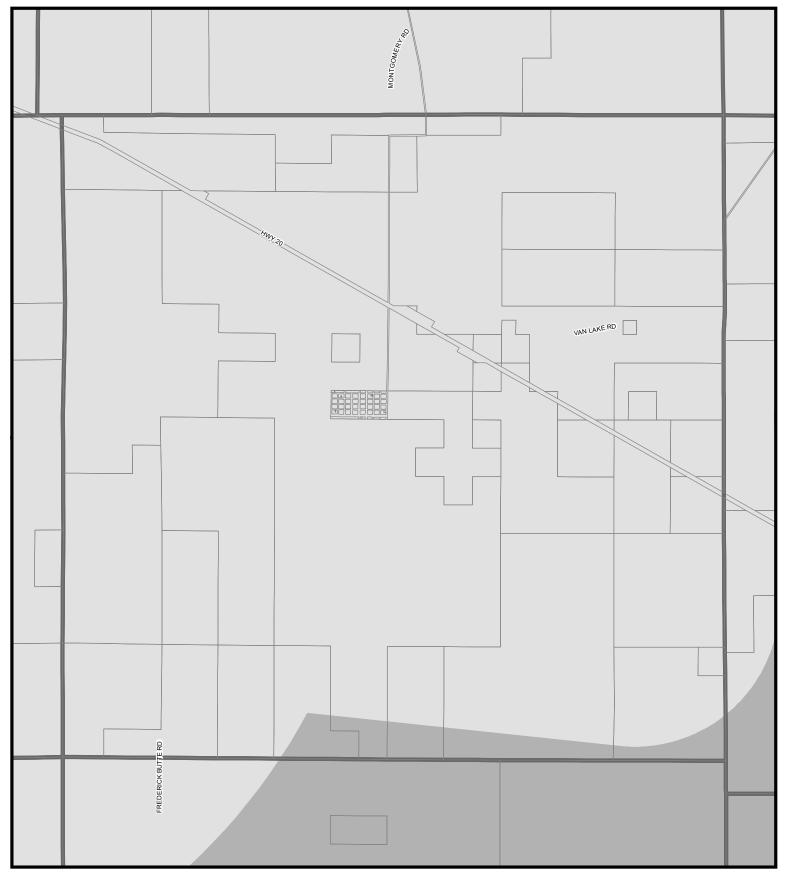
Map 14 of 24

Legend Unincorporated Community Sage Grouse Map Index Core Low-Density



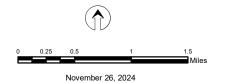


DISCLAMER:
The information on this map was derived from digital databases on Deschules County's GLIS
Care was taken in the creation of this map, but it is grouided "as is". Deschules County
cannot accept any responsibility for errors, cunissions, or positional accuracy in the digital
data or the underlying records. There are no warranties, express or implied, including the
warranty of mechanisability or fitness for a particular purpose, accompanying his product.



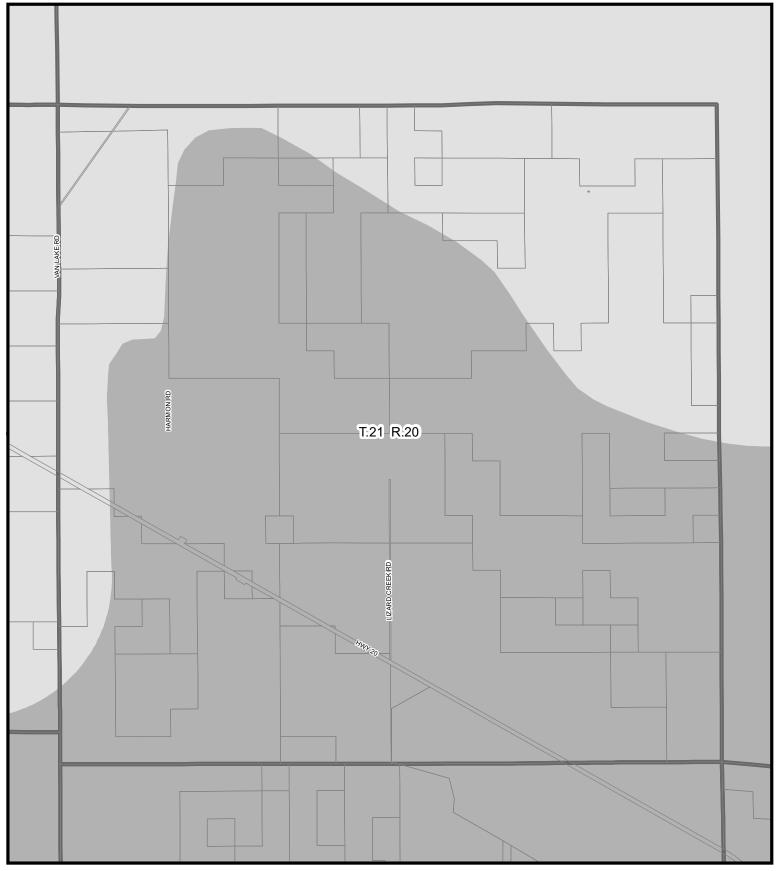
Map 15 of 24

Legend Unincorporated Community Sage Grouse Map Index Core Low-Density



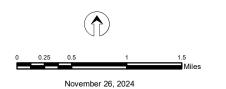


DISCLAMER:
The information on this map was derived from digital databases on Deschutes County's GLI
Care was taken in the creation of this map, but it is grouided "as is". Deschutes County
cannot accept any responsibility for errors, omissions, or positional accuracy in the digital
data or the underlying records. There are no warrantee, oppress or implied, including the
warranty of mechanisability or fitness for a particular purpose, accompanying his product.



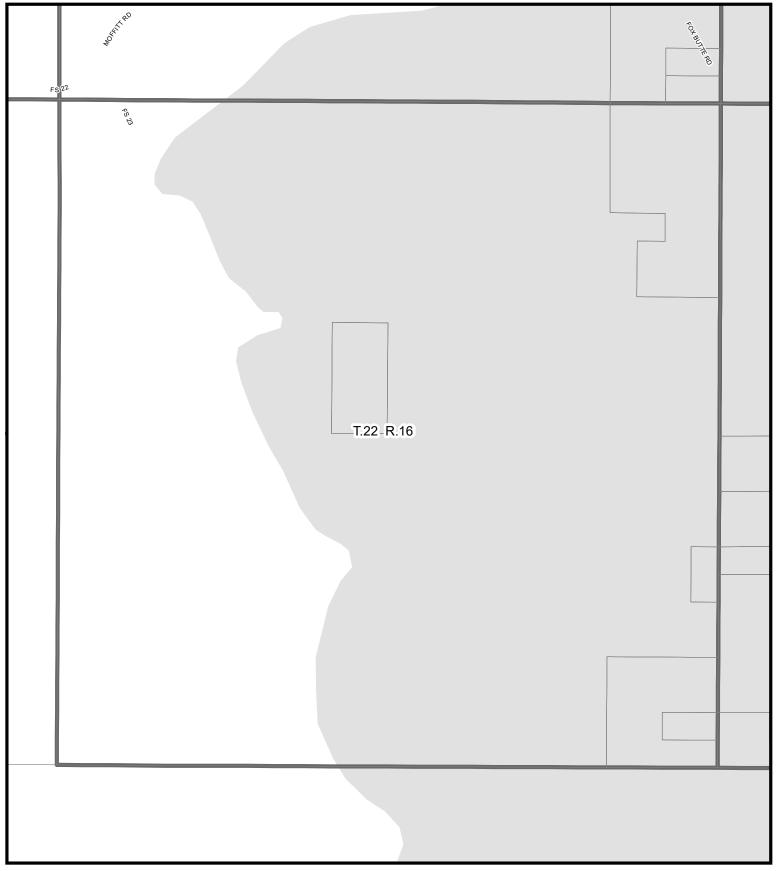
Map 16 of 24

Unincorporated Community Sage Grouse Map Index Core Low-Density



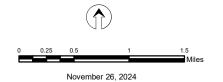


DISCLA MINER:
The information on his may are derived from digital disblases on Describes County's GL
Care was bleen in the creation of this map, but it is prodeed "as is." Described County
and a second of the county of the county of the county of the county of the county
and that or the underlying records. There are no warranties, express or implied, including the
warranty of merchantability or fiftees for a particular purpose, accompanying this product.
However, notification of any enersy will be appreciated.



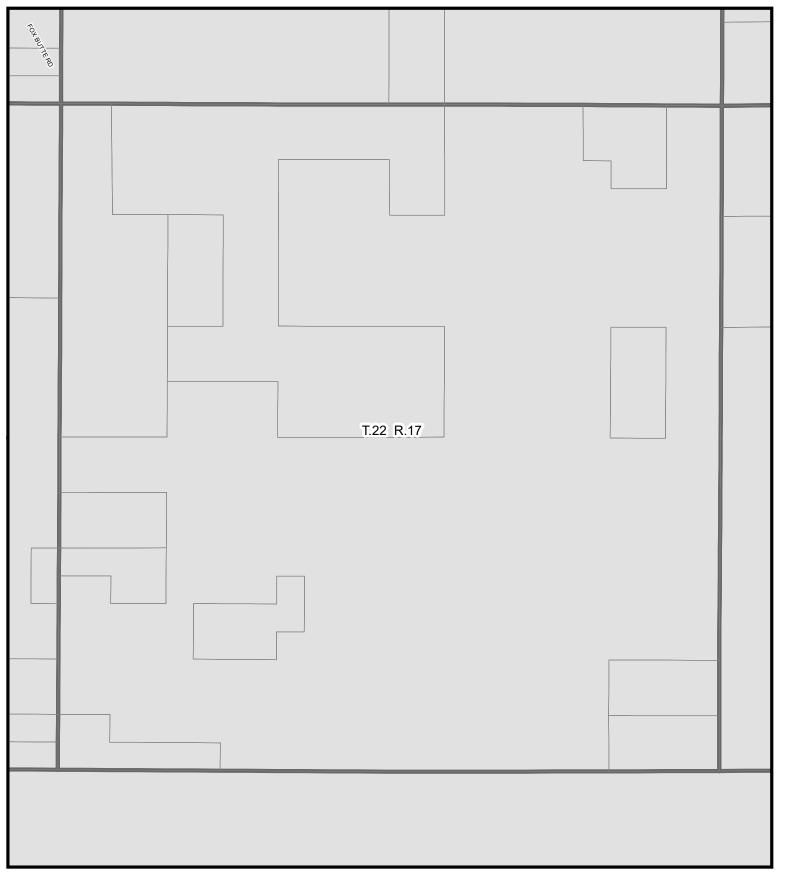
Map 17 of 24



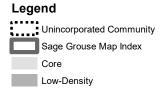


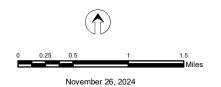


DISCLAMER:
The information on this map was derived from digital databases on Deschutes County's G.I.S.
Care was taken in the creation of this map, but it is growled "as is". Deschutes County,
cannot accept any responsibility for errors, cunissions, or positional accuracy in the digital
data or the underlying records. There are no warrantee, express or implied, including the
warranty of mechanicability or fitness for a particular purpose, accompanying his product.



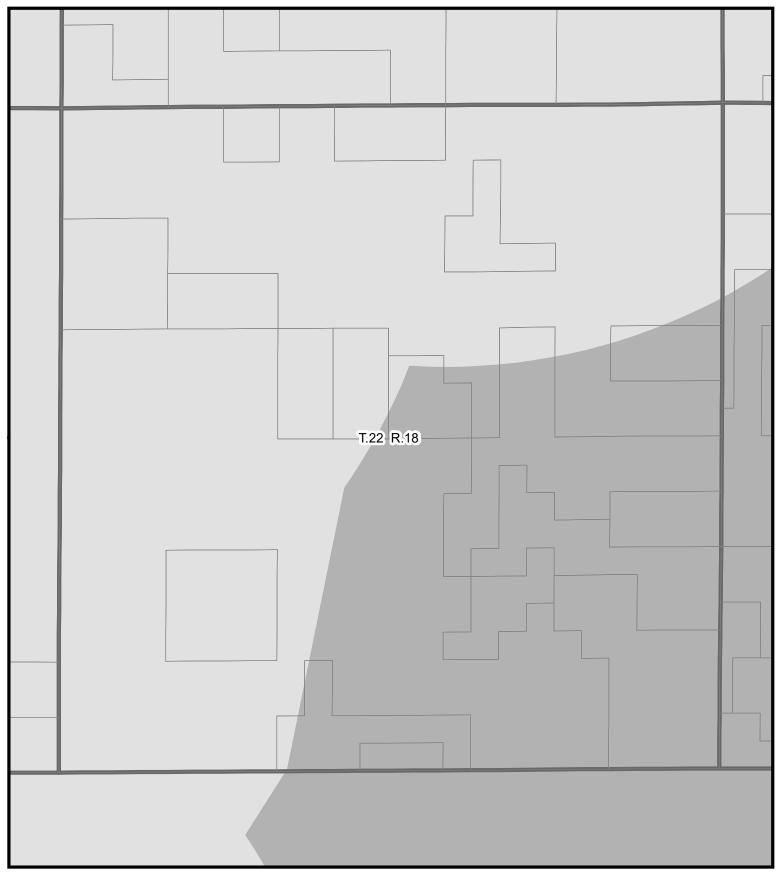
Map 18 of 24



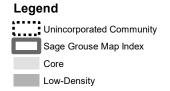


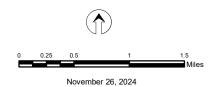


DISCLA MINER:
The information on his may was derived from digital disblasses on Describes County's GL
Care was bleen in the creation of this map, but it is produced "as is." Described County
and a subject of the county of the county of the county of the county of the county
and that or the underlying records. There are no warranties, express or implied, including the
warranty of merchantability or fiftness for a particular purpose, accompanying this product.
However, notification of any enersy will be appreciated.



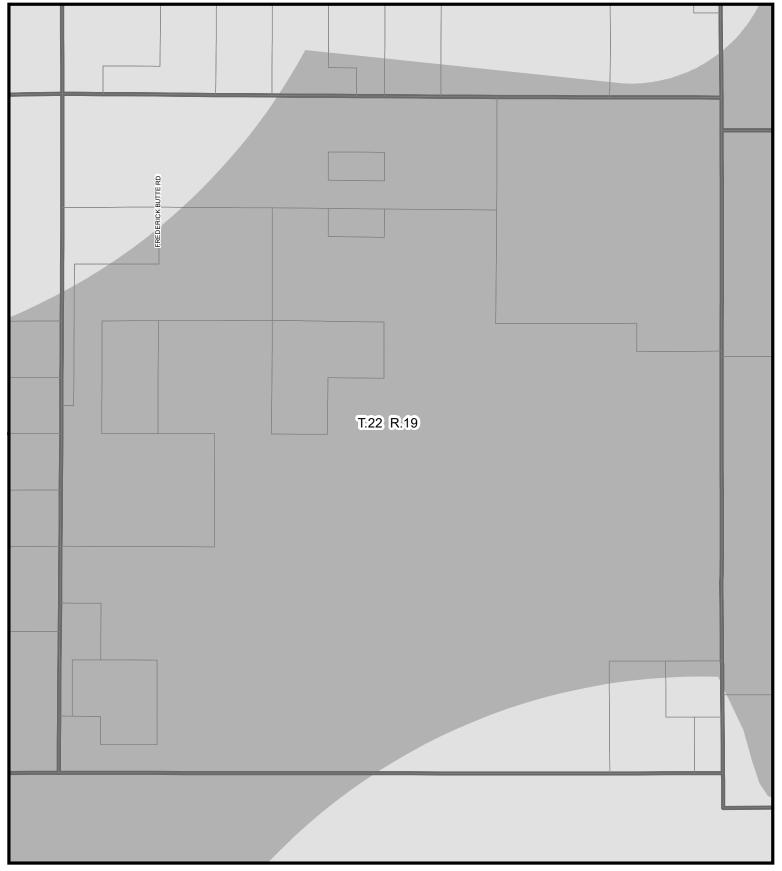
Map 19 of 24





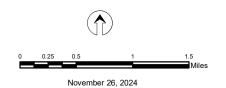


DISCLAMER:
The information on this map was derived from digital databases on Deschules County's GLIS
Care was taken in the creation of this map, but it is grouided "as is". Deschules County
cannot accept any responsibility for errors, cunissions, or positional accuracy in the digital
data or the underlying records. There are no warranties, express or implied, including the
warranty of mechanisability or fitness for a particular purpose, accompanying his product.



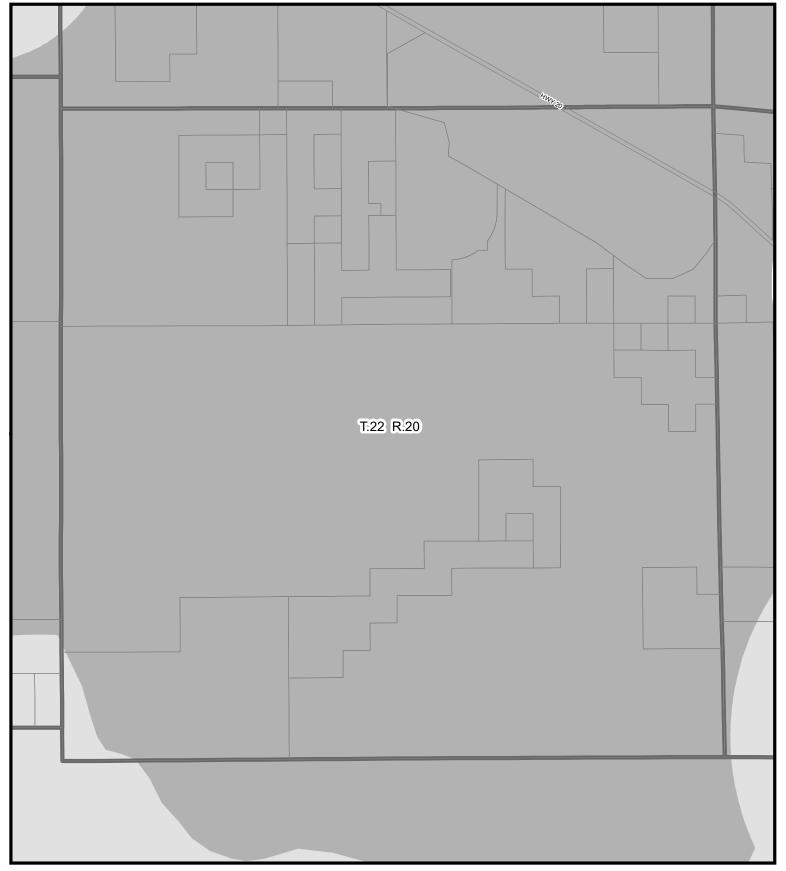
Map 20 of 24

Unincorporated Community Sage Grouse Map Index Core Low-Density



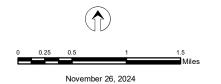


DISCALMER:
The information on this map was derived from digital databases on Deschules County's GLI
Care was laben in the creation of this map, but it is provided "as is". Deschules County
Care was laben in the creation of this map, but it is provided "as is". Deschules County
care was a contract of the county of the count



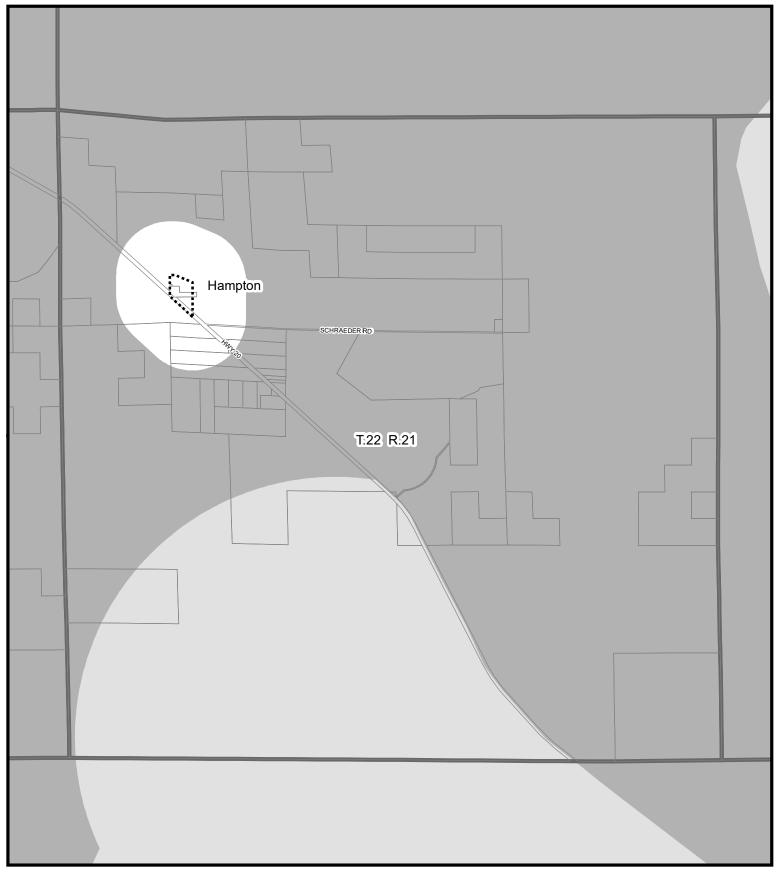
Map 21 of 24

Unincorporated Community Sage Grouse Map Index Core Low-Density

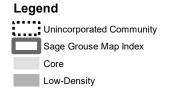


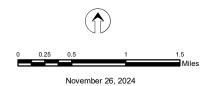


DISCLAMER:
The information on this map was derived from digital databases on Deschutes County's GLI
Care was taken in the creation of this map, but it is growled "as is". Deschutes County
cannot accept any responsibility for errors, omissions, or positional accuracy in the digital
data or the underlying records. There are no warranties, express or implied, including the
warranty of mechanishility or fitness of a paticular purpose, accompanying his product.



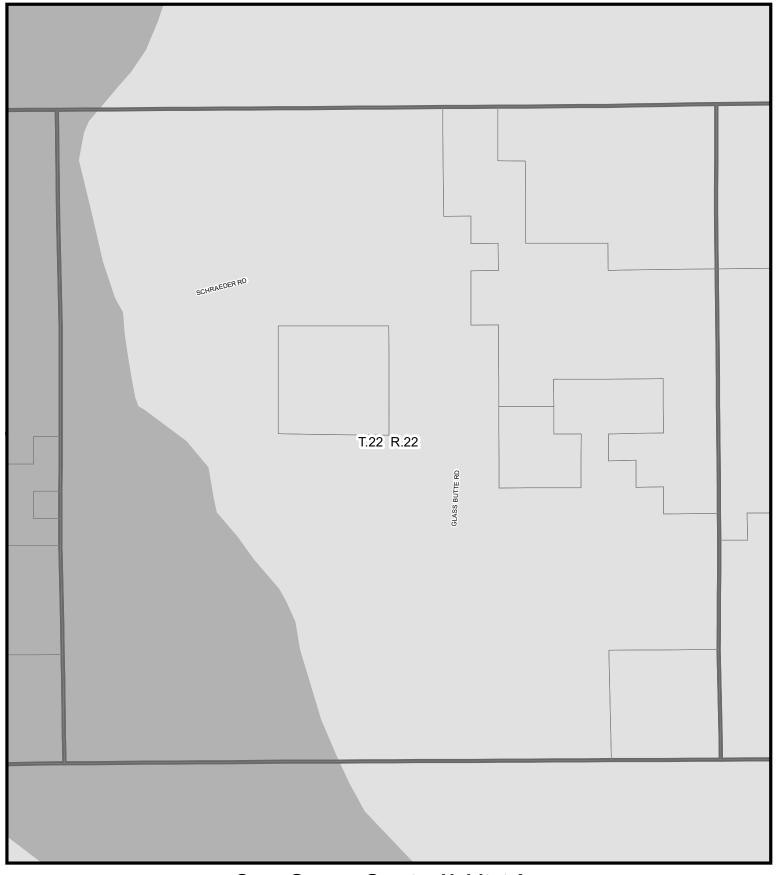
Map 22 of 24





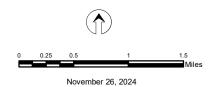


DISCLAMER:
The information on this map was derived from digital databases on Deschutes County's G.I.S.
Care was taken in the creation of this map, but it is growled "as is". Deschutes County,
cannot accept any responsibility for errors, cunissions, or positional accuracy in the digital
data or the underlying records. There are no warrantee, express or implied, including the
warranty of mechanicability or fitness for a particular purpose, accompanying his product.



Map 23 of 24

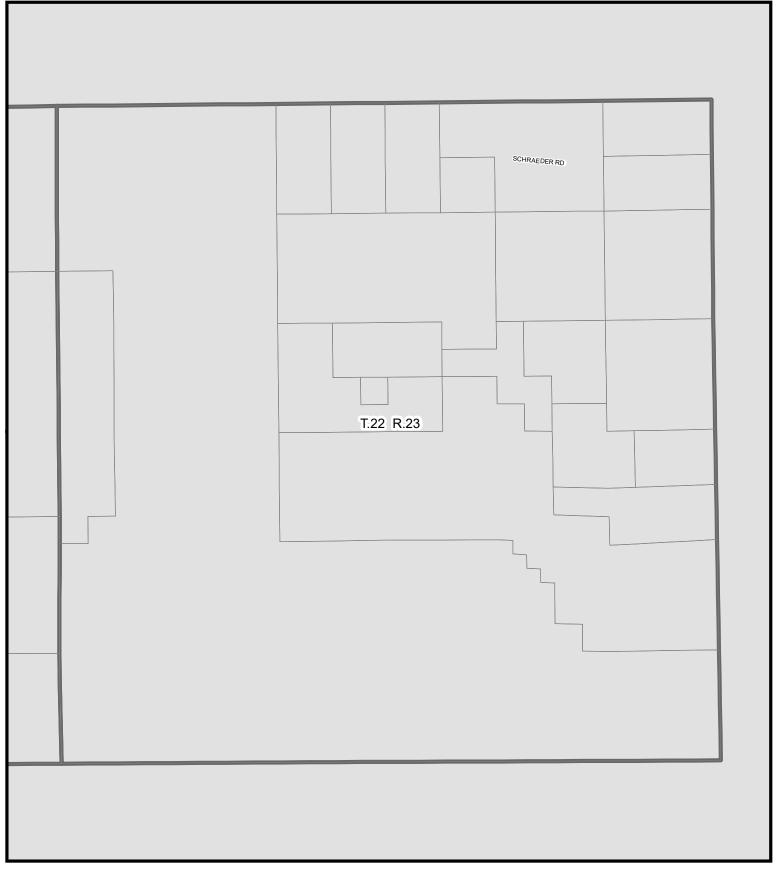
Legend Unincorporated Community Sage Grouse Map Index Core Low-Density





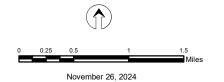
DISCLAMMEN.

The information in his map was derived from digital databases on Deschules County's CLI. The information in his map was derived from digital databases on Deschules County's CLI and the creation of this map, but it is provided "as is". Deschules County of the county of mechanitability or fitness for a particular purpose, accompanying his product. However, notification of any eners will be appreciated.



Map 24 of 24







DISCLAMER:
The information on this map was derived from digital databases on Deschutes County's GLI
Care was taken in the creation of this map, but it is grouided "as is". Deschutes County
cannot accept any responsibility for errors, omissions, or positional accuracy in the digital
data or the underlying records. There are no warrantee, oppress or implied, including the
warranty of mechanisability or fitness for a particular purpose, accompanying his product.