## McDonald Block


Local Landmark Nomination

Photographic Packet

2024







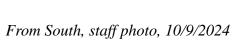
From ESE, staff photo, 10/9/2024


From East, staff photo, 10/9/2024

McDonald Block Building, 25 1<sup>st</sup> Avenue West Dickinson, ND

From ENE, staff photo, 10/9/2024







From ESE, staff photo, 10/9/2024

McDonald Block Building, 25 1<sup>st</sup> Avenue West Dickinson, ND



From West, staff photo, 10/9/2024





Front (east) Façade views showing ornamental brick detail, August 2024, Google Maps view.



McDonald Block Building, 25 1<sup>st</sup> Avenue West Dickinson, ND

Alley (south) Façade view of ornamental brick detail, August 2024, Google Maps view. McDonald Block Building, 25 1st Avenue West Dickinson, ND



McDonald Block alleyway looking east. Staff photo, 10/9/204.



McDonald Block Building, 1983, view from west showing later addition, c.1927-63(?) Note Baker Boy signage

Source: North Dakota Cultural Resource Survey Site Form, 32-SK00259 View from Southwest, Roll #2, Frame #8-A, Field Code CRMDI 2 6





McDonald Block Building, 1983 Source: North Dakota Cultural Resource Survey Site Form, 32-SK00259 Left: View from East, Roll #2, Frame #6-A, Field Code CRMDI 2 6 Above: View from Southeast, Roll #2, Frame #7-A, Field Code CRMDI 2 6



Undated distant view of McDonald Block, west side of Barnes Street (1st Avenue East). Postcard view copied by Horstman. Source: Joachim Regional Museum, Dickinson Museum Center, 2018.001.177.



Muir Grocery Block, east side of Barnes Street (1st Avenue East), built 1901, postcard view. 'Twin' to McDonald Block, architect - A.L. Flegel, Racine, Wisconsin. Source: Joachim Regional Museum, Dickinson Museum Center, 2018.001.160.