

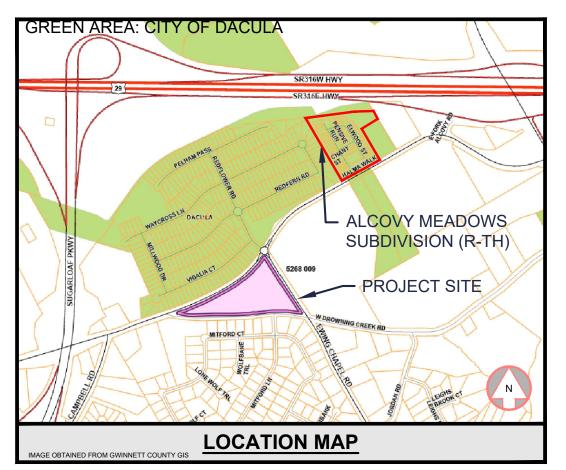
REZONING/ CHANGE OF CONDITIONS/ SPECIAL USE PERMIT APPLICATION

AN APPLICATION TO AMEND THE OFFICIAL ZONING MAP OF THE CITY OF DACULA, GEORGIA.

(Please Type or Print using BLACK INK)

APPLICANT *	PROPERTY OWNER *
NAME LOCAL LAND CO LLC	NAME Kouneth W. Edwards SR + There
ADDRESS 3630 Peachtree Rel.	ADDRESS 2636 Jersey Socral Crake ed Ed
CITY Atlanta	CITY Socral Cricle
STATE 6A. ZIP 36326	STATE 6A. ZIP 30025
PHONE 404)831-2864 FAX	PHONE 776) 714-4300 FAX
PPLICANT IS THE: COM	NTACT PERSON Brandon Woods
OWNER'S AGENT COM	MPANY NAME Local Land Co
□ PROPERTY OWNER ADI	DRESS 3630 Peachtree Rd.
CONTRACT PURCHASER	
Include any person having a property interest PHC	NE 404 831-2804 FAX
and/or a financial interest in any business entity having property interest (use additional sheets if necessary).	AIL bwoods@cocallandga.com
PRESENT ZONING DISTRICT(S) RA260 LAND LOT(S) 268 PARCEL # 5-268.609 PROPOSED DEVELOPMENT OR SPECIAL USEREQUE HOWAKOME COMMONTHY.	DISTRICT(S)ACREAGE _8-808
RESIDENTIAL DEVELOPMENT:	NON-RESIDENTIAL DEVELOPMENT:
NO. OF LOTS/DWELLINGS UNITS 54	NO. OF BUILDINGS/LOTS
OWELLING UNIT SIDE (SQ. FT.) 297, 206	TOTAL GROSS SQ. FEET
LETTER OF INTENT & LEGA	L DESCRIPTION OF PROPERTY
	TENT" EXPLAINING WHAT IS PROPOSED and OF PROPERTY TO BE AMENDED * * *
	CASE NUMBER





	SITE SUM	MARY
SITE A	REA	
	SITE AREA:	8.82 ACR
	TOTAL NUMBER OF UNITS:	54 UNI
	MAXIMUM DENSITY:	8 UNITS PER AC
	PROPOSED DENSITY:	6.01 UNITS PER AC
ZONIN	G CLASSIFICATION	
	EXISTING JURISDICTION:	GWINNETT COUN
	PROPOSED JURISDICTION:	CITY OF DACULA (TO ANNE
	EXISTING ZONING:	RA2
	PROPOSED ZONING:	R-
EXTER	RIOR YARD REQUIREMEN	ITS
	FRONT YARD:	
BUILD	ING SUMMARY	
	MIN. BUILDING AREA:	1800 5
	BUILDING DIMENSIONS:	24' X
PARKI	NG SUMMARY	
	REQUIRED PARKING PER UNI	IT: 4 PER UI
	PARKING REQ. (AMENITY):	1 SPACE/ 5 LC
		11 SPAC
		10 SPAC
	PARKING PROV.:	10 SPAC
	PARKING PROV.: STANDARD STALL DIMENSION	

NOTES

1) A 50-FOOT WIDE LANDSCAPED SETBACK SHALL BE PROVIDED BETWEEN ALL BUILDINGS AND INTERIOR DRIVEWAYS / STREETS.

2) A 20-FOOT GRASSED OR LANDSCAPED STRIP SHALL BE PROVIDED BETWEEN ALL BUILDINGS AND INTERIOR DRIVEWAYS / STREETS.

3) ALL PARCEL AND STREET DATA OBTAINED FROM GWINNETT COUNTY GIS.



© 2025 GASKINS + LECRAW, INC. 3475 CORPORATE WAY SUITE A DULUTH, GA 30096 PHONE - 678.546.8100 www.gaskinslecraw.com

PROJECT

2053 ALCOVY RD

LCOVY RD SE, DACULA, GA 30019
T 268, DISTRICT 5, PARCEL 5268 009

SEAL:

PRELIMINARY

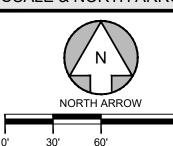
1/2/202

CALL BEFORE YOU DIG

Know what's below.

Call before you dig.

SCALE & NORTH ARROW:



30' 60'

SCALE: 1" = 60'

DESIGN INFO:

 DRAWN BY:
 PDM

 DESIGNED BY:
 PDM

 REVIEWED BY:
 JSW

 JOB #:
 02520103

 DATE:
 01/02/2025

CONCEPT PLAN

EX1

This document, together with the concepts and designs presented herein, as an instrument of service, is intended only for the specific purpose and client for which it was prepared. Reuse of and improper reliance on this document without written authorization by Gaskins + LeCraw, Inc. shall be without liability to Gaskins + LeCraw, Inc. Copyright Gaskins + LeCraw, Inc., 2025

Local Land Co.

01/08/25

Brandon Woods 3630 Peachtree Road NE Atlanta, GA. 30326 bwoods@locallandga.com 404.831.2804

Hayes Taylor City Planner City of Dacula 442 Harbins Road

Re: Letter of Intent for Zoning Request Project Still Creek/2053 Alcovy Road, Dacula, GA. 30019

Dear Zoning Administrator/Planning Commission,

I am writing to submit this Letter of Intent for the purpose rezoning for the property located at 2053 Alcovy Road, Dacula, GA. 30019, identified by parcel number 5-268-009. I am seeking approval for rezoning from RA200 to RTH in accordance with the applicable zoning laws and regulations of City of Dacula and the County of Gwinnett.

As the city continues to grow, we would like to help and provide the city with more housing stock. With over 9,000 forecasted population growth in 2025, our community will help supply the market with the additional growth and provide Fifty-Four (54) additional residential units.

We believe that the proposed change aligns with the city's 2050 comprehensive plan, specifically for the Dacula South and South Alcovy character area. This undeveloped tract would continue the existing character of single-family residential.

Enclosed you will find our concept site plan along with our zoning application with all necessary documents for approval. The open space section would be undisturbed, along with some of the 50' setbacks.

In conclusion, we respectfully request that you review and approve our zoning request to rezone the parcel from RA200 to RTH. We are confident that the proposed project will be beneficial to the community and will meet the requirements of local zoning ordinances. We are available to provide any additional information or clarification you may require and look forward to working with you on this project.


Local Land Co.

Thank you for your time and consideration. We look forward to hearing from you soon.

Sincerely,

Brandon Woods

Brandon Woods Director of Development Local Land Co, LLC



EK 46934P60629

All that tract or percel of land lying and being in Land Lot 268 of the 5th Land District, Owinnett County, Georgia, containing 1.61 acres, and described particularly according to a survey prepared for Lois Vanderford by W. T. Dunahoo & Associates, Inc. dated September 19, 1975, as more particularly described in a certain Quit-Claim Deed dated October 11, 1975, between C. H. Edwards and Willie Ruth Edwards and Virdis Lois Vanderford, recorded in Deed Book 1022, Page 255, Gwinnett County Records, reference to which deed is hereby made for a more particular description of the property conveyed therein.

both

PARCEL NO. 2:

All that tract or percel of land lying and being in Land Lots 268 and 269 of the 5th Land District, Gwinnett County, Georgia, containing 12 acres, as per plat made by McNailly & Patrick, Surveyors, on May 2, 1985, and more particularly described in a certain Warranty Deed dated May 25, 1985, between Carlton H. Edwards and Ken and Theresa Edwards, recorded in Deed Book 3056, Page 240, Gwinnett County Records, reference to which deed is hereby made for a more particular description of the property conveyed therein.



PARCEL NO. 3:

All that tract or parcel of land lying and being in Land Lots 268 and 277, 5th Land District. Gwinnett County, Georgia, being 7.491 acres and shown as Tract #4 on a survey for Roddy Sturdivant, dated September 27, 2004, revised April 12, 2005, prepared by W. Slate Bauknight, Georgia Registered Land Surveyor, and being more particularly described as follows:

TO FIND THE TRUE POINT OF BEGINNING, begin at an iron pin set on the northern right of way of Alcovy Road (80' right of way), said iron pin located North 62" 31' 45" East 318.50 feet from a PK nail set at the centerline intersection of Alcovy Road and West Drowning Creek Road; thence along the northern right of way of Alcovy Road a curve having an arc distance of 211.23 feet, a radius of 3369.11 feet, being subtended by a chord bearing and distance of North 66° 13' 55" East 211.19 feet to a point; thence continuing along said right of way a curve having an arc distance of 316.86 feet, a radius of 3369.11 feet, being subtended by a chord bearing and distance of North 61° 44' 30" East 316.75 feet to THE TRUE POINT OF BEGINNING; thence leaving said right of way North 16° 11' 00" West 723.61 feet to a 1½" open top pipe found; thence North 44° 00' 30" East 357.52 feet to a nail set at an axie found; thence South 30° 29' 55" East 459,82 feet to a rebar found; thence North 60° 30' 10" East 397.15 feet to a reber found; thence South 50° 11' 15" West 43.50 feet to a rebar found; thence South 48° 54' 15" West 100.90 feet to a rebar found; thence South 23° 20'15" West 141.50 feet to a rebar found on the northern right of way of Alcovy Road; thence along said right of way a curve baving an arc distance of 74.73 feet, a radius of 2904.79 feet, being subtended by a chord bearing and distance of South 32" 06' 15" West 74.73 feet to a point; thence continuing along said right of way South 31° 25' 00" West 84.11 feet to an iron pin found; thence continuing along said right of way South 32" 06' 45" West \$15.22 feet to a point; thence continuing along said right of way a curve having an arc distance of 434.58 feet, a radius of 1077.81 feet, being subtended by a chord bearing and distance of South 46° 57' 00" West 431.64 feet to the TRUE POINT OF BEGINNING.



PARCEL NO. 4:

All that tract or parcel of land lying and being in Land Lot 268, 5th Land District, Gwinnett County, Georgia, being 9.879 acres and shown as Tract #3 on a survey for Roddy Stardivant, dated September 27, 2004, revised April 12, 2005, prepared by W. Slate Bauknight, Georgia Registered Land Surveyor, and being more particularly described as follows:

TO FIND THE TRUE POINT OF BEGINNING, begin at an iron pin set on the northern right of way of Alcovy Road (80° right of way), said iron pin located North 62° 31° 45° East 318.50 feet from a PK nail set at the centerline intersection of Alcovy Road and West Drowning Creek Road; thence along the northern right of way of Alcovy Road a curve having an are distance of 211.23 feet, a radius of 3369.11 feet, being subtended by a chord bearing and distance of North 66° 13° 55° East 211.19 feet to a point and the TRUE POINT OF BEGINNING; thence leaving said right of way North 36° 09° 15° West 1096.07 feet to a 1-1/2" open top pipe found; thence North 80° 10° 25° East 198.11 feet to a 1½" open top pipe found; thence South 81° 06' 05° East 113.33 feet to a 1½" open top pipe found; thence South 80° 10° 25° Cast 198.11 feet to a 1½" open top pipe found; thence South 16° 11° 00° East 723.61 feet to a point on the northern right of way of Alcovy Road; thence South 16° 11° 00° East 723.61 feet to a point on the northern right of way of Alcovy Road; thence along said right of way a curve having an are distance of 316.86 feet, a radius of 3369.11 feet, being subtended by a chord bearing and distance of South 61° 44° 30° West 316.75 feet to the TRUE POINT OF



BK 46934PG 0638

BEGINNING.

PARCEL NO. 5:

All that tract or purcel of land lying and being situate in Land Lot 268 of the 5th Land District, Gwinnett County, Georgia, containing 6.0 acres, more or less, and being designated as Tract No. 2 on a certain plat of survey for Roddy Sturdivant by Bauknight & Associates, Inc., W. Slate Bauknight RLS No. 2534, dated September 27, 2004, revised April 12, 2005, reference to which plat is hereby made and incorporated herein and being more particularly described as follows:

COMMENCE at a point located at the intersection of the centerlines of Alcovy Road and West Drowning Creek Road and from said point North 62 degrees 31 minutes 45 seconds East a distance of 318.50 feet to a point located on the northerly right of way of Alcovy Road (80 foot R/W), which point is the TRUE POINT OF BEGINNING, and from said TRUE POINT OF BEGINNING North 29 degrees 08 minutes 35 seconds West a distance of 516.22 feet to a 1" open top pipe found; thence North 73 degrees 47 minutes 40 seconds West a distance of 400.12 feet to a 1" aquare bar found; thence North 01 degree 07 minutes 45 seconds East a distance of 457.31 feet to a point; thence South 74 degrees 00 minutes 55 seconds East a distance of 180.22 feet to a ½" open top pipe found; thence South 36 degrees 09 minutes 15 seconds East a distance of 1096.07 feet to a point located on the northerly right of way of Alcovy Road; thence along a curve having the following coordinates: Chord. South 63 degrees 32 minutes 15 seconds West a distance of 200.00 feet; (are: 211.23 feet and rad: 3369.11 feet) to a point which is the TRUE POINT OF BEGINNING.

[Note: The above referenced description includes a portion of a certain 12 acre tract previously conveyed to Grantees by Carlton II. Edwards by virtue of a Warranty Deed dated May 25, 1985, recorded in Deed Book 3056, Page 240, Gwinnett County, Records.]

hcy

Abutting property to 2053 Alcovy Road



ADJOINING PROPERTY OWNER(S) RECORD NOTIFICATION

DATE:	10/9/24 H3701d Peachtree
TO:	Sent by First Class Mail and Certified Mail - Return Receipt Requested)
FROM:	Branda Woods with Local Land Co.
RE:	Proposed Annexation Case # CD-AA
	Proposed Rezoning Case # CD-RZ
	Property Location: 5th District, Land Lot Parcel 5-268-609
LOCATION	WADDRESS: 2053 Alcovy au Road, pacula, 6A. 30019
	eby notified that an application for annexation and a zoning change from $\frac{PA200}{PADD}$ has been to the City of Dacula.
The propose	ed annexation/rezoning is contiguous to your property.
The PLANN	VING COMMISSION Public Hearing/Meeting will be held at the Dacula City Hall, 442 Harbins
Rd., Dacula	, Georgia onat 6:30 P. M. in the Council Chambers.
	COUNCIL Public Hearing/Meeting will be held at the Dacula City Hall, 442 Harbins Rd.,
Dacuia, Geo	orgia on at 7:00 P. M. in the Council Chambers. (date)
If you have	any comments or concerns concerning this matter, please plan to attend the public hearings.
Thank you.	

ADJOINING PROPERTY OWNER(S) RECORD NOTIFICATION

DATE:	10/9/24
TO:	Sommerwind Community: 1465 Worthside Dr. NW, Ste. 12 (Sent by First Class Mail and Certified Mail - Return Receipt Requested) Atlanta, &A
FROM:	Brandon Woods with Local Land Co.
RE:	Proposed Annexation Case # CD-AA
	Proposed Rezoning Case # CD-RZ-
	Property Location: 5th District, Land Lot Parcel _ 5-268-009
LOCATION	WADDRESS: 2053 ALCONY ROAD, Dacola, GA. 30019
	eby notified that an application for annexation and a zoning change from $RR200$ has been to the City of Dacula.
submitted to	The City of Dacuia.
The propose	ed annexation/rezoning is contiguous to your property.
The PLANN	NING COMMISSION Public Hearing/Meeting will be held at the Dacula City Hall, 442 Harbins
Rd., Dacula	, Georgia onat 6:30 P. M. in the Council Chambers.
	(date)
The CITY	COUNCIL Public Hearing/Meeting will be held at the Dacula City Hall, 442 Harbins Rd.,
Dacula, Geo	orgia on at 7:00 P. M. in the Council Chambers.
	(date)
If you have	any comments or concerns concerning this matter, please plan to attend the public hearings.
Thank you.	

ADJOINING PROPERTY OWNER(S) RECORD NOTIFICATION

DATE:	10/9/24		
TO:	Wolf Creek HOA: 500 Sugar 1 (Sent by First Class Mail and Certified Mail - Return	Mill Rol, 5te. 200 n Receipt Requested)	BB Atlanto GA-3035
FROM:	Brander Woods Local Land Co.	ē.	
RE:	Proposed Annexation Case # CD-AA	U WEET	
	Proposed Rezoning Case # CD-RZ	-333	
	Property Location: 5th District, Land Lot	Parcel	
LOCATION	ADDRESS: 2053 ALCONY Rd. Dawie	a,6A.30019	
	by notified that an application for annexation and a zone to 2-TH the City of Dacula.		
The proposed	l annexation/rezoning is contiguous to your property.		
The PLANNI	NG COMMISSION Public Hearing/Meeting will be he	eld at the Dacula City H	all, 442 Harbins
Rd., Dacula,	Georgia onat 6:30 P. M. inat 6:30	n the Council Chamber	rs.
The CITY C	OUNCIL Public Hearing/Meeting will be held at the	Dacula City Hall, 44	2 Harbins Rd.,
Dacula, Geor	gia on at 7:00 P. M.	in the Council Chambe	rs.
	(date)		
If you have as	ny comments or concerns concerning this matter, pleas	se plan to attend the pu	blic hearings.
Thank you.			

CONFLICT OF INTEREST CERTIFICATION

The undersigned, making application for rezoning/SUP, has complied with the Official Code of Georgia, Section 36-67A-1, et. seq, <u>Conflict of Interest in Zoning Actions</u> and has submitted or attached the required information on the forms provided.

Signature of Applicant Souls	Date 11/20/24
Signature of Applicant Bould Type or Print Name/Title Braude Wood 5 Dri	recter
Signature of Applicant' Attorney	Date
Type or Print Name/Title	
Notaty Public (Notaty Public DEC STILL PUBLIC PUBL	Date 11/20/24
Official Use Only	
DATE RECEIVED ZONING CASE NUMBER	
RECEIVED BY	

APPLICANT CERTIFICATION

The undersigned is authorized to make this application and is aware that if an application is denied, no application or re-application affecting the same property shall be acted upon within twelve (12) months from the date of last action unless waived by the City. PROPERTY OWNER CERTIFICATION The undersigned, or as attached, is the record owner of the property considered in this application and is aware that if an application is denied, no application or re-application affecting the same land shall be acted upon within twelve (12) months from the date of last action unless waived by the City. FOR ADMINISTRATIVE USE ONLY DATE RECEIVED RECEIVED BY FEE LAND LOT_____DISTRICT____PARCEL #____HEARING DATE____ _____ ACTION TAKEN _____ DATE SIGNATURE

STIPULATIONS



5098 72	U.S. Postal Service™ CERTIFIED MAIL® REC Domestic Mail Only For delivery information, visit our website	
5270 2282	Certified Mall Fee \$ Extra Services & Fees (check box, add fee as appropriate) Return Receipt (hardcopy) Return Receipt (electronic) Certified Mail Restricted Delivery Adult Signature Required Postage	Postmark Here
9589 0710	Sent TO Guinnet County Bo Street and Apri. No., or PO Box No.	2.4

6	omestic Mail (or delivery infor	mation, visit our	website at v	ww.usps.com*.
-5	OF	FICI	AI	USE
Cert	fied Mail Fee			The same of the sa
Tu Extr	Services & Fees (cr	neck box, add fee as app	propriete)	
	etum Receipt (sectroni	y) \$ (c) \$		Postmark
~ "	ertified Mail Restricted duit Signature Required	Defivery \$		Here
Post	dutt Signature Restricte	d Delivery \$		
S S				
	Postage and Fees			
Sent	To Cu na mada n	wind C. I	14.6.0	
CO Stree	and Apt. No., or A	wind Sub	OIDIAL D	9
LC) (2/6);	650 Rud	Tlower b	009	
Oity,		L GA 30	0	
Der	Dacula		STREET, SQUARE, SQUARE	
U	S. Postal S	y 2023 PSN 7830-02-0 Service™	00-9047 See	
U C Do	S. Postal S ERTIFIE[mestic Mail O	, 2023 PSN FSN-U2 0 Service™ D MAIL® F ruly	RECEIF	PΤ
U C Do	S. Postal S ERTIFIE[mestic Mail O	, 2023 ÞSN 7830-02.0 Service™ D MAIL® F	RECEIF	PΤ
U C DO	S. Postal S ERTIFIE[mestic Mail O	, 2023 PSN FSN-U2 0 Service™ D MAIL® F ruly	RECEIF	PΤ
	S. Postal SERTIFIE Comments of Mail Fee	Service™ D MAIL® Finly ation, visit our w	RECEIF	PΤ
U C Do	S. Postal SERTIFIE Mestic Mail Of delivery information Mail Fee	Service™ D MAIL® Finity ation, visit our w	RECEIF	PΤ
U C Do	S. Postal SERTIFIE mestic Mail Of delivery information d Mail Fee ervices & Fees (chec mm Racelpt (hardcopy) mn Racelpt (leactronic)	Service MAIL® Following Service MAIL® Follows at the service MAIL® Follows	RECEIF	PT W.usps.com* Postmark
U C Do For Continue S S S Extra S C Continue S C Continue S C Continue S C C C C C C C C C C C C C C C C C C	S. Postal SERTIFIE mestic Mail Or delivery inform d Mail Fee ervices & Fees (chectronic) filled Mail Restricted Del thispnature Required	Service [™] D MAIL® Finity ation, visit our was bax, and fee as appro	RECEIF	PT www.usps.com?
U C Do Cortification of the Co	S. Postal SERTIFIE mestic Mail Or delivery information d Mail Fee ervices & Fees (checum Receipt (hardcopy) an Receipt (hardcopy) field Mail Restricted or t Signature Required t Signature Restricted or	Service [™] D MAIL® Finity ation, visit our was bax, and fee as appro	RECEIF	PT W.usps.com* Postmark
U C Do	S. Postal SERTIFIE Mestic Mail Of delivery information of the services & Fees (chec mr Receipt (hardcopy) mr Receipt (leactronic) filled Mail Restricted Del t Signature Required t Signature Restricted Del control	Service [™] D MAIL® Finity ation, visit our was bax, and fee as appro	RECEIF	PT W.usps.com* Postmark
For Continue Section S	S. Postal SERTIFIE mestic Mail Or delivery information d Mail Fee ervices & Fees (checum Receipt (hardcopy) an Receipt (hardcopy) field Mail Restricted or t Signature Required t Signature Restricted or	Service [™] D MAIL® Finity ation, visit our was bax, and fee as appro	RECEIF	PT W.usps.com* Postmark
U C C C C C C C C C C C C C C C C C C C	S. Postal SERTIFIED BERTIFIED Mestic Mail Of delivery information d Mail Fee ervices & Fees (chec m Receipt (electronic) filled Mail Restricted Del t Signature Required t Signature Restricted Del setage and Fees Wolf Creen	Service MAIL® Follows at long visit our was selected as approximately at long to the second selected as approximately sele	RECEIF	PT W.usps.com* Postmark
U C C C C C C C C C C C C C C C C C C C	S. Postal SERTIFIE Mestic Mail Of delivery information d Mail Fee ervices & Fees (chec mr Receipt (electronic) filled Mail Restricted Del t Signature Required t Signature Restricted Del services and Fees	Service MAIL® Follows at long visit our was a supprosection of the service of the	RECEIF	PT W.usps.com* Postmark

