SPECIAL USE APPLICATION SYNOPSIS

REQUEST SUMMARY:

Applicant requests a special use permit to construct an apartment behind an office in the same building.

Petition Number(s): SU24-02

APPLICANT INFORMATION AND PROPERTY DESCRIPTION

Applicant:	Josh McWhorter
Representative:	Shane Kemp, Graphite Construction Company
Property Owner:	<u>Same</u>
Property Location:	123 Leake St. Parcel ID C002-0002-061
Access to the Property:	Leake St.

Site Characteristics:

Tract Size: 0.31 +/- ac. District: 4th Section: 3rd LL(S): 483

Ward: 4 Council Member: Calvin Cooley

LAND USE INFORMATION

Current Zoning:	DBD (Downtown Business District)
Proposed Zoning:	No change
Proposed Use:	Apartment behind commercial/ office in same building
Current Zoning of Adjacent P	roperty:
North:	DBD
South:	R-7 (Single Family Residential)
East:	DBD
West:	DBD

The Future Development Map designates the subject property as: DBD

The Future Land Use Map designates the subject property as: Commercial

2. City Department Comments (as of Mon. 1/30/24):

Electric: Takes no exception.

Fibercom: Takes no exception.

Fire: No comment received

Gas: No comment received

Public Works: No comment received.

Water and Sewer: Cartersville Water Department has the following comment:

1. Each individual unit must be served from a separate service. Please contact Terry Jordan at (770)-607-6294 for water and sewer fees.

3. Public Comments:

1/24/24: Darla McAfee. Email Inquiry. Application emailed.

4. Special Use Review

Josh McWhorter, applicant, requests the special use permit to construct an apartment behind an office in the same building. In the DBD, a Special Use permit is required for apartments and condominiums, above, below, or behind commercial and office uses in the same building.

Per Sec. 16.4.2, the following are specific Special Use Standards for apartments and condominiums, above, below, or behind commercial and office uses in the same building:

- Minimum square footage of a (1) bedroom apartment- 600sf. 659sf provided.
- Minimum parking spaces for the apartment- Two (2) Required. Two (2) provided.
- Minimum parking spaces for the Office space,1441sf- Five (5) spaces required (3 spaces/ 1000sf). Min. six (6) spaces provided between 123 Leake St and 162 W. Main St. See parking agreement for 162 W. Main St.

All requirements can be met.

5. Zoning Ordinance Findings

Please review the following findings, as stated in the Zoning Ordinance, which are to be utilized in determining justification for approval or denial of special use request(s).

Sec. 9.4. downtown Business District

See attached.

B) Article XVI. Special Uses

Sec. 16.1. Scope and intent.

- A. This article specifies uses which are not classified as permitted uses as a matter of right in zoning districts, and are therefore only allowed through the approval of a Special use. The standards which apply to each use are enumerated and must be met in order for an application to be granted.
- B. In granting a Special use, conditions may be attached as are deemed necessary in the particular case for the protection or benefit of neighbors in order to assimilate the proposed development or use into the neighborhood with minimal impact.

Sec. 16.2. Application of regulations and approval.

Uses allowable with a Special use and the minimum standards for such uses are listed in section 16.4 of this article.

Uses in the districts enumerated herein may be authorized by Special use only. The regulations contained in this article shall not apply to any permitted use as a matter of right in any zoning district.

Any use which may be authorized by Special use shall be approved by the Mayor and Council in accordance with section 16.1, scope and intent, provided:

- A. The standards for the Special use as specified herein can be met;
- B. Recommendations have been received from the planning and development staff and other appropriate City departments.
- C. A public hearing has been held in relation to the Special use before the Planning Commission in conformance with the advertising standards outlined in article XXIV of this chapter. The Planning Commission shall make recommendations to the Mayor and Council regarding the application for a Special use; and
- D. A public hearing has been held in relation to the Special use before the Mayor and Council in conformance with the advertising standards outlined in article XXIV of this chapter.

Sec. 16.3. Additional restrictions.

- A. In the interest of the public health, safety and welfare, the Mayor and Council may exercise limited discretion in evaluating the site proposed for a use which requires a Special use. In exercising such discretion pertaining to the subject use, the Mayor and Council may consider the following, which shall be stated in writing by the applicant and submitted to the department of planning and development to initiate an application for a Special Use permit:
 - 1. The effect of the proposed activity on traffic flow along adjoining streets;
 - 2. The availability, number and location of off-street parking;
 - 3. Protective screening;
 - 4. Hours and manner of operation of the proposed use;
 - 5. Outdoor lighting;
 - 6. Ingress and egress to the property; and
 - 7. Compatibility with surrounding land use.
- B. Any use which may be authorized by special use shall comply with all other City regulations, zoning district regulations and other regulations contained herein, and conditions of zoning approval if applicable. Whenever a standard contained in this section is in conflict with another provision of this chapter, the more restrictive provision shall prevail.

6. How General Standards Are Met (Staff response):

Standard #1: The effect of the proposed activity on traffic flow along adjoining streets.

How Standard #1 has / will be met: No negative effect to traffic along Leake St. is anticipated.

Standard #2: The availability, location, and number of off-street parking.

How Standard #2 has / will be met: <u>3-4 spaces are available on site</u>. A parking agreement for (5) spaces has been executed for spaces at 162 W, Main St. See agreement.

Standard #3: Protective screening.

How Standard #3 has / will be met: Not required. Site is developed.

Standard #4: <u>Hours and manner of operation</u>:

How Standard #4 has / will be met: <u>Apartment use is as required.</u> <u>Office use is expected to be</u> <u>normal business hours.</u>

Standard #5: Outdoor lighting

How Standard #5 has / will be met: None required or proposed.

Standard #6: Ingress and egress to the property.

How Standard #6 has / will be met: Leake St.

Standard #7: Compatibility with surrounding land use.

How Standard #7 has / will be met: No compatibility conflicts have been identified.

7. Additional standards from Zoning Ordinance section 16.4 for use applied for and how they are met:

16.4.2. Apartment, above, below, or behind commercial and office uses in the same building.

A. Allowable districts: DBD, M-U, P-D, O-C, and G-C.

B. Standards:

1. The dwelling unit shall comply with all applicable City of Cartersville building and fire codes.

2. Minimum floor area requirements for a dwelling unit shall be the following:

- *3-bedroom:* Nine hundred (900) square feet.
- 2-bedroom: Seven hundred fifty (750) square feet.
- 1-bedroom: Six hundred (600) square feet.
- *Studio/loft (in existing buildings):* Four hundred fifty (450) square feet.

3. Minimum number of parking spaces: Two (2) spaces for each dwelling unit plus three (3) spaces for each one thousand (1,000) square feet of commercial use.

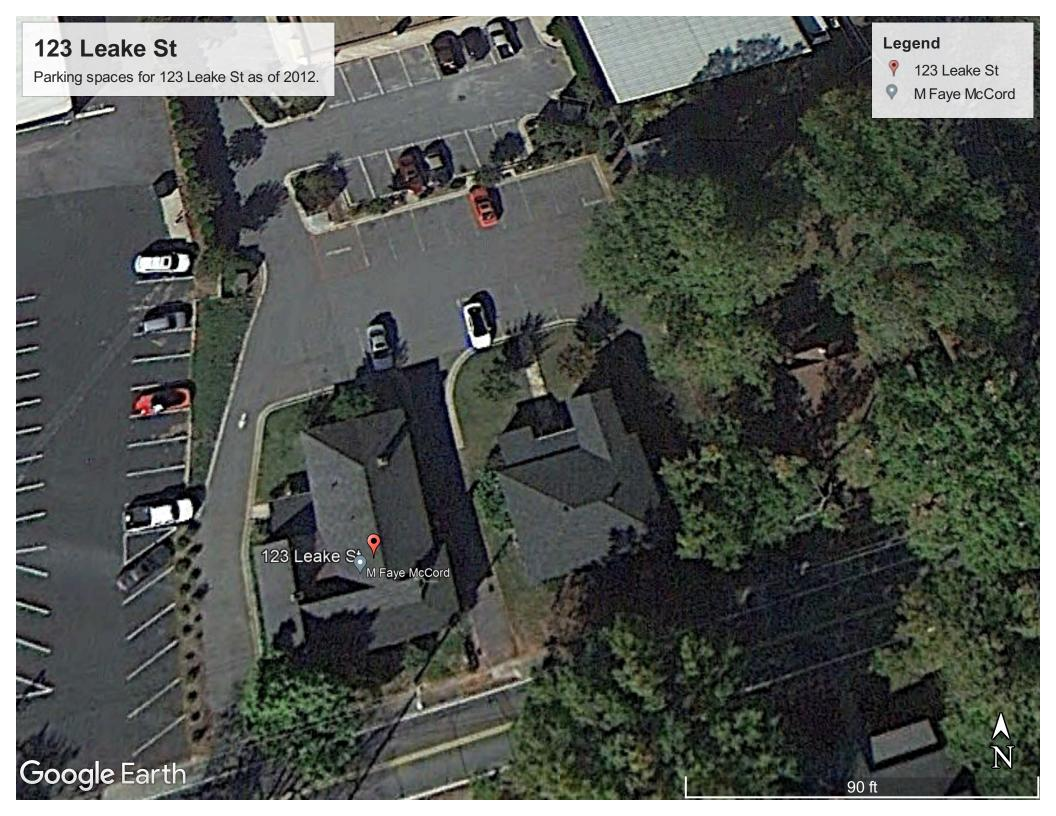
4. Parking lot outdoor lighting shall be directed away and shielded from residential above or behind commercial use and from abutting residential districts or use. Freestanding street lighting fixtures shall have a maximum height of thirty-five (35) feet.

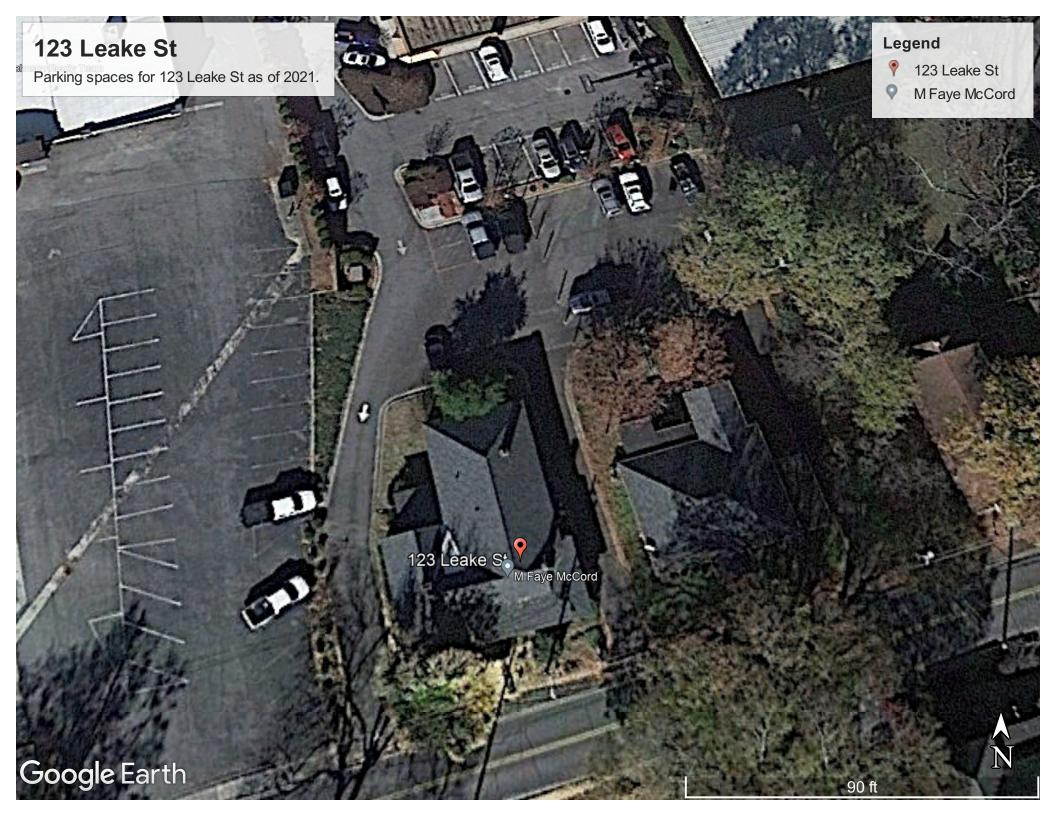
5. Reserved.

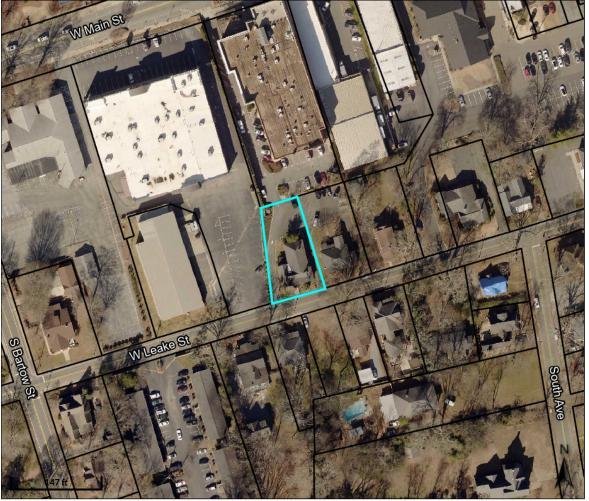
6. Sound-deadening construction materials and techniques should be used and bedrooms should be oriented away from noise sources.

8. Staff Recommendation: Staff does not oppose the application with the following condition:

1) The Special Use Permit is nullified if the building use changes and the apartment is removed.









 Parcel ID
 C002-0002-016

 Sec/Twp/Rng
 n/a

 Property Address
 123 LEAKE ST

 District
 Down

 Brief Tax Description
 LL48

2-016 Alternate ID 32099 Class Commercial ST Acreage 0.31 Downtown Development Authority LL483 LD4 (Note: Not to be used on legal documents) Owner Address MCCORD M FAYE 509 BOATNER AV CARTERSVILLE, GA 30120

Date created: 12/22/2023 Last Data Uploaded: 12/21/2023 9:40:51 PM

Developed by Schneider

City of Cartersville

Case Number:	SU24-02
Date Received:	12-21-23

Public Hearing Dates:	
Planning Commission 2/6 24 1st City Council 2/15 2nd City Council 3/7	
5:30pm 7:00pm 7:00pm	
Applicant Josh MEUhorfer Office Phone (770) 386-0022	
Address 162 W. Main St Sta 303 Mobile/Other Phone	
city <u>Cartersulle</u> State <u>GA</u> Zip <u>30120</u> Email Josh@ McWhortercp. con	
Share Kemp Representative's printed name (if other than applicant) Phone (Rep) (404) 468 - 7663	
Representative's printed name (if other than applicant) Email (Rep) Should Broke By replik construction of	1 2 COLL 11 -
I CAO'III LA	
Representative Signature	
Signed, sealed and delivered in presence	
Representative Signature Signed, sealed and delivered in presence of NOTARL MOTARL Notary Public Notary Public	
L CONTY INT	
* Titleholder Josh Mawhorter, Manager Phone 770) 386-0022 (titleholder's printed name)	
Address Some Address Some	
t of Southission the The	
SignatureSignatureSignatureSignatureSignatureSignatureSignatureSignatureSignatureSignatureSignatureSignatureSignatureSignatureSignatureSignatureSignatureSignatureSignatureSignatureSignatureSignatureSignatureSignatureSignatureSignatureSignatureSignatureSignatureSignatureSignatureSignatureSignatureSignatureSignatureSignatureSignatureSignatureSignatureSignatureSignatureSignatureSignatureSignatureSignatureSignatureSignatureSignatureSignatureSignatureSignatureSignatureSignatureSignatureSignatureSignatureSignatureSignatureSignatureSignatureSignatureSignatureSignatureSignatureSignatureSignatureSignatureSignatureSignatureSignatureSignatureSignatureSignatureSignatureSignatureSignatureSignatureSignatureSignatureSignatureSignatureSignatureSignatureSignatureSignature_Signature_Signature_Signature_Signature_Signature_Signature_Signature_Signature_Signature_Signature_Signature_Signature_Signature_Signature_Signature_Signature_Signature_Signature_Signature_Signature_Signature_Signature_Signature_Signature_Signature_Signature_Signature_Signature_Signature_Signature_Signature_Signature_Signature_Signature_Signature_Signature_Signature_Signature_Signature_Signature_Signature_Signature_Signature_Signature_Signature_Signature_Signature_Signature_Signature_Signature_Signature_Signature_Signature_Signature_Signature_Signature_Signature_Signature_Signature_Signature_Signature_Signature_Signature_Signature_Signature_Signature_SignatureSignature_Signature_Signature_Signature_Signature_Signature_Signature_Signature_Signature_Signature_Signature_Signature_Signature_Signature_Signature_Signature_Signature_Signature_Signature_Signature_Signature_Signature_Signature_Signat	
Signed, sealed, delivered in presence of:	
Notary Public	
MUNTY WIN	
Den has	Ϋ́
Present Zoning District DBD / The Parcel ID No COUZ - 002 - 061	
Acreage <u>.31</u> Land Lot(s) \neq 483 District(s) 4 Section(s) 3	/
Location of Property: 123 Leake Street	\checkmark
(street address, nearest intersections, etc.)	
Reason for Special Use Request: Karther in Real Estate Firm wishes	
to use portion of residence for business use.	
(attach additional statement as necessary)	

* Attach additional notarized signatures as needed on separate application pages.

City of Cartersville * Planning and Development Department * 2nd Floor * 10 N. Public Square Cartersville, GA 30120 * 770-387-5600 * www.cityofcartersville.org

CAMPAIGN DISCLOSURE REPORT FOR ZONING ACTIONS

Pursuant to O.C.G.A. 36-67A-3 any and all applicants to a zoning action must make the following disclosures:

Date of Application: 12/15/23
Date Two Years Prior to Application: 12 15 2
Date Five Years Prior to Application: 12/15/18

1. Has the applicant within the five (5) years preceding the filing of the zoning action made campaign contributions aggregating \$250.00 or more to any of the following:

	YES	NO
Mayor: Matt Santini		
Council Member:		
Ward 1- Kari Hodge		V
Ward 2- Jayce Stepp		V
Ward 3- Cary Roth		
Ward 4- Calvin Cooley	· · · · · · · · · · · · · · · · · · ·	V
Ward 5- Gary Fox		
Ward 6- Taff Wren	<u>+</u>	~
Planning Commission		
Lamar Pendley, Chair		V
Anissa Cooley		V
Fritz Dent		V
Greg Culverhouse		V
Jeffery Ross		V
Stephen Smith		
Travis Popham		

2. If the answer to any of the above is <u>Yes</u>, please indicate below to whom, the dollar amount, date, and description of each campaign contribution, during the past five (5) years.

23 Date Signature **Print Name**

K:\Planning General Info\City Forms & Applications\Forms and Applications\Annexation Rezoning Special Use Variance apps\2024\Special Use application_2024.doc

SPECIAL USE JUSTIFICATION $^{\nu}$

The Mayor and City Council, upon review, may authorize a Special Use which is not classified as a permitted use by right in a zoning district.

Zoning Ordinance section 16.3.A

In the interest of the public health, safety and welfare, the Mayor and Council may exercise limited discretion in evaluating the site which requires a Special use. In exercising such discretion pertaining to the subject use, the Mayor and Council may consider the following, which shall be stated in writing by the applicant and submitted to the department of planning and development to initiate an application for a Special use:

- 1. The effect of the proposed activity on traffic flow along adjoining streets;
- 2. The availability, number and location of off-street parking;
- 3. Protective screening;
- 4. Hours and manner of operation of the proposed use;
- 5. Outdoor lighting,
- 6. Ingress and egress to the property; and
- 7. Compatibility with surrounding land use.

Zoning Ordinance section 16.4 states standards for specific uses – if the use you are applying for has additional standards, these must also be addressed below.

Use applied for:

Standard #1: ______The effect of the proposed activity on traffic flow along adjoining streets.

How Standard #1 has / will be met:

No effect on traffic is anticipated.

Standard #2: ______ The availability, number, and location of off-street parking.

How Standard #2 has / will be met:

operty has (5) five parking spots located hind structure.

Standard #3: Protective screening.

How Standard #3 has / will be met:

No land disturbance will occur during construction or occupation

Standard #4: Hours and manner of operation of the proposed use.

How Standard #4 has / will be met:

Typical 9-5 dice setting. Business operational for r Bhrs. Mon-Fri.

Standard #5: Outdoor lighting.

How Standard #5 has / will be met:

No New exterior lighting proposed. Any existing ext. lights will maintained

Standard #6: Ingress and egress to the property.

How Standard #6 has / will be met:

Wrap around drive way is existing will be utilized. and 12.11

Standard #7: Compatibility with surrounding land use.

How Standard #7 has / will be met:

Business & Residency at 123 Leake St. Will work in conjuction with surrounding businesses.

Additional standards from Zoning Ordinance section 16.4 for use applied for and how they are met:

Signed, Applicant or Representative

12/15/22

Date

K:\Planning General Info\City Forms & Applications\Forms and Applications\Annexation Rezoning Special Use Variance apps\2024\Special Use application_2024.doc

PARKING SPACE RENTAL AGREEMENT

I. **The Parties**. This agreement dated January 2, 2024 is by and between 162 West Main Street Village, LLC with a mailing address of 162 W. Main Street, Suite 303, Cartersville, Georgia, 30120 (Hereinafter known as the 'Lessor') and The McWhorter Group, LLC with a street address of 162 W. Main Street, Suite 303, Cartersville, Georgia, 30120 (Hereinafter known as the 'Lessee') for five (5) parking spaces located at 162 W. Main Street, Suite 303, Cartersville, Georgia, 30120. Other Details: Parking will be in the rear of the building adjacent to and reserved for 123 Leake Street.

II. Term. The tenancy shall be on a fixed term.

This agreement begins on January 2, 2024 and ends on November 30, 2025.

III. **Rent**. The payment of rent by the Lessee to the Lessor shall be due on the first (1st) of every year in the amount of \$250.00 (US Dollars). Payment shall be delivered to the Lessor by the Lessee in the following manner: Rent shall be sent via check to the Lessor's mailing address provided.

IV. **Subletting**. The Lessee is not allowed to sublease (sublet) the space without the direct written consent from the Lessor.

V. Current Registration & Insurance. Lessee may only use the space for vehicles that are up-to-date with all State and local registration. In addition, all vehicles must maintain current with insurance that is legal under the State of registration.

VI. **Maintenance**. Lessee is required to keep the vehicle in good repair and free of hazardous leaks of oils or liquids. No repairs of any type are allowed on the parking space and, if needed, must be towed to a location that allows such activities.

VII. Use of Space & Damage. The use of the space may only be for the parking of a vehicle that is owned/leased by the owner. No storage of personal property may be allowed in the space. Lessor is not liable for any damage done to the vehicle or personal property taken from it. All liability to the vehicle and personal property will be responsibility of the Lessee.

VIII. Governing Law. This agreement shall be governed under the laws in the State of Georgia.

This agreement was signed on January 2, 2024.

Lessor's Signature. 162 West Main Street Village, LLC

Lessee's Signature The McWhorter Group, LL



P.O. Box 1390 • 10 North Public Square • Cartersville, Georgia 30120 Telephone: 770-387-5600 • Fax: 770-387-5605 • www.cityofcartersville.org

Residential Permit Application

NOTICE: THIS FORM MUST BE COMPLETED, SIGNED AND SUBMITTED BEFORE A PERMITMAY BE ISSUED. NO WORK MAY COMMENCE BEFORE THE ISSUANCE OF THE PERMIT *<u>ATTACH SITE PLAN THAT INDICATES LOCATION OF THE STRUCTURE AND SETBACKS*</u> *<u>ORIGINAL SIGNATURE OF GC REQUIRED ON EACH APPLICATION</u>*

SUBDIVISION:		_LOT #
PROJECT ADDRESS: <u>123 Leake Street</u>	Cartersville	<u>30120</u> ZIP
OWNERS NAME: Josh McWhorter		
CONSTRUCTION TYPE: <u>VB</u> VALUATION/CONSTRUCTION COST		
NEW HOME ADDITION REMODEL EXTERIOR X		
# OF STORIES:SPLIT LEVEL:GARAGE:BASEMEN		
Describe work Demolition, Carpet, Paint, Mill-wor	k (Cabinetry) Exterior Paint and Siding	g, Patch & Repair
Contractors Name: Graphite Construction Company	у	
EMAIL: dillonr@graphiteconstructioncompany.com	CELL#_678-80	00-6408
ADDRESS: 102 North Bartow Street	Cartersville	
STATE LICENSE #: GCQA006720 (contractor) EFFECTIVE 7/1/07	CITY BUSINESS LICENSE #:LCC201900.	21P 345
SIGNATURE: Dillon Richoz		NAME OF CI
***THIS MUST BE SIGNED IN FRONT OF PERMIT CL		
	*OFFICAL USE ONLY************************************	***********
SETBACKS		
NOTES		
APPROVAL: ZONNING ADMINISTRATOR	DATE	
APPROVAL: BUILDING INSPECTIONS	DATE	

GRAPHITE

Graphite Construction Compan 162 W. Main Street, Suite 307 Cartersville, Georgia 30120 Phone 770 334 2774 DRAWN BY:

СНС

Leake Street Law Office/Residence

123 Leake Street Cartersville, Georgia 30120

GENERAL NOTES:

THE INFORMATION SHOWN IN THESE DRAWINGS IS BASED ON ACTUAL FIELD MEASUREMENTS AND OTHER INFORMATION OF RECORD. ALL WORK DESCRIBED IN THESE PLANS SHALL BE CONSTRUCTED IN COMPLIANCE WITH THE FOLLOWING CONSTRUCTION CODES.

THE GEORGIA STATE MINIMUM CODES:

INTERNATIONAL BUILDING CODE - 2018 EDITION WITH 2020 GEORGIA STATE AMENDMENTS INTERNATIONAL RESIDENTIAL CODE - 2018 EDITION WITH 2020 GEORGIA STATE AMENDMENTS INTERNATIONAL FIRE CODE - 2018 EDITION (CONTACT STATE FIRE MARSHALL BELOW)

INTERNATIONAL PLUMBING CODE - 2018 EDITION WITH 2020 GEORGIA STATE AMENDMENTS

INTERNATIONAL MECHANICAL CODE - 2018 EDITION WITH 2020 GEORGIA STATE AMENDMENTS

INTERNATIONAL FUEL GAS CODE - 2018 EDITION WITH 2020 GEORGIA STATE AMENDMENTS NFPA NATIONAL ELECTRICAL CODE - 2020 EDITION

INTERNATIONAL ENERGY CONSERVATION CODE - 2015 EDITION WITH 2020 GEORGIA STATE SUPPLEMENTS AND AMENDMENTS

INTERNATIONAL SWIMMING POOL & SPA CODE - 2018 EDITION WITH 2020 GEORGIA STATE AMENDMENTS

FOR INFORMATION AND QUESTIOND REGARDING THE LIFE SAFETY CODE (FPA 101), IFC GEORGIA OR THEGEORGIA ACCESSIBILITY CODE, PLEASE CONTACT THE STATE FIRE MARSHALLS OFFICE

2020 GEORGIA STATE AMENDMENTS HAVE NFPA 101. 2018 EDITION AS GOVERNING LIFE SAFETY COMPONRNTS AND ISSUES FOR STRUCRURES AND TENNANTS.

- 1. ALL MEANS AND METHODS OF CONSTRUCTION SHALL CONFORM TO CODES, LAWS, AND REGULATIONS OF THE AUTHORITY HAVING JURISDICTION, INCLUDING BUT NOT LIMITED TO FLUES, CHIMNEY, FIREPLACE, SMOKE DETECTOR, MASONRY, WOOD CONSTRUCTION, ROOFING, PLUMBING, ELECTRICAL WIRING, EXHAUST FANS, VENTING, MECHANICAL EQUIPMENT, AND DUCTWORK, ETC., AND SUCH CODES, LAWS, AND REGULATIONS SHALL GOVERN OVER ANY CONFLICTING INFORMATION INDICATED ON THE CONSTRUCTION DOCUMENTS.
- 2. THE DESIGNER SHALL NOT BE RESPONSIBLE FOR CONSTRUCTION MEANS, METHODS, TECHNIQUES, SEQUENCES, OR PROCEDURES, OR SAFETY PRECAUTIONS IN CONNECTION WITH THE WORK, FOR ACTS OR OMISSIONS OF THE CONTRACTORS, SUBCONTRACTORS, OR ANY OTHER PERSONS PERFORMING ANY OF THE WORK OR THE FAILURE OF ANY OF THEM TO CARRY OUT THE WORK IN ACCORDANCE WITH THE CONTRACT DOCUMENTS AND / OR IN ACCORDANCE WITH LOCAL CODES, RESTRICTIONS, AND REQUIREMENTS.
- 3. EACH NOTE ON ANY PAGE SHALL BE CONSIDERED AS ONE AND CONSISTENT FOR ALL PAGES.
- 4. ALL PLAN DIMENSIONS ARE TO FACE OF FINISH PARTITIONS UNLESS OTHERWISE NOTED.
- 5. ALL DIMENSIONS GOVERN OVER SCALE.
- 6. CONTRACTOR TO CHECK AND VERIFY ALL CONDITIONS AND DIMENSIONS IN FIELD PRIOR TO CONSTRUCTION NOTIFY DESIGNER OF ANY DISCREPANCIES PRIOR TO CONSTRUCTION

ROOFING AND MOISTURE PROTECTION:

- 1. ALL METAL & SHINGLE ROOFING SYSTEM TO BE INSTALLED IN ACCORDANCE WITH MANUFACTURER'S SPECIFICATIONS AND ACCORDING TO THE GUIDELINES ESTABLISHED FOR CERTIFIED MFGR'S 20 YEAR NO DOLLAR LIMIT (NDL) WARRANTY.
- 3. PROVIDE FLASHING AT ALL DOORS, WINDOWS, AND OTHER OPENINGS AND AS NECESSARY AND
- AS PER CODE TO PREVENT MOISTURE PENETRATION. 4. METAL FLASHING, COUNTER FLASHING, AND COPING SHALL BE MIN #26 GAUGE NON
- CORROSIVE METAL AND SHALL BE USED AT ALL STEPS, VALLEYS, AND COUNTERS
- 5. MECHANICAL/PLUMBING/ ELECTRICAL CONTRACTORS SHALL BE REQUIRED TO SEAL ALL HORIZONTAL & VERTICAL PENETRATIONS IN THE EXTERIOR WALL CAUSED BY THEIR TRADE
- 6. GENERAL CONTRACTOR IS RESPONSIBLE TO LOCATE AND PROVIDE NECESSARY STRUCTURAL. MECHANICAL ELECTRICAL AND PLUMBING SLEEVES, ANCHORS, VENT OPENINGS ETC., THAT MIGHT BE REQUIRED.

FRAMING:

1. ALL WALL PLATES IN CONTACT W/ MASONRY OR CONC. SURFACE SHALL BE PRESSURE TREATED.

- 2. ALL STUDS TO BE 2X4 OR 2X6 STUD GRADE SPF WITH 1/2" CDX PLYWOOD EXTERIOR SHEATHING OR EQUAL.
- 3. ALL JOISTS AND RAFTERS TO BE SPRUCE/PINE/FIR #2 AND BETTER. ROOF SHEATHING TO BE 1/2" THK. C.D.X. ALL FLOOR SHEATHING TO BE 3/4" T & G C.D.X. EXCEPT AREAS TO RECEIVE HARDWOOD FLOORING TO BE 1/2" C.D.X. PLYWOOD SUBFLOOR. ALL PLYWOOD SUBFLOOR TO BE GLUED TO JOISTS WITH APPROVED CONSTRUCTION ADHESIVE AND NAILED PER BLDG CODE.
- 4. MANUFACTURED TRUSS JOIST SHALL BE INSTALLED IN ACCORDANCE WITH ALL MANUFACTURER'S SPECS. TRUSS JOIST SHALL BE TRUSS JOIST MACMILLAN TJI-PRO 250 OR TJI PRO 350 OR EQUAL WITH RIM JOIST AS PER MFGR. SPECS. PROVIDE APPROVED CRUSH BLOCKS AT ALL POINT LOADS AND ALL BEARING POINTS AS RECOMMENDED BY MANUFACTURER

- 5. PRECAST CONC, & LAMINATED WD BEAMS AND COLUMNS TO BE BUILT AND ALL MANUFACTURER'S SPECIFICATIONS AND AS REQUIRED BY LOCAL CODE
- PROVIDE APPROVED JOIST HANGERS AT ALL FLUSH JOIST-TO-JOIST AND JO
 HEADERS IN ALL BEARING PARTITIONS AND BEARING WALLS TO BE SOLID D
- INDICATED ON FRAMING PLANS W/ 1/2" SOLID PLYWOOD BETWEEN UNLES HEADERS AND BEAMS SHALL BE NAILED AS PER MANUFACTURER'S SPECIFI
- ALL HEADERS IN EXCESS OF 4'-0" SHALL HAVE MIN. (2) TRIMMER JACKS ON I
 PROVIDE ADDITIONAL JOIST OR TRUSS UNDER INTERIOR PARTITIONS RUNN
- HAVING A LENGTH GREATER THAN 6'-0". DOUBLE JOIST UNDER BATHTUBS 10. ALL BEARING PARTITIONS SHALL HAVE 2 TOP PLATES - STAGGER SPLICES
- CENTERED OVER TOP OF STUDS. STUDS SHALL ALIGN WITH JOISTS AND R 11. PROVIDE 2X FIRESTOP BLOCKING AS REQUIRED BY CODE THROUGHOUT.
- 12. HOLES BORED OR CUT INTO JOISTS SHALL NOT OCCUR WITHIN 2" OF TOP O ONE THIRD OF JOIST SPAN AND THE DIAMETER OF HOLES SHALL NOT EXCE JOIST. NOTCHES SHALL NOT OCCUR IN TENSION SIDE OF JOIST. NOTCHES NOT OCCUR IN THE CENTER ONE THIRD OF THE SPAN AND SHALL NOT EXC JOIST.
- 13. WHERE THE INSTALLATION OF PLUMBING, HEATING, OR OTHER PIPES NECE PLATES MORE THAN ONE HALF THEIR WIDTH A METAL TIE NOT LESS THAN FASTENED TO THE PLATE ACROSS AND TO EACH SIDE OF THE OPENING WI
- 14. THE DIAMETER OF HOLES BORED IN BEARING WALL STUDS SHALL NOT EXCE WHERE STUDS ARE CUT OR BORED IN EXCESS OF ONE THIRD THE WIDTH O TO BE EQUAL IN LOAD CARRYING CAPACITY TO A STUD NOTCHED NOT MOP

ZE BEARIN	V	OPENING WIDTH	OP
6		0 TO 3'-0"	
-		5'-1" TO 6'-0"	
8		3'-1" TO 5'-0"	
-		6'-1" TO 7'-0"	
		3'-1" TO 5'-0"	

- 16. THE CONTRACTOR SHALL VERIFY ALL OPENINGS BELOW LINTELS INDICATED DOOR FRAMES, LOUVERS ETC. ARE SHOWN ON THE ARCHITECTURAL AND M THE ARCHITECT AND STRUCTURAL ENGINEER OF ANY DISCREPANCIES PRIO
- 17. NO OPENINGS SHALL BE PLACED ABOVE ANY LINTEL WITHIN A HEIGHT LESS THE CLEAR OPENING BELOW THE LINTEL, UNLESS SPECIFICALLY SHOWN OR ENGINEER.

FINISHES:

- ALL INTERIOR WALLS AND CEILINGS TO BE 5/8" THICK GYPSUM WALLBOARD
 SHOWER AND TUB WALLS ARE TO BE CERAMIC TILE ON CEMENTINOUS TILE
- INTERIOR TRIM AND MOULDINGS INCLUDING BASE, CASINGS, CROWN, CHAIR AND/OR AS SELECTED BY OWNER

INSULATION:

- INSULATION IN EXTERIOR WALLS, FLOORS, OR CEILINGS SHALL BE PAPER BA ROLL TYPE FIBERGLASS WITH VAPOR BARRIER.
 INSULATION IN EXT. WOOD FRAME WALLS TO BE R-13 NOM. 3 5/8" AT 2X4 WA
- 3. INSULATION IN FLAT CEILINGS ADJACENT TO ATTIC SPACES TO BE NOM. 10"
- PROVIDE R-13 INSULATION W/ FOIL VAPOR BARRIER AT CONC. FOUNDATION
 NEW DOORS AND WINDOWS ARE REQ'D TO HAVE AN R-2.8 RATING MIN.
- DRAINAGE OF FOOTINGS:

2. SLOPE DRAIN TILE AS REQUIRED TO DRAIN TO STORM SEWER OR OUTFALL

REINFORCING:

- 1. REINFORCING STEEL SHALL BE HIGH STRENGTH NEW BILLET STEEL CONFOR A615 -95C, GRADE 60 (60'000 PSI).
- 2. WELDED WIRE FABRIC (WWF) SHALL CONFORM TO ASTM A 185.
- 3. ALL REINFORCING SHALL BE DETAILED FABRICATED AND PLACED IN ACCORD ACI'S " MANUAL OF STANDARD PRACTICE FOR DETAILING CONCRETE STRUC
- DETAILS OF REINFORCEMENT SHALL CONFIRM TO ACI 318 95, ACI 315 74 AI
 ALL REINFORCING STEEL MARKED " CONTINUOUS " SHALL BE LAPPED 36 BAF
- AND AROUND CORNER OR INTERSECTION WITH A STANDARD 90 DEGREE BE
- 6. LAP WELDED WIRE MESH ONE FULL MESH AT SIDE AND END LAPS.
- 7. SLABS ON GRADE SHALL BE 4" THK. CONCRETE AND REINFORCED WITH 6"X6 DIRECTION. PLACE CONCRETE OVER 4 MIL. POLYETHYLENE VAPOR BARRIER AGGREGATE OR AS RECOMMENDED BY SOILS ENGINEER. THE AGGREGATE NATURAL SUB GRADE OR ON COMPACTED OR AND CONTROLLED FILL. FILL U IN 8" LAYERS TO 95% MAXIMUM DENSITY. USE AIR ENTRAINED CONCRETE AT IN ALTERNATE PANELS WITH MAXIMUM OF 600 SQUARE FEET AND PROVIDE AT 30'-0" MAXIMUM OR AS REQUIRED TO PREVENT UNCONTROLLED CRACKING

	INSTALLED IN ACCORDANCE W/ ES, RESTRICTIONS, AND REGULATIONS. DIST-TO-BEAM CONNECTIONS IMENSIONAL LUMBER SIZED AS SS OTHERWISE NOTED. LAMINATED ICATIONS. EACH SIDE ING PARALLEL TO FLOOR JOIST AND OR SPACE JOIST AT 12" O.C. 4'-0" MIN. SPLICES SHALL BE AFTERS ABOVE AND BELOW OR BOTTOM OF JOISTS OR IN CENTER EED ONE THIRD OF THE DEPTH OF THE SIN COMPRESSION SIDE OF JOISTS SHALL EED ONE SIXTH OF THE DEPTH OF THE SINTATES THE CUTTING OF TOP 18 GAUGE AND 1 1/2" IN WIDTH SHALL BE TH NOT LESS THAN (4) 16 PENNY NAILS EED ONE THIRD THE WIDTH OF THE STUD. OF THE STUD IT SHALL BE REINFORCED AE THAN ONE THIRD ITS DEPTH.	WORK" UNDE KNOWN AS A NO LIMITED SPACES AND THESE PLAN SEIZED / GENERAL NOTI OCCUPANC NO. OF STC CONSTRUC	Y TYPE: Business /: ORIES: One CTION TYPE: VB Non : <u>RK:</u> an Existing Law Office into N	SHT ACT, 17 U.S.C. PYRIGHT OF 1990. WELL AS THE ARR UNDER SUCH PR SENTATION OF COL ISATION TO CHRIS	AS AMENDED DECEMBER 19 THE PROTECTION INCLUDES ANGEMENT AND COMPOSITI OTECTION, UNAUTHORIZED UNSTRUCTION OR BUILDINGS STIAN CROOKLESS, RA, NCAF	90 AND BUT IS ON OF JSE OF BEING				SI
		MATER	IAL SCHEDULE	:			SYM	1BOLS:		
			BRICK		FINISHED WOOD				NORTH ARROW	
			CONCRETE BLOCK			CLE	1 A-1		WALL SECTION	
ECOMPOSITION TAXES NOTIFY ECOMPOSITION THE WIDTH OF ARREND THE STRUCTURAL ECOMPOSITION THE ECOMPOSITION T			SOLID CONCRETE BLOCK OR FILLED BLOCK		GLASS		1 A-1		ELEVATION	
EXCEPT AS OTHERWISE NOTED. EXCEPT AS OTHERWISE NOTED. EXCEPT AS OTHERWISE NOTED. EXCEPT AS OTHERWISE NOTED. BRANE FIG. SHALL BE AS DETAILED ACREE BLANKET OR ALL SANDA I'S SI X AT 2/8 WALLS I'R 30 I WALLS ACREE BLANKET OR ALL SANDA I'S SI X AT 2/8 WALLS I'R 30 I WALLS ACREE BLANKET OR ALL SANDA I'S SI X AT 2/8 WALLS I'R 30 I WALLS ACREE BLANKET OR ALL SANDA I'S SI X AT 2/8 WALLS I'R 30 I WALLS ACREE BLANKET OR ALL SANDA I'S SI X AT 2/8 WALLS I'R 30 I WALLS ACREE BLANKET OR ALL SANDA I'S SI X AT 2/8 WALLS I'R 30 I WALLS ACREE BLANKET OR ALL SANDA I'S SI X AT 2/8 WALLS I'R 30 I'WALLS ACREE BLANKET OR ALL SANDA I'S SI X AT 2/8 WALLS I'R 30 I'WALLS ACREE BLANKET OR ALL SANDA I'S SI X AT 2/8 WALLS I'R 30 I'WALLS ACREE BLANKET OR ALL SANDA I'S SI X AT 2/8 WALLS I'R 30 I'WALLS ACREE BLANKET OR ALL SANDA I'S SI X AT 2/8 WALLS I'R 30 I'WALLS ACREE BLANKET OR ALL SANDA I'S SI X AT 2/8 WALLS I'R 30 I'WALLS ACREE BLANKET OR ALL SANDA I'S SI X AT 2/8 WALLS I'WALLS ACREE BLANKET OR ALL SANDA I'S SI X AT 2/8 WALLS I'WALLS ACREE BLANKET OR ALL SANDA I'S SI X AT 2/8 WALLS I'WALLS ACREE BLANKET OR ALL SANDA I'S SI X AT 2/8 WALLS I'WALLS ACREE BLANKET OR ALL SANDA I'S SI X AT 2/8 WALLS I'WALLS ACREE BLANKET OR ALL SANDA I'S SI X AT 2/8 WALLS I'WALLS ACREE BLANKET OR ALL SANDA I'S SI X AT 2/8 WALLS I'WALLS ACREE BLANKET OR SI X AT 2/8 WALLS	/ECHANICAL DRAWINGS. NOTIFY DR TO LINTEL INSTALLATION.		CONCRETE		EXPANSION JOINT I	MATERIAL	1 A-1		DETAIL	
EXCEPT AS OTHERWISE NOTED. STEEL Image: Composition of the compositis of the composi	R APPROVED BY THE STRUCTURAL		GRAVEL or CRUSHED STON	IE Sc	BATT INSULATION				ENLARGED DET.	AIL
ACKED BLANKET OR ALLS AND R-19 5 1/2 AT 2X6 WALLS (#30) VIVALLS ACCOMPOSITION TILE ROUGH WOOD CONTINUOUS VIVALLS ACCOMPOSITION TILE COMPOSITION TILE C	BACKER BOARD.		STEEL			or	5	<u>A-1</u>	WINDOW SYMBO	ЭL
ALLS AND R-19 5 12" AT 2X6 WALLS (R-30) VIVALLS WALLS WALLS WALLS WALLS WALLS WALLS WALLS WALLS WALLS WALLS WALLS WALLS WALLS WALLS WALLS WALLS WALLS WALLS WALLS WALLS WALLS WALLS WALLS WALLS WALLS WALLS WALLS WALLS WALLS WALLS WALLS WALLS WALLS WALLS WALLS WALLS WALLS WALLS WALLS WALLS WALLS WALLS WALLS WALLS WALLS WALLS WALLS WALLS WALLS WALLS WALLS WALLS WALLS WALLS WALLS WALLS WALLS WALLS WALLS WALLS WALLS WALLS WALLS WALLS WALLS WALLS WALLS WALLS WALLS WALLS WALLS WALLS WALLS WALLS WALLS WALLS WALLS WALLS WALLS WALLS WALLS WALLS WALLS WALLS WALLS WALLS WALLS WALLS WALLS WALLS WALLS WALLS WALLS WALLS WALLS WALLS WALLS WALLS WALLS WALLS WALLS WALLS WALLS WALLS WALLS WALLS WALLS WALLS WALLS WALLS WALLS WALLS WALLS WALLS WALLS WALLS WALLS WALLS WALLS WALLS WALLS WALLS WALLS WALLS WALLS WALLS WALLS WALLS WALLS WALLS WALLS WALLS WALLS WALLS WALLS WALLS WALLS WALLS WALLS WALLS WALLS WALLS WALLS WALLS WALLS WALLS WALLS WALLS WALLS WALLS WALLS WALLS WALLS WALLS WALLS WALLS WALLS WALLS WALLS WALLS WALLS WALLS WALLS WALLS WALLS WALLS WALLS WALLS WALLS WALLS WALLS WALLS WALLS WALLS WALLS WALLS WALLS WALLS WALLS WALLS WALLS WALLS WALLS WALLS WALLS WALLS WALLS WALLS WALLS WALLS WALLS WALLS WALLS WALLS WALLS WALLS WALLS WALLS WALLS WALLS WALLS WALLS WALLS WALLS WALLS WALLS WALLS WALLS WALLS WALLS WALLS WALLS WALLS WALLS WALLS WALLS WALLS WALLS WALLS WALLS WALLS WALLS WALLS WALLS WALLS WALLS WALLS WALLS WALLS WALLS WALLS WALLS WALLS WALLS WALLS WALLS WALLS WALLS WALLS WALLS WALLS WALLS WALLS WALLS WALLS WALLS WALLS WALLS WALLS WALLS WALLS WALLS WALLS WALLS WALLS WALLS WALLS WALLS WALLS WALLS WALLS WALLS WALLS WALLS WALLS WALLS WALLS WALLS WALLS WALLS WALLS WALLS WALLS WALLS WALLS WALLS WALLS WALLS WALLS WALLS WALLS WALLS WALLS WALLS WALLS			COMPOSITION TILE				(15)		DOOR SYMBOL	
A.C. AIR CONDITIONING C.I. CAST RON ELF.S. EXTERIOR INSULTION GYP. A.C. AIR CONDITIONING C.G. CONTINUE EL. EXTERNAL FOR EXAMPLE HD. A.F.F. ABDVE FINISHED FLOOR C.G. CELING ELT. EXTERNAL FOR EXAMPLE HD. A.F.F. ABDVE FINISHED FLOOR C.G.S. C.G.G. CELING ELT. EXTERNAL HD. A.T. ALTERNAT C.O. CORTER LARCE EQUIP. EQUIP. EQUIP. HD. A.G. AND C.O. COLUNT ELT. EXTERNAL HD. A.G. AND C.O. COUNT CONTON EXTERNAL HD. A.G. A.G. CONTON CONTON CONTON HD.	ALLS AND R-19 5 1/2" AT 2X6 WALLS (R-30)		ROUGH WOOD CONTINUOL	JS			100 BEDRON	Л	ROOM NUMBER	& TITI
	RMING TO ASTM DANCE WITH THE CTURES" (ACI - 315). AND CRSI STANDARDS. R DIAMETERS ST SPLICED END ON CORNER BARS. 6" W1.4XW1.4 WWF LAP MESH 8" IN EACH R AND 4" MINIMUM OF COARSE E LAYER SHALL BE PLACED OVER FIRM JNDER SLABS SHALL BE COMPACTED IT ALL EXTERIOR SLABS. POUR SLABS CONTROL & CONSTRUCTION JOINTS	A.C.AIRADD.ADDA.F.F.ABCALT.ALTALUM.ALU&ANGANG.ANGAPPROX.APPARCH.ARC@ATA.T.ACCBD.BOABLDG.BUIIBLK.BLCBCRG.BEABSMT.BASB.U.BUIICB.CHA	CONDITIONING DITION DVE FINISHED FLOOR ERNATE IMINUM D GLE PROXIMATELY CHITECTURAL/ARCHITECT OUSTICAL TILE ARD LDING OCK DCKING TOM NRING SEMENT LT UP ALKBOARD	C.J. Q CLG. CLOS. or CL. CMU. C.O. CONC. CONC. CONT. CORR. CORT. CORT. CTSK. C.W.G. DBL. DET. D.F. DIA. OR O DIM. DN. DWG(S) EA.	CONTROL JOINT CENTERLINE CEILING CLOSET CONCRETE MASONRY UNIT CLEAN OUT COLUMN CONCRETE CONSTRUCTION COORDINATE OF COORDINAT CORRUGATED OF COORDINAT CORRUGATED OF CORRIDOF CONTINUOUS CERAMIC TILE COUNTERSUNK CLEAR WIRE GLASS DOUBLE DETAIL DRINKING FOUNTAIN DIAMETER DIMENSION DOWN DRAWING(S) EACH	TION F.D FION F.D FIN F.H FIN FIX FIX FIX FIX FIX FIX FIX FIX FIX FIX	& FINISH FOR EXAL EXPANSIO EXPANSIO EQUAL UIP. EQUIPME H. EXHAUST ST. EXISTING ST. EXISTING ST. EXISTING C. FLOOR DI N. FOUNDAT ST. FINISH T. FINI	SYSTEM MPLE ON JOINT C(AL) ON or ELEVATOR ENT F ON or EXPOSED RAIN TION DRANT SCENT FOOT G	H.B. HD. HT. HM. HORIZ. HR. H.P. I.D. IN. INSUL. JAN. or J.C JT. LAM. L.P. MAX. MAT'L M.C. MECH. MEMB. MET. or MT MIN. MEZZ. MFG(R) MH. ME. MEG(R) MH.	TL.

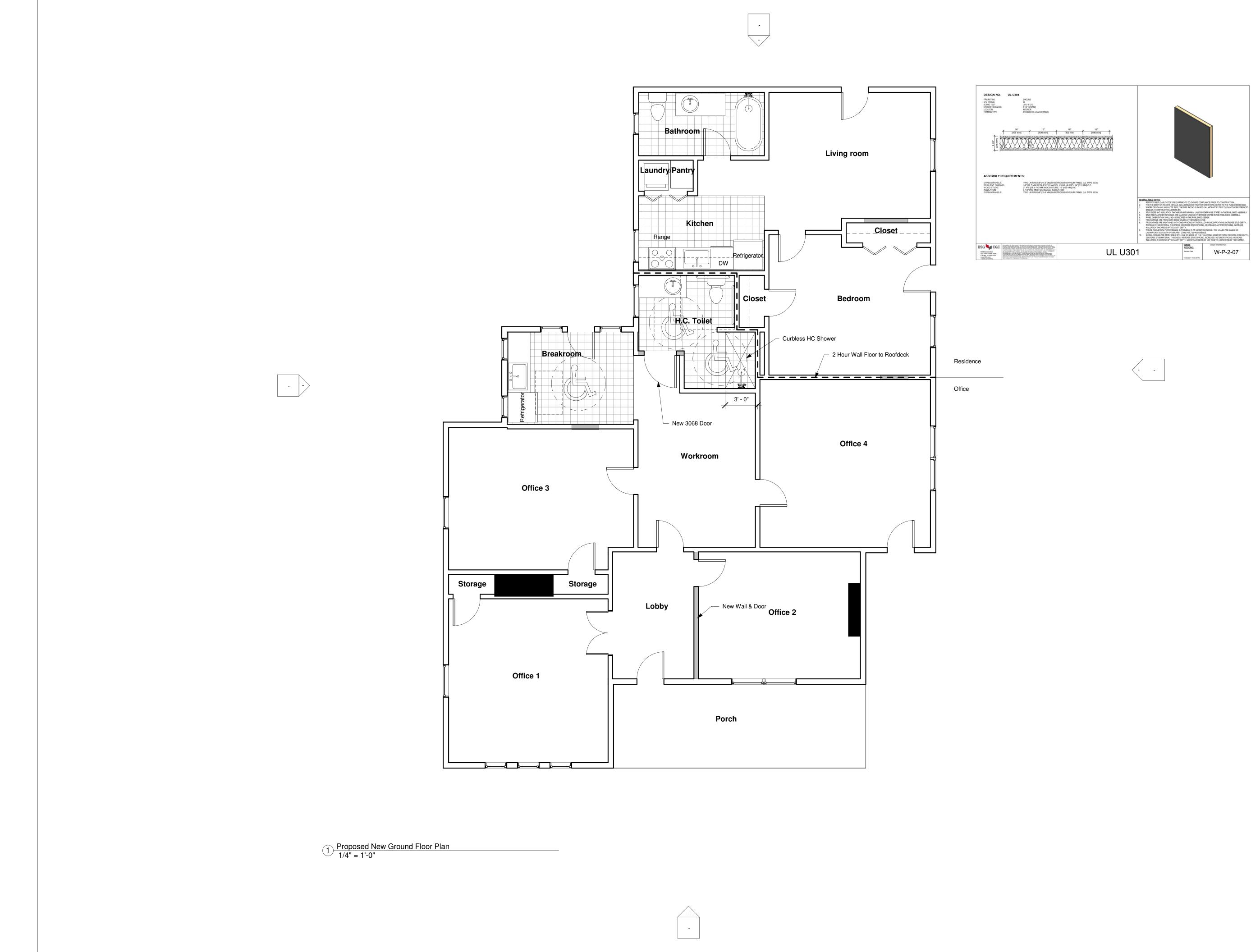
Christian H. Crookless, RA, NCARB

3613 Hampstead Lane, Northeast

Roswell, Georgia 30075


678.662.3904 | www.crookless@gmail.com





Christian H. Crookless, RA, NCARB

3613 Hampstead Lane, Northeast Roswell, Georgia 30075 678.662.3904 | www.crookless@gmail.com





This drawing is the property of Christian Crookless, RA and is not to be reproduced or copied in whole or in part or used in any way without the written permission .		
Job Number: 23059	Date: 11/17/2023	
Drawn by: CHC	Checked by: CHC	
Sheet description		

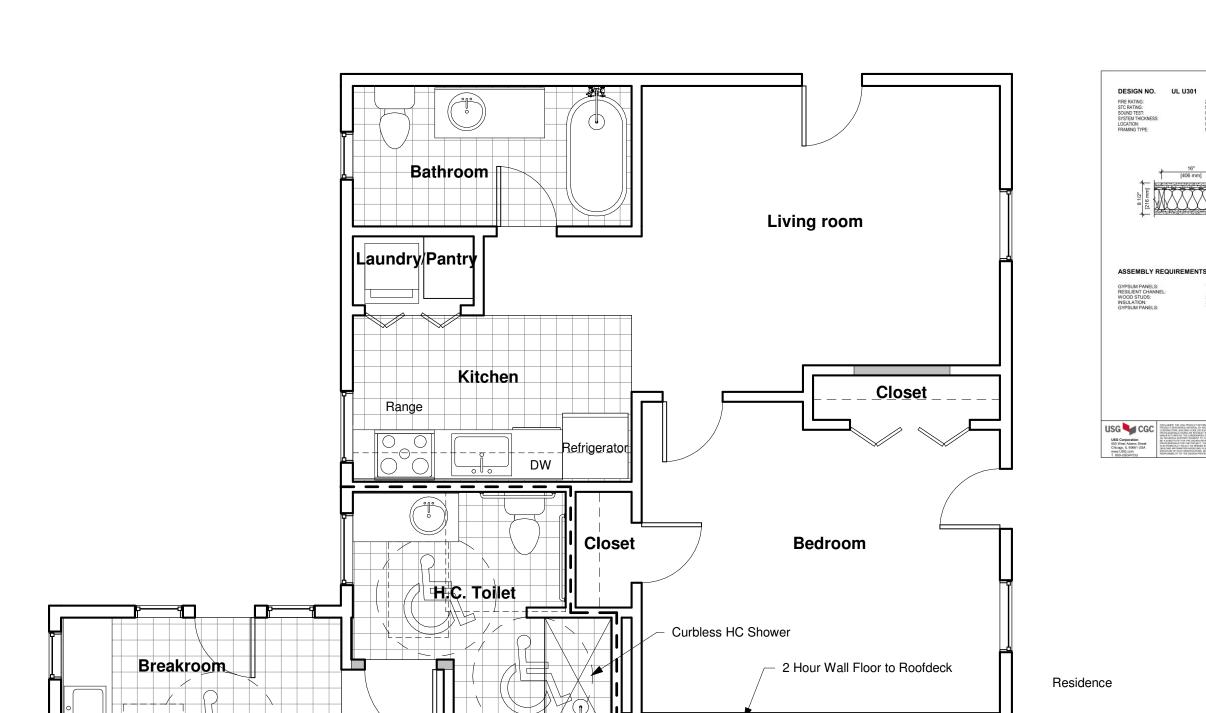
Proposed New Ground Floor Plan

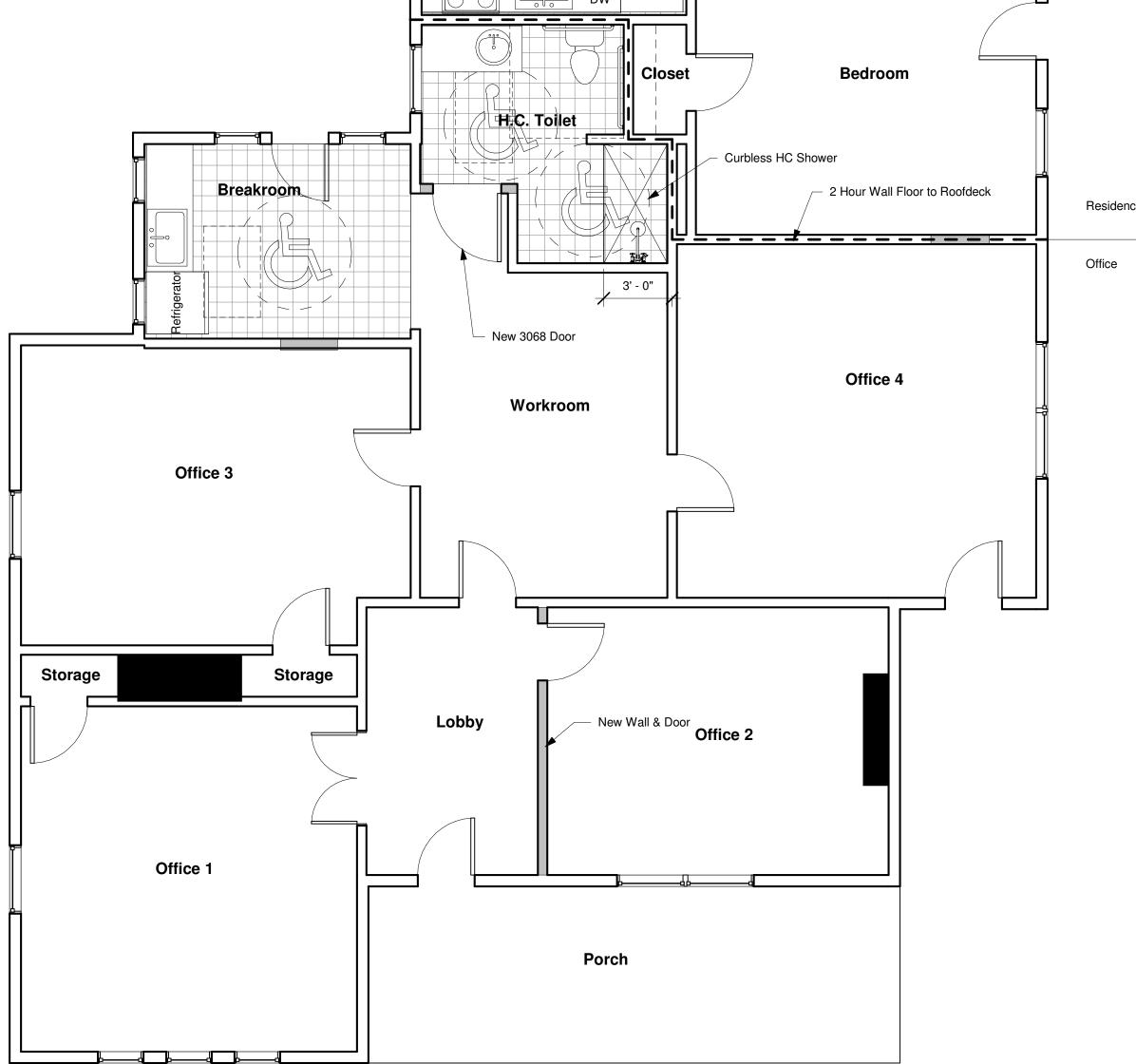
Sheet Number

of Sheets

A102



















Google Maps Cartersville, Georgia

123 Leake St. Rear Parking Area




Image capture: Oct 2023 © 2024 Google



Google Maps Cartersville, Georgia

123 Leake St. Rear Parking Area



Image capture: Oct 2023 © 2024 Google



Updated 2/21/24



