ZONING & ANNEXATION SYNOPSIS

Petition Number(s): AZ23-01

APPLICANT INFORMATION AND PROPERTY DESCRIPTION

Applicant:	Christopher Huth
Representative:	Christopher Huth
Location:	226 E. Felton Road (Tax ID No. 0078B-0006-011)
Total Acreage:	<u>0.46 -/+ Acres</u>

LAND USE INFORMATION

Current Zoning: County A-1 (Agriculture)

Proposed Zoning: <u>R-20 (Residential)</u>

Proposed Use: Single Family Residential

Current Zoning of Adjacent Property:

North:	County A-1 Agriculture
South:	County A-1 Agriculture
East:	City R-20 Residential
West:	County A-1 Agriculture

For All Tracts:

District:4thSection:3rdLL(S):119Ward:6Council Member:Taff Wren

The Future Development Map designates adjacent properties as: <u>either Neighborhood</u> Living or Suburban Living. Both are residential designations.

The Future Land Use Map designates adjacent or nearby city properties as: <u>Low-</u><u>Medium Density Residential</u>

ANALYSIS

City Departments Reviews

<u>Electric</u>: The street is still county, and thus, the City does not provide street lighting in that area.

Fibercom: No Comments Received

Fire: Takes No Exception.

Gas: Takes No Exception.

Planning and Development: Takes No Exception.

Public Works: I do not oppose this request. However, it should be noted that the property owner will be required by ordinance to pay a stormwater utility fee for this location. It appears that this fee would be \$5.25/month.

<u>Water and Sewer:</u> Takes No Exception. Property is already serviced by City water and Sewer.

Cartersville School District: No comments received.

<u>Bartow County</u>: No objections. Please be advised that the adjacent address at 224 E Felton Road would not be eligible for future annexation as this would close off an unincorporated island.

Public comments: None documented as of 3-28-2023.

REQUEST SUMMARY:

Applicant requests to annex 0.46 acres (+/-) located at 226 E. Felton Road (Tax ID 0078B-0006-011). The property that is proposed to be annexed is bordered by a residential zoned property to the east (City R-20) and by County zoned A-1 (Agricultural) on all other sides.

R-20 Residential zoning is requested for the parcel. The existing zoning is County A-1 (Agriculture).

City gas, electric, water, sewer and stormwater utilities are available in the area.

STANDARDS FOR EXERCISE OF ZONING POWERS.

- A. Whether the zoning proposal will permit a use that is suitable in view of the use and development of adjacent and nearby property.
 The zoning proposal will permit a use (residential) that is suitable in view of the use and development of adjacent and nearby property.
- B. Whether the zoning proposal will create an isolated district unrelated to adjacent and nearby districts.
 The proposed application will not create an isolated district.
- C. Whether the zoning proposal will adversely affect the existing use or usability of adjacent or nearby property.
 The proposed zoning should not adversely affect the existing use or usability of adjacent property.
- D. Whether the property to be affected by the zoning proposal has a reasonable economic use as currently zoned.
 The current A-1 zoning has a reasonable economic use as a residential use.
- E. Whether the zoning proposal will result in a use which will or could cause an excessive or burdensome use of existing streets, transportation facilities, utilities, or schools.
 The zoning proposal should not result in a use that will have an excessive or burdensome use of streets, transportation facilities, utilities or schools.
- F. Whether the zoning proposal is in conformity with the adopted local Comprehensive Land Use Plan.
 The proposed zoning would conform to the city's land use plan for the area. (Low/ Low-Medium Density Residential)
- G. Whether the zoning proposal will result in a use which will or could adversely affect the environment, including but not limited to drainage, wetlands, groundwater recharge areas, endangered wildlife habitats, soil erosion and sedimentation, floodplain, air quality, and water quality and quantity.

The zoning proposal should not have an adverse environmental effect.

H. Whether there are other existing or changing conditions affecting the use and development of the property which give supporting grounds for either approval or disapproval of the zoning proposal.
 No additional conditions are known.

RECOMMENDATION: Staff does not oppose the annexation or R-20 zoning.



BARTOW COUNTY

Steve Taylor, Sole Commissioner

March 23, 2023

Mr. David Hardegree City of Cartersville Planning and Development Department 2nd Floor, City Hall 10 N. Public Square Cartersville, GA 30120

> RE: Request by Christopher Huth to annex approximately a .46 acre lot located at 226 E. Felton Road Tax Parcel # 0078B-0006-011

David:

This office has reviewed the above referenced annexation request and finds no objection to the application. The property is currently zoned A-1 (Agriculture) and is identified on the County's Future Land Use Map as Rural Estate

Please be advised however that the adjacent address at 224 E. Felton Road would not be eligible for future annexation, as this would close off an unincorporated island. In addition, pursuant to O.C.G.A. §36-36-7, there may exists county water and/or sewer lines within the area proposed to be annexed.

Sincerely,

STEVE TAYLOR Bartow County Commissioner

CB/kg

c. Brandon Johnson, Community Development Richard Osborne, Zoning Joe Sutton, Bartow County Road Department Cheryl Billard, Voter Registration Jarrod Roberts, Tax Assessor Melissa Lasebikan, GIS Department

Sec. 6.1. R-20 Single-family dwelling district.

- 6.1.1. *R-20 district scope and intent.* Regulations set forth in this section are the R-20 district regulations. The R-20 district encompasses lands devoted to low density residential areas and closely related uses as further described in section 3.1.2 of this chapter.
- 6.1.2. *Use regulations.* Within the R-20 district, land and structures shall be used in accordance with standards herein. Any use not specifically designated as permitted shall be prohibited.
 - A. *Permitted uses.* Structures and land may be used for only the following purposes:
 - Accessory buildings or uses.
 - Accessory apartments (SU).*
 - Amateur radio transmitter.
 - Amenities (as defined by this chapter).
 - Bed and breakfast inn (SU).*
 - Clubs or lodges (noncommercial) (SU).*
 - College and universities.
 - Day care facilities (SU).*
 - Family day care.
 - Golf courses.
 - Group homes (SU).*
 - Guest house.
 - Home occupations.
 - Parks, private.
 - Personal care homes (SU).*
 - Places of assembly (SU).*
 - Public utility facilities.
 - Religious institutions (SU).*
 - Schools, private (SU).*
 - Single-family detached dwellings.
 - * Special use approval required.

6.1.3. Development standards.

- A. *Height regulations.* Buildings shall not exceed a height of thirty-five (35) feet or two and one-half (2½) stories, whichever is higher.
- B. Front yard setback: Twenty (20) feet.
- C. Side yard setback: Ten (10) feet.
- D. Rear yard setback: Twenty (20) feet.
- E. *Minimum lot area:* Twenty thousand (20,000) square feet.

- F. *Minimum lot width at the building line on noncul-de-sac lots:* One hundred (100) feet.
- G. *Minimum lot frontage:* Thirty-five (35) feet adjoining a street.
- H. *Minimum heated floor area:* One thousand three hundred (1,300) square feet.
- I. *Metal building exterior finish materials.* A metal panel exterior finish product shall not be allowed on metal buildings exceeding one hundred fifty (150) square feet in gross floor area constructed or placed on lots within the R-20 district.
- J. Accessory use, building, and structure requirements. [See section 4.9 of this chapter.]
- K. *Optional density bonus.* Proposed developments may contain lots with minimum areas of seventeen thousand (17,000) square feet if one (1) of the following items is met:
 - 1. Submittal of an affidavit certifying that all units will meet certification standards of the EarthCraft House certification program or will be LEED certified homes.
 - 2. Submittal of an affidavit certifying that all units will be clad with exterior finishes of brick, stone, or hard-coat stucco on sixty-seven (67) percent or more of wall surfaces and one hundred (100) percent architectural roofing shingles.
 - 3. A donation of land to the City of Cartersville for one (1) of the following: community greenway facility including surface trails if directly accessible from the development, or a neighborhood park with public access. In either case, the minimum total area to be donated shall be ten (10) percent of the total acreage of the property. All legally necessary documents, including, but not limited to, a property deed to convey land to the City of Cartersville, shall be completed at time of approval of any final plats.
- [L. Reserved.]
- M. *Guest house*. In addition to standards required in this chapter, the following standards shall be met for a guest house:
 - 1. No more than one (1) guest house structure per lot.
 - 2. A minimum lot size of fifteen thousand (15,000) square feet shall be required.
 - 3. A guest house shall be occupied by relatives, employees that work on the property, or guests only.
 - 4. Heated floor area shall not exceed fifty (50) percent of the heated floor area of the principal building.
 - 5. A guest house structure shall comply with the principal setbacks of the district.
 - 6. A guest house shall not be allowed in the front yard.
 - 7. A guest house shall not exceed the height of the principal building on the lot.
 - 8. Requires owner-occupancy of the principal building on the lot.

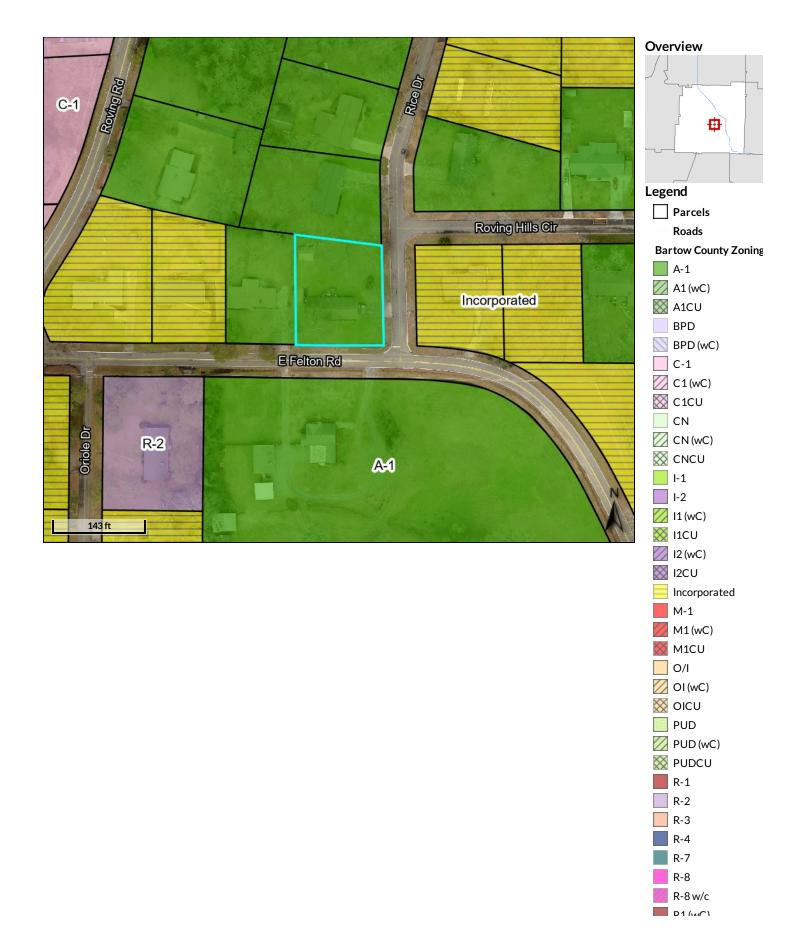
6.1.4. *Other regulations*. The headings below contains additional, but not necessarily all, provisions applicable to uses allowed in the R-20 district.

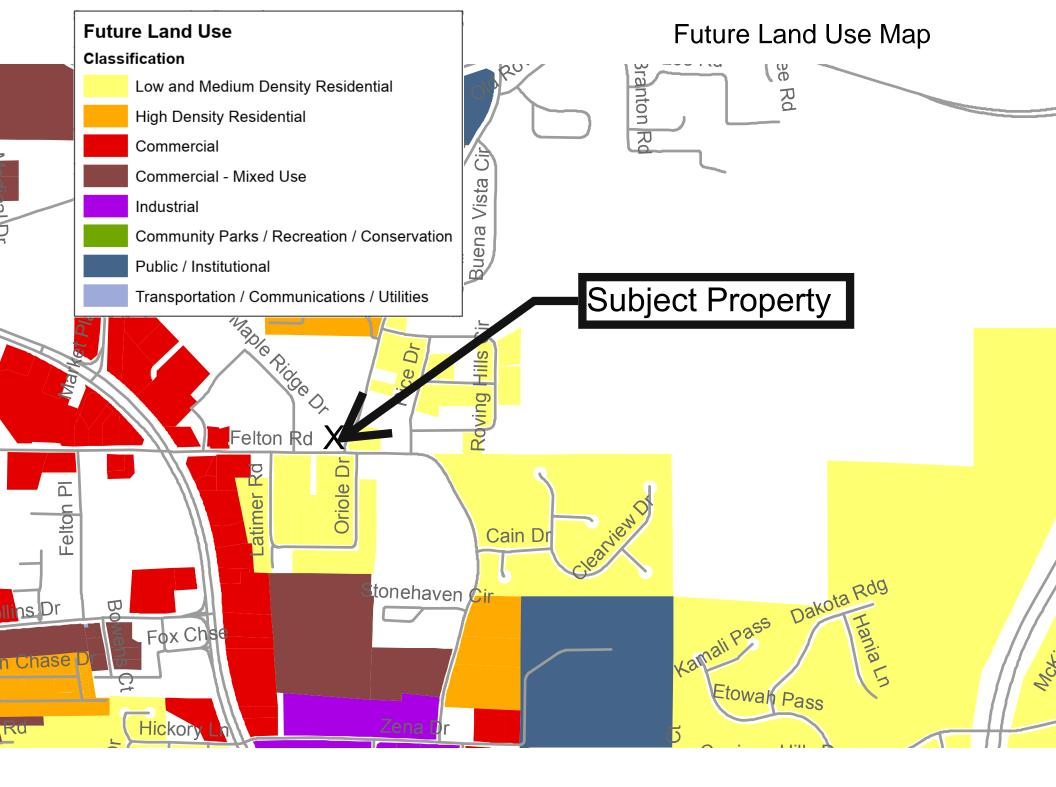
- City of Cartersville Landscaping Ordinance.
- City of Cartersville Sign Ordinance.



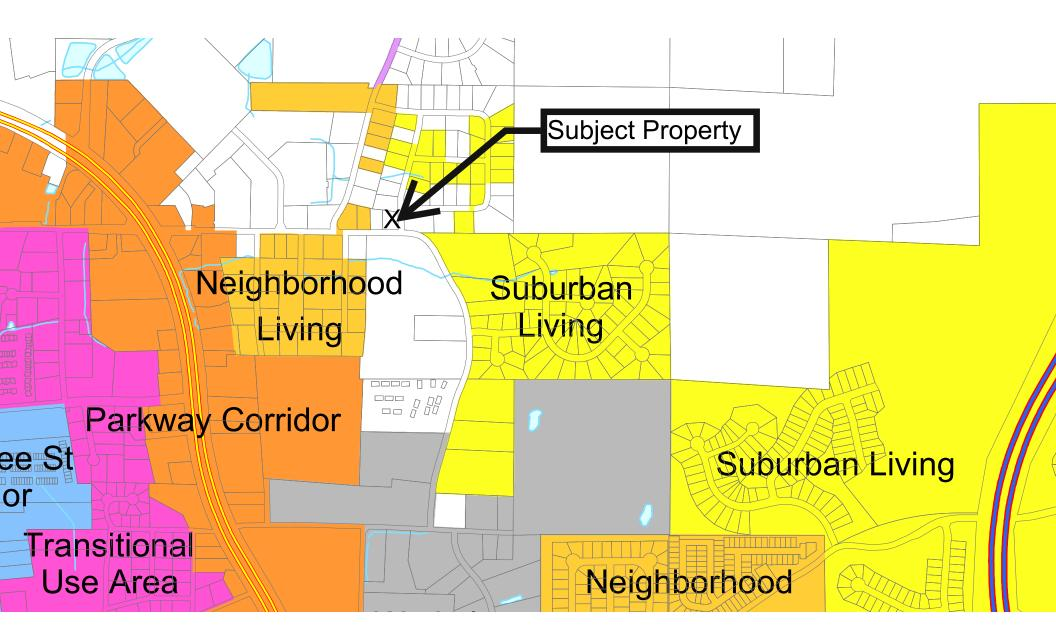
Parcel ID Sec/Twp/Rng 0078B-0006-011 n/a Alternate ID 19617 Class Residential Owner Address HUTH CHRISTOPHER ALLEN HUTH BRITTA LANE

(A) qPublic.net[™] Bartow County, GA





Future Development Map



Application for Annexation/ Zoning City of Cartersville Case Number: A223-01 Date Received: 2-16-2023

Public Hearing Dates:				
Planning Commission 4-11-2023 1st City Council 4-20-2023 2nd City Council 5-4-2023				
5:30pm 7:00pm 7:00pm				
Applicant Christopher Huth Office Phone				
Address 226 E. Felton Rd Mobile/Other Phone 678-918-6119				
city Cartersville state GA zip 30121 Email brittamae 515@gmail.com				
Phone (Rep)				
Representative's printed name (if other than applicant) Email (Rep)				
/L Ale				
Representative Signature Applicant Signature				
Signed, sealed and delivered in presence of: Strantha Finches My commission expires:				
NOTARY 123133				
Notary Public B Public				
Notary Public Structure County Se				
* Titleholder <u>Christopher Huth</u> (titleholder's printed name) Phone <u>2078 - 918 - 6119</u>				
Address 226 E. Feiton Rd Email brittamae 515@gmail. com				
Signature				
Signed, sealed, delivered in presence of:				
Offinerer (5) NOTARY 1/23/22				
Notary Public By Public				
County St				
Present Zoning District A 1 Requested Zoning R-20				
Acreage 0.46 Land Lot(s) 1119 District(s) 4 Section(s) 3				
Location of Property: 226 E. Felton Rd Parcel ID No.				
(street address, nearest intersections, etc.)				
Reason for Rezoning Request: Rezone for Cartersville City Schools				
(attach additional statement as necessary)				

* Attach additional notarized signatures as needed on separate application pages.

City of Cartersville * Planning and Development Department * 2^{ud} Floor * 10 N. Public Square Cartersville, GA 30120 * 770-387-5600 * www.cityofcartersville.org

Zoning Analysis for Annexation/ Zoning

Case Number:					
Tax Map Parcel(s) # 00 18 B - 000 (<u> </u>				
Current Land Use Proposed Land Use Number of Dwelling Units Owner Occupied? Yes No Number of School-aged Children	Current Zoning $A - I$ Proposed Zoning $R - 20$ Number of Occupants 3 Grade Level(s) of School-aged Children				
Number of School-aged Children Grade Level(s) of School-aged Children School(s) to be attended: Carters VILLE City Schools					
<u>Current</u> Utility Service Providers (Check Service provider or list if Other)					
Water: City Sewer: City County	Well/ Other Septic/ Other				
Natural Gas: City Other (List)				
GA POW	ver Greystone				

Specifics of Proposed Use

K:\Planning General Info\City Forms & Applications\Forms and Applications\Annexation Rezoning Special Use Variance apps\2023\Annexation_Rezoning application_2023.doc 2

CAMPAIGN DISCLOSURE REPORT FOR ZONING ACTIONS

Pursuant to O.C.G.A. 36-67A-3 any and all applicants to a rezoning action must make the following disclosures:

Date of Application: _____

Date Two Years Prior to Application: _____

Date Five Years Prior to Application:

1. Has the applicant within the five (5) years preceding the filing of the rezoning action made campaign contributions aggregating \$250.00 or more to any of the following:

	YES	NO
Mayor: Matt Santini		
Council Member:	<u> </u>	
Ward 1- Kari Hodge		
Ward 2- Jayce Stepp		
Ward 3- Cary Roth		·····
Ward 4- Calvin Cooley		
Ward 5- Gary Fox		
Ward 6- Taff Wren		
Planning Commission		
Lamar Pendley, Chair		
Anissa Cooley	· · · · · · · · · · · · · · · · · · ·	
Fritz Dent		
Greg Culverhouse		
Jeffery Ross		Louis Contractor Contractor and Long
Stephen Smith		
Travis Popham	<u></u>	
•	•	

2. If the answer to any of the above is <u>Yes</u>, please indicate below to whom, the dollar amount, date, and description of each campaign contribution, during the past five (5) years.

Signature

Date

Print Name

K:\Planning General Info\City Forms & Applications\Forms and Applications\Annexation Rezoning Special Use Variance apps\2023\Annexation_Rezoning application_2023.doc 5

BK:3501 PG:632-633

D2022015526

FILED IN OFFICE CLERK OF COURT 09/29/2022 11:54 AM MELBA SCOGGINS, CLERK SUPERIOR COURT BARTOW COUNTY, GA

Nelba Scoggins

REAL ESTATE TRANSFER TAX PAID: \$192.00

PT-61008-2022-005031

JOINT TENANCY WITH SURVIVORSHIP WARRANTY DEED

STATE OF GEORGIA,

COUNTY OF BARTOW

This Indenture made this 29th day of September, 2022, between Lisa M Strain, of the County of Bartow, State of Georgia, as party of the first part, hereinafter called Grantor, and Christopher Allen Huth and Britta Lane Huth, as joint tenants with survivorship and not as tenants in common as parties of the second part, hereinafter called Grantors (the words "Grantor" and "Grantees" to include their respective heirs, successors and assigns where the context requires or permits).

W I T N E S S E T H that: Grantor, for and in consideration of the sum of TEN AND 00/100 DOLLARS (\$10.00) and other good and valuable considerations in hand paid at and before the sealing and delivery of these presents, the receipts whereof is hereby acknowledged, has granted, bargained, sold, aliened, conveyed and confirmed, and by these presents does grant, bargain, sell, alien, convey and confirm unto the said Grantees, as joint tenants and not as tenants in common, for and during their joint lives, and upon the death of either of them, then to the survivor of them, in fee simple, together with every contingent remainder and right of reversion, and to the heirs and assigns of said survivor, the following described property:

ALL THAT TRACT OR PARCEL OF LAND LYING AND BEING IN LAND LOT 119 OF THE 4TH DISTRICT AND 3RD SECTION OF BARTOW COUNTY, GEORGIA, AND BEING LOT 13, SECTION C, OF THE WILLIAM H. FELTON SUBDIVISION, AND BEING MORE PARTICULARLY DESCRIBED AS FOLLOWS:

BEGINNING AT AN IRON PIN LOCATED AT THE INTERSECTION OF THE WESTERN RIGHT-OF-WAY OF RICE ROAD WITH THE NORTHERN RIGHT-OF-WAY OF FELTON ROAD; THENCE SOUTH 89 DEGREES 1 MINUTES WEST ALONG THE NORTHERN RIGHT-OF-WAY OF FELTON ROAD AND PARALLEL TO THE SOUTHERN LAND LOT LINE OF LAND LOT 119 A DISTANCE OF 130 FEET TO THE SOUTHEASTERN CORNER OF SUBDIVISION LOT 12; THENCE NORTH 0 DEGREES 59 MINUTES WEST ALONG SAID SUBDIVISION LOT 12 A DISTANCE OF 165.9 FEET TO THE NORTHEAST CORNER OF SAID LOT 12; THENCE SOUTH 83 DEGREES 59 MINUTES FAST 130.98 FEET TO THE WESTERN RIGHT-OF-WAY OF SAID RICE ROAD; THENCE SOUTH 0 DEGREES 59 MINUTES EAST 150 FEET ALONG THE WESTERN RIGHT-OF-WAY OF RICE ROAD TO AN IRON PIN AND THE POINT OF BEGINNING.

A PLAT OF SAID SUBDIVISION BEING RECORDED IN PLAT BOOK 5, PAGE 53, OF THE BARTOW COUNTY, GEORGIA, RECORDS, TO WHICH PLAT REFERENCE IS HEREBY MADE FOR A MORE DEFINITE AND COMPLETE DESCRIPTION OF THE HEREIN PROPERTY.

5145157442 7067927936 PARTICIPANT ID

Return Recorded Document to: Christing R. Jenkins, LLC 10 South Erwin Street Cartersville, GA 30120 File No: 22920crj

BK:3501 PG:633

***THE INTEREST OF Dean McMillan HAVING BEEN TRANSFERRED BY OPERATION OF LAW UPON THE PASSING OF Dean McMillan ON 9-29-22 DATE, AS EVIDENCED BY THE ATTACHED DEATH CERTIFICATE ATTACHED HERETO AS EXHIBIT " ".

TO HAVE AND TO HOLD the said tract or parcel of land, with all and singular the rights, members and appurtenances thereof, to the same being, belonging, or in anywise appertaining, to the only proper use, benefit and behoove of the said Grantees, as joint tenants and not as tenants in common, for and during their joint lives, and upon the death of either of them, then to the survivor of them in FEE SIMPLE, together with every contingent remainder and right of reversion, and to the heirs and assigns of said survivor.

THIS CONVEYANCE is made pursuant to Official Code of Georgia Section 44-6-190, and it is the intention of the parties hereto to hereby create in Grantees a joint tenancy estate with right of survivorship and not as tenants in common.

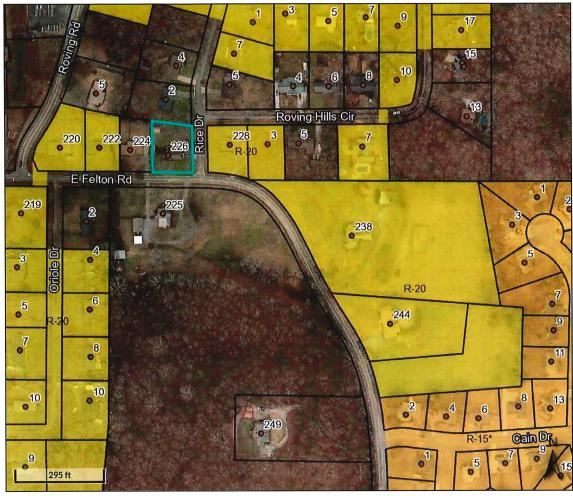
AND THE SAID Grantor will warrant and forever defend the right and title to the above described property unto the said Grantee against the claims of all persons whomsoever.

IN WITNESS WHEREOF, the Grantor has hercunto set grantor's hand and seal this day and year first above written.

Liple M. Strain (Seal)

Signed, sealed and delivered in the presence of in the presence of in the sealed and delivered in the presence of in the sealed and delivered in the presence of the sealed and delivered and delivered in the presence of the sealed and delivered and de RISTINA **Unofficial Witn** 'nb GE

(A) qPublic.net[™] Bartow County, GA





Legend



Parcel ID0078B-0006-011Sec/Twp/Rngn/aProperty Address226 W FELTON RD

Alternate ID 19617 Class Residential Acreage 0.46 Owner Address HUTH CHRISTOPHER ALLEN HUTH BRITTA LANE 226 W FELTON RD CARTERSVILLE, GA 30120

District Brief Tax Description Bartow County LL 119 D 4 LL 13 WILLIAM (Note: Not to be used on legal documents)

Date created: 3/17/2023

