

Tarde Hotel, 1940 (MG 362: 107-0027)



Just a reminder that we have online permitting. You can apply, pay fees, and check status! Here is the link. <u>Citizen Portal (iworq.net)</u>

# Monthly Community Development Report



January 2025



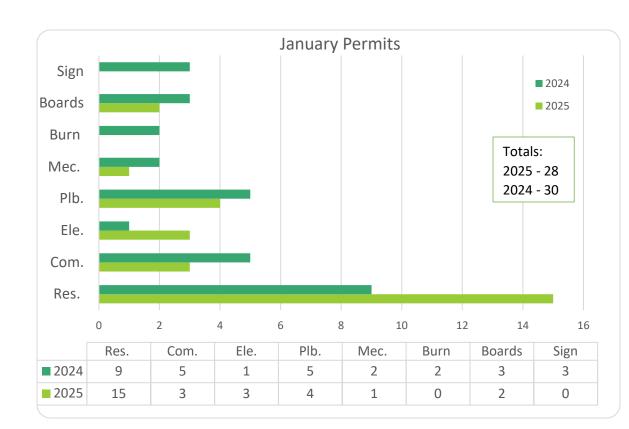
**Breana Soto** 



Pending Plan Review: 2

Approved and Issued: 12

Completed and Closed: 0





<u>2025</u> <u>2024</u>

Permit Fees \$40,605 \$15,631

## **Boards and Commissions**

	HLC	P&Z	ZBOA
Next Meeting Date	February 18	February 12	TBD
January Meeting Date and Items	January 21  No Meeting	January 8	No Meeting

### **UDO TIMELINE**

May 20, 2023: Release RFQ COMPLETED

July 17, 2023: Deadline for Submissions COMPLETED

August 7 – 11: Interviews (Tentative) COMPLETED

September 12, 2023: Award contract COMPLETED

September – October 2023: Project Kickoff COMPLETED

DNA Roundup – November 28<sup>th</sup> COMPLETED

Castroville Dreamin' Workshop – January 16th and 17th COMPLETED

Design Rodeo – March 27<sup>th</sup> and 28<sup>th</sup> COMPLETED


Code Rodeo – August 6<sup>th</sup> – 9<sup>th</sup> COMPLETED


Community Roundup – September 23<sup>rd</sup> COMPLETED

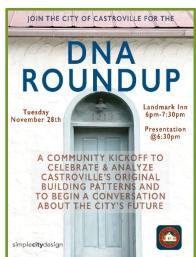
Code Walkthrough – December 10th COMPLETED


October 2024 – February 2025: Development Ordinances Update

February – March 2025: Development Ordinances Adoption
















CODE CREATION
BEGINS, MORE
MEETINGS TO
FOLLOW!



### **Projects**

#### <u>Castroville's Active Transportation</u> Grant

- **Image:** Enroll in Local Government Project Procedures Qualification for TxDOT
- Submit Qualifications Statement and Risk Assessment
   ■
   ■
   ■
   ■
   ■
   ■
   ■
   ■
   ■
   ■
   ■
   ■
   ■
   ■
   ■
   ■
   ■
   ■
   ■
   ■
   ■
   ■
   ■
   ■
   ■
   ■
   ■
   ■
   ■
   ■
   ■
   ■
   ■
   ■
   ■
   ■
   ■
   ■
   ■
   ■
   ■
   ■
   ■
   ■
   ■
   ■
   ■
   ■
   ■
   ■
   ■
   ■
   ■
   ■
   ■
   ■
   ■
   ■
   ■
   ■
   ■
   ■
   ■
   ■
   ■
   ■
   ■
   ■
   ■
   ■
   ■
   ■
   ■
   ■
   ■
   ■
   ■
   ■
   ■
   ■
   ■
   ■
   ■
   ■
   ■
   ■
   ■
   ■
   ■
   ■
   ■
   ■
   ■
   ■
   ■
   ■
   ■
   ■
   ■
   ■
   ■
   ■
   ■
   ■
   ■
   ■
   ■
   ■
   ■
   ■
   ■
   ■
   ■
   ■
   ■
   ■
   ■
   ■
   ■
   ■
   ■
   ■
   ■
   ■
   ■
   ■
   ■
   ■
   ■
   ■
   ■
   ■
   ■
   ■
   ■
   ■
   ■
   ■
   ■
   ■
   ■
   ■
   ■
   ■
   ■
   ■
   ■
   ■
   ■
   ■
   ■
   ■
   ■
   ■
   ■
   ■
   ■
   ■
   ■
   ■
   ■
   ■
   ■
   ■
   ■
   ■
   ■
   ■
   ■
   ■
   ■
   ■
   ■
   ■
   ■
   ■
   ■
   ■
   ■
   ■
   ■
   ■
   ■
   ■
   ■
   ■
   ■
   ■
   ■
   ■
   ■
   ■
   ■
   ■
   ■
   ■
   ■
   ■
   ■
   ■
   ■
   ■
   ■
   ■
   ■
   ■
   ■
   ■
   ■
   ■
   ■
   ■
   ■
   ■
   ■
   ■
   ■
   ■
   ■
   ■
   ■
   ■
   ■
   ■
   ■
   ■
   ■
   ■
   ■
   ■
   ■
   ■
   ■
   ■
   ■
   ■
   ■
   ■
   ■
   ■
   ■
   ■
   ■
   ■
   ■
   ■
   ■
   ■
   ■
   ■
   ■
   ■
   ■
   ■
   ■
   ■
   ■
   ■
   ■
   ■
   ■
   ■
   ■
   ■
   ■
   ■
   ■
   ■
   ■
   ■
   ■
   ■
   ■
   ■
   ■
   ■
   ■
   ■
   ■
   ■
   ■
   ■
   ■
   ■
   ■
   ■
   ■
   ■
   ■
   ■
   ■
   ■
   ■
   ■
   ■
   ■
   ■
   ■
   ■
   ■
   ■
   ■
   ■
   ■
   ■
   ■
   ■
   ■
   ■
   ■
   ■
   ■
   ■
   ■
   ■
   ■
   ■
   ■
   ■
   ■
   ■
   ■
   ■
   ■
   ■
   ■
   ■
   ■
   ■
   ■
   ■
- **⊠**-Create RFQ
- **⋈** Meet consultant about scope of work.
- **☒** Advanced Funding Agreement Resolution approval by City.
- **IXDOT** approves contract.
- ☐ Move forward with planning effort.

#### **Throughfare Plan**

- **⋈** Meet with County about alignment with County plans.
- Meet with TXDOT about alignment/ discrepancies with TxDOT plans.
- ✓ Meet with County engineer about suggestions from TxDOT.
- ☐ County has almost completed their thoroughfare plan, then City can complete based off their input.
- ☐ Bring to City Council for review.
- ☐ Make changes to plan per Council recommendation.
- ☐ Send out required public notifications.
- ☐ Bring to City Council for approval.

#### **Garcia Creek Report**

- ☑ Obtain & review data: Right of Entry,
  Records Search
- ☑ Field Survey: Field Data Collection,
  Digital Data Entry
- **Image:** Engineer Site Visit
- **☒** Hydraulic Modeling
- ☐ Channel/Slope Stability Analysis: Field Investigations, Lab Tests, Draft Eng. Reports
- ☐ Present report to council
- ☐ Start next phase of project

#### **Airport Zoning**

- **☑** Update zoning and regs
- **☒** Create GIS Portal for public review
- **☒** Present to Council for review
- □ Reach out to County for input No movement or input from County
- ☐ Create Joint Airport Zoning Board
- ☐ Review of zoning regulations by JAZB
- ☐ Public hearing for public input
- ☐ Adoption by City and County