| <u>Caution:</u> Known utility lines are shown in | N | Douglas Fast Network | Exchange: | Project: | log | | |
|--|-----|------------------------------------|---------------------------------|---------------|------------------------------|--|--|
| approx. locations only. Exact locations are to be determined by the contractor during construction. | W E | 2350 Aviation Dr.Roseburg, Oregon, | Route: WO#: L1000123102 | Sec: | County: Douglas Sec: Twp: | | |
| | Ś | | Description: COBURG WATER PLANT | Easement: | • | | |
| | | | | Scale: 1:3231 | | | |

Comments:

5000' TOTAL FEET OF 48F. 5100 LF OF 18/14 MICRODUCT. 2 BORE SHOTS: 210' AND 300'. PULL 1 1/4" HDPE AFTER BORING. THE REST WILL BE PLOWED 16" DEEP. UP TO 6 VAULTS. WILL LAY SECOND 865' PIECE OF 18/14 FOR CITY USE.

CRABTREE REVOCABLE TRUST 0 **4**1 PRIVATE ROA ×1603299605 PARR CHRISTIAN & SARAH 1603299601 1603299602 DENNIS DINIELSEN SURVIVORS TRUST CRABTREE REVOCABLE TRUST MCPHERSON RICHARD M **CRABTREE REVOCABLE TRUST** 1603280501 TRUST US WEVE GOT THIS TRUST 8 16032CRABTREE REVOCABLE TRUST CRABTREE REVOCABLE TRUST JONES DALE & CAROLE DC JONES ENTERPRISES LLC

Directions:

PARCELS ARE FOR REFERENCE ONLY. ALL UG WORK SHOULD BE ON CITY OF COBURG OWNED PROPERTY.

| A | Actual Footage: | | |
|---|-----------------|--|--|
| F | Reel Number: | | |
| | | | |
| | | | |



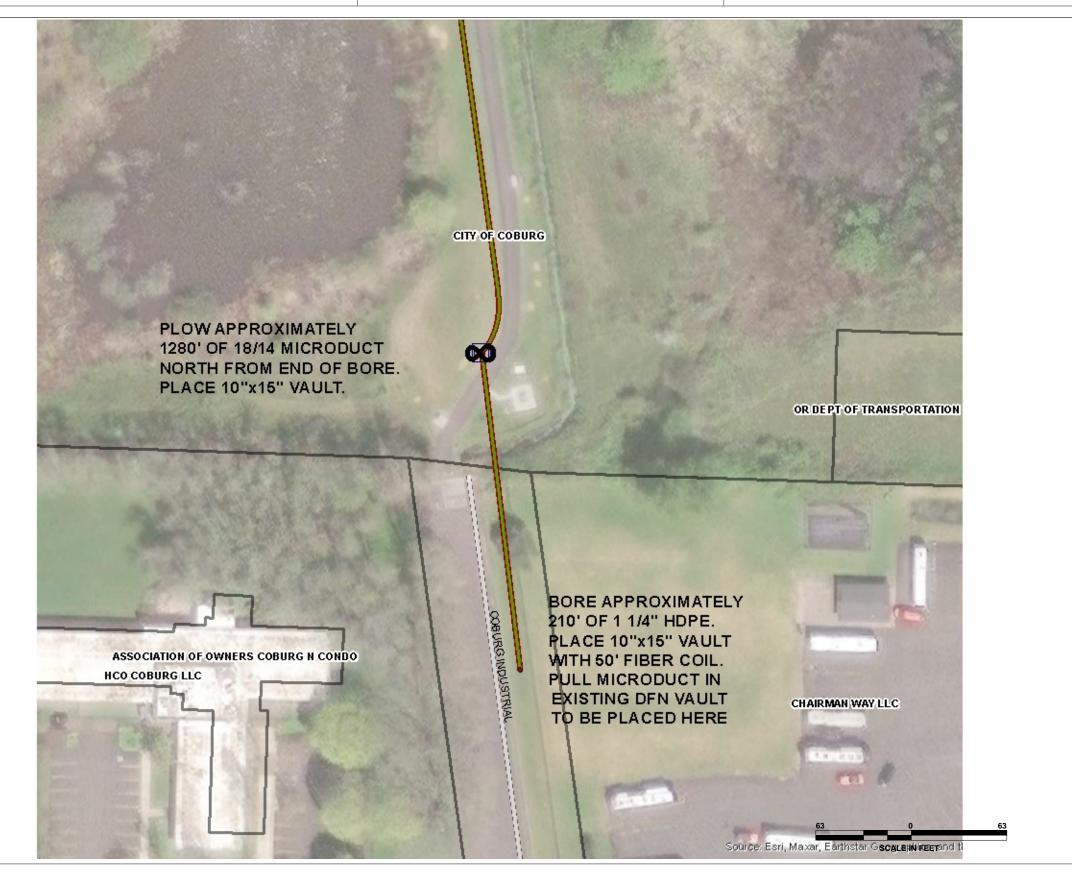
| <u>Caution:</u> Known utility lines are shown in approx. locations only. | W E S | Douglas Fast Network 2350 Aviation Dr. | Exchange: Route: | Project: County: Do | ıglas | |
|---|----------|---|---|------------------------|-------|--|
| Exact locations are to be determined by the contractor during construction. | | Roseburg, Oregon, | WO#: L1000123102 Description: COBURG WATER PLANT | Sec: Twp: Easement: | Rng: | |
| | | | | Scale: 1:757 | | |

Comments:

5000' TOTAL FEET OF 48F. 5100 LF OF 18/14 MICRODUCT. 2 BORE SHOTS: 210' AND 300'. PULL 1 1/4" HDPE AFTER BORING. THE REST WILL BE PLOWED 16" DEEP. UP TO 6 VAULTS. WILL LAY SECOND 865' PIECE OF 18/14 FOR CITY USE.

Directions:

PARCELS ARE FOR REFERENCE ONLY. ALL UG WORK SHOULD BE ON CITY OF COBURG OWNED PROPERTY.



| Actual | Footage: |
|--------|----------|
|--------|----------|

Reel Number:

| | Caution: Known utility lines are shown in | | Douglas Fast Network | Exchange: | Project: | | |
|---|---|-------------------|---------------------------------|-----------|---------------|------|--|
| | approx. locations only. | W E | 2350 Aviation Dr. | Route: | County: Doug | glas | |
| Exact locations are to be determined by the contractor during construction. | s s | Roseburg, Oregon, | WO#: L1000123102 | Sec: | Twp: | Rng: | |
| | | | Description: COBURG WATER PLANT | Easement: | Easement: | | |
| | 8.1.1.1 | | | | Scale: 1:1466 | | |

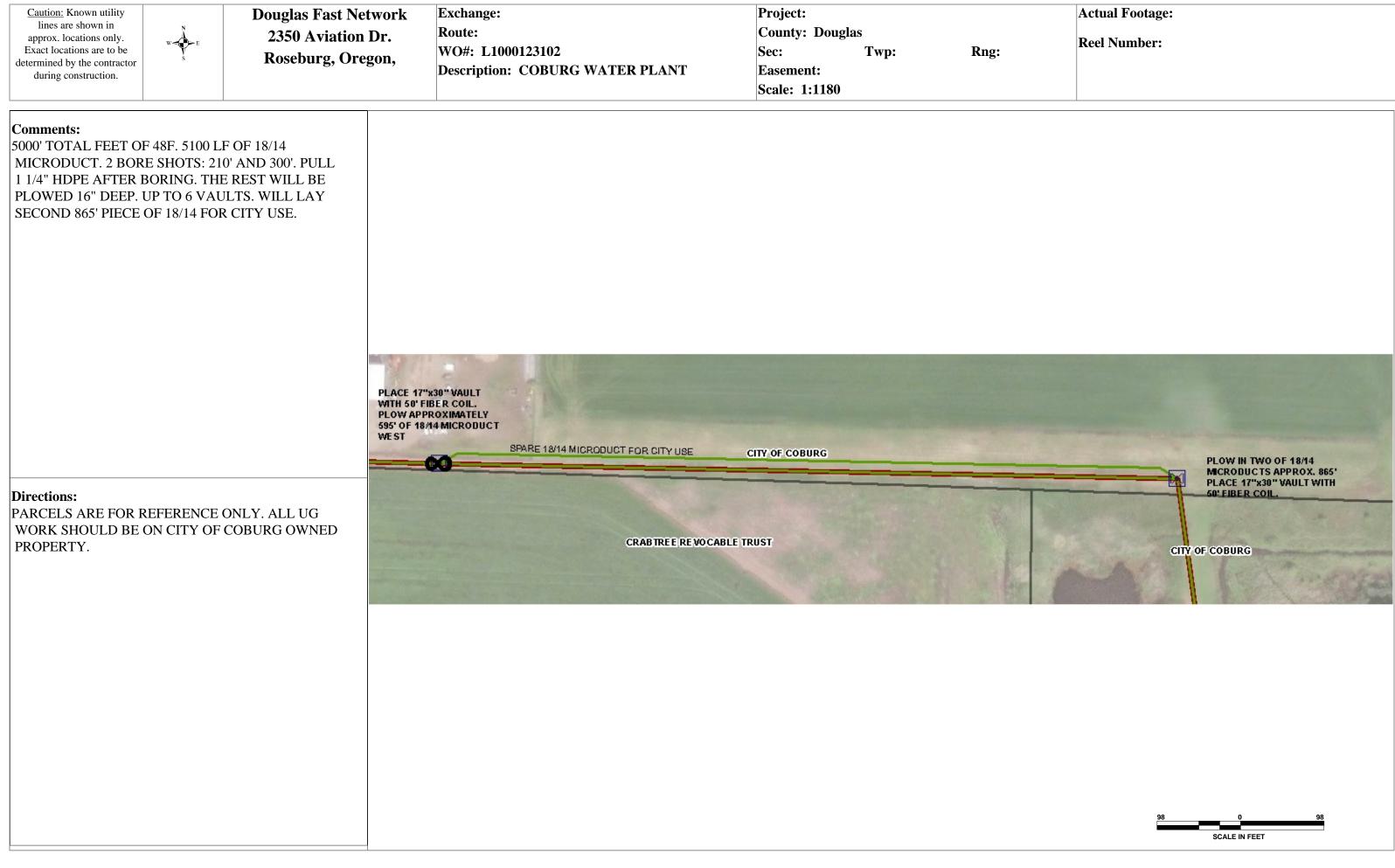
Comments: 5000' TOTAL FEET OF 48F. 5100 LF OF 18/14 **CITY OF COBURG** PLOW IN TWO OF 18/14 MICRODUCTS APPROX. 865' PLACE 17"x80" VAULT WITH 50' FIBER COIL. MICRODUCT. 2 BORE SHOTS: 210' AND 300'. PULL 1 1/4" HDPE AFTER BORING. THE REST WILL BE PLOWED 16" DEEP. UP TO 6 VAULTS. WILL LAY SECOND 865' PIECE OF 18/14 FOR CITY USE. **OR DEPT OF TRANSPORTATION Directions:** PARCELS ARE FOR REFERENCE ONLY. ALL UG CITY OF COBURG WORK SHOULD BE ON CITY OF COBURG OWNED PROPERTY.

Actual Footage:

Reel Number:



SCALE IN FEET



| Actual Footage: |
|-----------------|
| Reel Number: |

| Caution:Known utility lines are shown in approx. locations only. Exact locations are to be determined by the contractor during construction. $w = s$ s | Douglas Fast Network 2350 Aviation Dr. Roseburg, Oregon, | Exchange: Route: WO#: L1000123102 Description: COBURG WATER PLANT | Project: County: Douglas Sec: Twp: Easement: Scale: 1:822 | Rng: |
|--|--|--|---|----------------|
| Comments: 5000' TOTAL FEET OF 48F. 5100 LI MICRODUCT. 2 BORE SHOTS: 210 1 1/4" HDPE AFTER BORING. THE PLOWED 16" DEEP. UP TO 6 VAU SECOND 865' PIECE OF 18/14 FOR | 0' AND 300'. PULL E REST WILL BE JLTS. WILL LAY | CRABTREE REVOCABLE TRUST PLACE 10"X15" VAULT. VAULT TO BE TRAFFIC RATED. BORE APPRO XIMATELY 300' WEST. BORE IN 11/4" HDPE AND PULL MICRODUCT THOURGH | | CITY OF COBURG |
| Directions: PARCELS ARE FOR REFERENCE O WORK SHOULD BE ON CITY OF PROPERTY. | | | CRABTRE E RE VOCABLE T | RUST |

Actual Footage:


Reel Number:



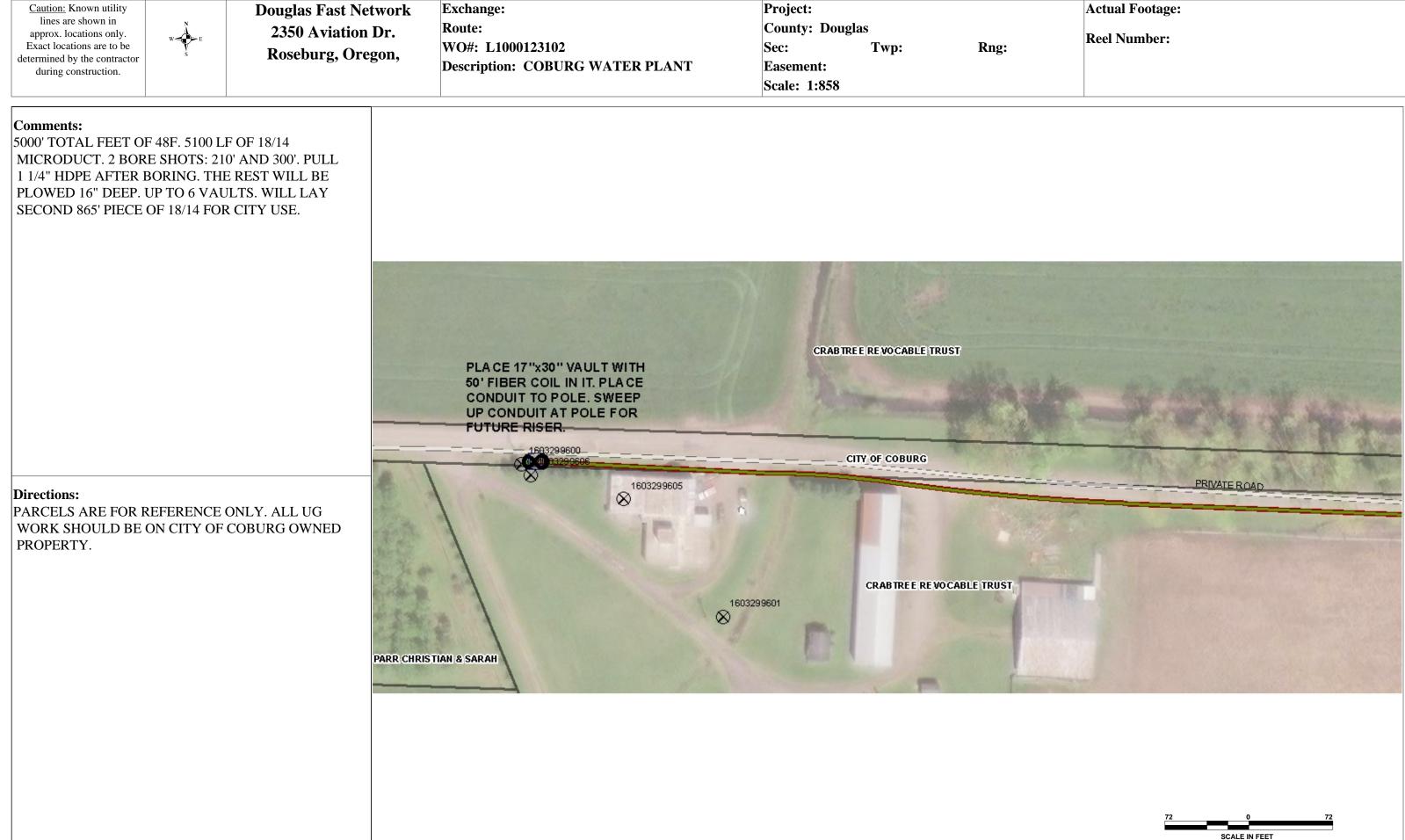
| <u>Caution:</u> Known utility lines are shown in approx. locations only. Exact locations are to be determined by the contractor during construction. | lines are shown in approx. locations only. Exact locations are to be termined by the contractor | | Dr. | Exchange: Route: WO#: L1000123102 Description: COBURG WATER PLANT | Project: County: Douglas Sec: Easement: Scale: 1:890 | Гwp: | Rng: |
|---|--|---|-----------------------------|--|--|------|------|
| Comments: 5000' TOTAL FEET OF MICRODUCT. 2 BOR 1 1/4" HDPE AFTER F PLOWED 16" DEEP. U SECOND 865' PIECE | E SHOTS: 210 BORING. THE JP TO 6 VAUI | ' AND 300'. PULL REST WILL BE LTS. WILL LAY | | | | | |
| Directions: PARCELS ARE FOR REFERENCE ONLY. ALL UG WORK SHOULD BE ON CITY OF COBURG OWNED PROPERTY. | | | PRIVATE ROAD CITY OF COBURG | CRABTREE R PLACE 10x15" VAU END OF BORE SHO CREEK. PLOW APP 980' WEST. | TCROSSING | | |
| | | 1 | CRABTREE | RE VOCABLE TRUST | | | |
| | | | | | | | |
| | | | | | | | |

Actual Footage:

Reel Number:



SCALE IN FEET



| | Actual Footage: | |
|--|-----------------|--|
|--|-----------------|--|