# Parks Safety Report 2023

Parks Board July 13, 2023



### Overview

1 Background

2 Definitions

3 System Summary

4 Graffiti Incidents Heat Map

- 5 Ranking by Activity
- 6 Park Walk-thru Analysis
- 7 CPTED Defined
- 8 Next Steps

### Background

- Parks and Recreation submitted a fiscal year 2024 budget supplement to pilot five (5) security cameras in parks with most reported incidents
- Parks Board requested parks safety update briefing to help provide informed feedback on proactive recommendations for parks
- Parks partnered with Customer Service and Police departments to collect additional data on parks






### Parks Safety and Nuisance Reporting

#### **Definitions**

- Self-initiated calls: describes police investigations or reports prompted by routine patrols
- **Citizen-initiated calls**: describes investigation requests and reports made by general public
- Crime reports: calls that resulted in policedocumented crime report
- Non-reportable crime reports: calls that did not classify as FBI-defined crime but were documented as violating local ordinance or having volatile qualities that may come up later
- **Trend**: denotes if call activity increased or decreased from 2021 to 2022
- **Priority demand ranking**: ranks by highest need or priority for safety resources in park system based on reporting data





### Parks Safety and Nuisance Reporting Summary

Park Name	Citizen	Self	Criminal	Non criminal	Graffiti	311	Trend	Rank
Bailey Lake (park/trail)	78	169	6	7	4	0		3
*Bartlett (park/trail)	13	4	*4	*?	5	0		4
Bark Park	7	0	0	0	0	1		15
Cedar Ridge	20	1	2	0	4	1		9
Centennial	17	22	2	2	2	0		5
Chisenhall Fields	114	172	17	4	0	0		1
Cindy	8	2	0	0	2	0		12
Clark	4	0	0	0	1	0		17
Claudia	6	0	2	0	4	0		10
Elk Ridge	5	0	1	0	1	0		13
Heberle (park/trail)	4	0	0	0	10 (5/5)	0		16
Hidden Creek Softball	11	15	1	0	0	0		8
Meadowcrest	11	7	1	0	2	0		11
Mistletoe Hill	15	5	5	0	2	0		6
Oak Valley North/South	27	3	3	0	3	0		7
Shannon Creek	0	0	0	0	1	0		19
Prairie Timber	0	0	0	0	0	0		21
Veterans Plaza	0	1	0	0	0	0		18
Wakefield Heights	7	0	0	1	0	0		14
Warren	60	83	8	8	5	2		2
Willow Creek	1	0	0	0	0	0		20



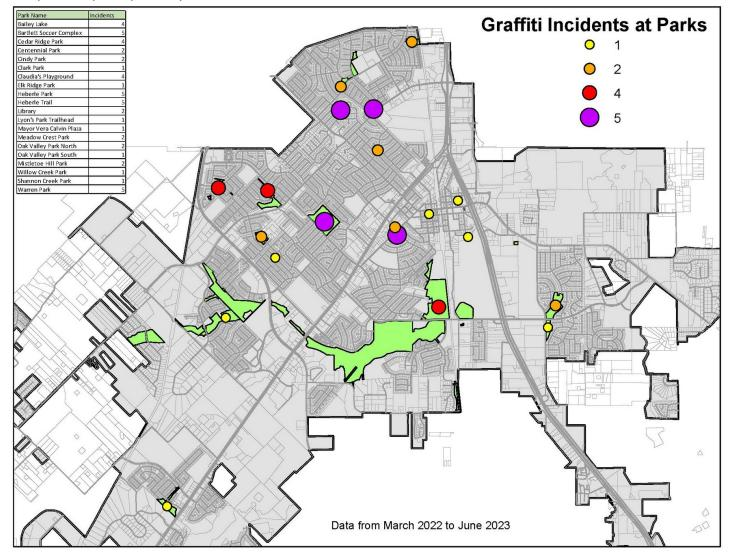
Police report data from 2021 and 2022; traffic, mark-outs, etc. calls removed. Parks graffiti data tracked in work order system from March '22 thru June '23. 311 data from March '23 launch date thru June '23.

\*Difficult to differentiate which of total of 20 crime and 12 non-crime reports transpired inside the BRiCk as it has the same address as the park. Most calls were distinguished through description.

5

### Park Graffiti Incidents Map: March '22 thru June '23


Green parcels indicate park property



### What is CPTED?

#### Crime Prevention Through Environmental Design

- Multi-disciplinary approach of crime prevention through built and natural elements.
- Aims to reduce victimization, deter offender actions, build community, reduce crime and promote feelings of safety and security.
- Comprehensive safety inspection that may require several weeks to complete in correlation with size of site Source: International CPTED Association
  Burleson Police Department
- Conducted brief walk-thru analysis at priority sites to determine if comprehensive CPTED analysis is warranted or necessary



### Priority Target Parks for Walk-thru Analysis

Conducted by Burleson Police Department



**Chisenhall Fields** Warren Park 2 Bailey Lake Park 3 Bartlett Park 4 Centennial Park 5 Mistletoe Hill 6



#### Chisenhall Fields: completed 07/03/23

- Heavy brush/landscaping sight obstructions
- No address identifiers
- Some security concerns with buildings Key control/accountability concerns: recommend changing locks and increasing control measures for issuing to partner organizations.
- CPTED recommended: Priority #2



#### Warren Park: completed 07/03/23

- No address identifier
- Landscaping allows good visibility
- Lighting concerns: currently push-button, pathways could use more lighting, etc.
- No video surveillance
- CPTED recommended: Priority #3



#### Bailey Lake: completed 07/03/23

- No address identifier
- Landscaping obstruction concerns
- No video surveillance
- Limited lighting concerns
- CPTED recommend: Priority #1





#### Bartlett Park: completed 07/05/2023

- Landscaping allows good sightlines
- No park monument sign
- No bollards at splash pad paths
- Limited lighting at playground
- CPTED not recommended at this time BPD will conduct follow-up walk-thru with Parks staff



#### Centennial Park: completed 07/05/2023

- Landscaping provides good sightlines
- No address identifier or park ID sign Parks will be installing monument signage soon
- Some lighting concerns
- Lighting and irrigation control boxes unlocked
  - need to better secure
- CPTED not recommended at this time but BPD will conduct follow-up walk-thru with Parks staff





#### Mistletoe Hill Park: completed 07/05/2023

- Landscaping sightlines good
- No name or address identifier Parks will be installing monument signage soon
- No lighting at playground and trail
- No video surveillance
- CPTED not recommended at this time but BPD will conduct follow-up walk-thru with Parks staff





### Next Steps

#### Walk-thru findings:

- May be used to prioritize security camera locations: \$25,000 recommended for 5 cameras for FY 2024
- May be used to prioritize next phases of park monument signs: budgeted \$60,000/year in CIP
- May be used to propose future security lighting CIP budget request if Board and Council would like staff to explore
- All other items can be accommodated within existing operating budgets for Parks and Athletics
  CPTED
- Priority #1: Bailey Lake
- Priority #2: Chisenhall Fields
- Priority #3: Warren Park
- Estimated completion of CPTED analysis for priority sites is approximately 10–12 months and will be conducted in order of priority





## Feedback?

