BEAUFORT COUNTY SC- ROD

BK 02724 PGS 1787-1801 DATE: 05/21/2008 03:14:31 PM

INST # 2008031760 RCPT# 545125

15 pb 21 d Burd 12 sy s STATE OF SOUTH CAROLINA COUNTY OF BEAUFORT

NINTH AMENDMENT TO DEVELOPMENT AGREEMENT AND CONCEPT PLAN BUCKWALTER TRACT

This Ninth Amendment ("Ninth Amendment") To Development Agreement and Concept Plan is made and entered into this 25 day of February, 2008, by and among the Town of Bluffton, South Carolina ("Town"), INDIAN HILL ASSOCIATES, LLC ("Indian Hills"), a South Carolina limited liability company, its successors and assigns, and University Investments, LLC ("University Investments"), a South Carolina limited liability company.

)

)

)

)

Whereas, the Town and the Owner did enter a certain Development Agreement ("Development Agreement"), dated April 19, 2000, which Development Agreement, as amended, governs the use and development of a tract of land known as the Buckwalter Tract, originally containing approximately 5,680 acres of land, more particularly described in the Development Agreement and amendments thereto; and,

Whereas, concurrently with the entering of the Development Agreement, the Town of Bluffton annexed the Buckwalter Tract into the Town boundaries and granted Concept Plan zoning to the Buckwalter Tract, all as more particularly described in the Annexation Petition and the Concept Plan for Buckwalter Tract, adopted April 19, 2000; and,

Whereas, subsequent to the entering of the original Development Agreement and Concept Plan, as above referenced, the Town has approved eight amendments to the Buckwalter Tract Development Agreement and Concept Plan to add additional property thereto, the first such amendment having added 11.721 acres formerly owned by Robertson, and the second such amendment having added 43.48 acres, and 55 units of residential density, being land formerly owned by Johnson, said previous amendments being recorded in Deed Book 1599 at Page 1149, and Deed Book 1709 at Page 440. respectively, in the Office of the Register of Deeds for Beaufort County, South Carolina; and, a third amendment having added approximately 173.62 acres, more or less, and 600 units of residential density and 90 acres of General Commercial, as recorded in Deed Book 2256 at Page 189 in the Office of the Register of Deeds for Beaufort County, South Carolina, and a fourth amendment adding property to Buckwalter, said property being generally known as Phase III of Rose Dhu Plantation, said amendment being recorded in Deed Book 2256 at Page 204, in said Official Records; and a fifth amendment adding property to Buckwalter, said property being generally known as a 58.85 acres parcel known as the Graves Parcels, said amendment being recorded in Deed Book 2305 at Page 410, in said Official Records; and a sixth amendment having added property to Buckwalter, said property consisting of 2.687 acres known as the Jacoby Tract, said amendment being recorded in Deed Book _____ at Page _____, in said

1

Official Record; and a seventh amendment adding property to Buckwalter, said property being generally known as a 6.5 acre tract, said amendment being recorded in Deed Book <u>2671</u> at Page <u>2260</u> in the Official Records; and an Eighth Amendment adding density units to Buckwalter Place within the Buckwalter Concept Plan, said Amendment being recorded in Deed Book <u>at Page — in said Official Records; and</u>

Whereas, Indian Hills is the owner of a 163-acre tract of land ("Willow Run Tract") more fully referred to in that certain Development Agreement recorded between the Town of Bluffton and Indian Hills Associates, LLC recorded March 31, 2003, in Official Records Book 1736 at Page 2063 ("Indian Hills") for Willow Run Planned Unit Development ("Willow Run") which is adjacent to the Buckwalter Tract and which is hereby being incorporated into the Buckwalter Concept Plan and Development Agreement hereby; and

Whereas, University Investments is the Owner of certain lands within the existing Northern and Eastern Tracts of the Buckwalter Concept Plan; and

Whereas, the Town and Indian Hills desire that Willow Run be incorporated into the adjacent Buckwalter Concept Plan and Development Agreement, together with amended development rights as described herein, so that Willow Run shall become fully integrated into the Buckwalter Development Agreement and Concept Plan; and,

Whereas, the Town and University Investments desire to redesignate certain properties formerly designated as residential (as part of the Northern and Eastern Tracts) to a commercial designation as part of Buckwalter Commons, as more particularly provided below; and

Whereas, to facilitate traffic flow into Buckwalter and to alleviate the currently over-burdened intersection of Buckwalter Parkway at U.S. Hwy. 278, the Town is requiring Indian Hills, when right-of-way is available in accordance with the terms herein, to provide a new intersection and three-lane roadway from U.S. Hwy. 278 to the Bluffton Parkway, across lands of University Investments, as one of several conditions for the Town to incorporate Willow Run as more fully provided below;

Now, Therefore, for good and valuable consideration, the receipt and sufficiency whereof being hereby acknowledged, the Town, University Investments, and Indian Hills do hereby agree as follows:

- 1. <u>Recitals</u>. The above recitals are hereby incorporated herein by reference.
- 2. <u>Amendment of Development Agreement</u>. That certain Development Agreement, dated April 19, 2000, and recorded in Official Records Book 1288 at Page 1 in the Office of the Register of Deeds for Beaufort County, South Carolina, as previously amended, is hereby further amended, so that

Willow Run described more fully in Exhibit "A" hereto is included in the Legal Description of the Buckwalter Tract, and Exhibit "B" to the Development Agreement is hereby so amended. The effect of this Amendment is to add Willow Run described in Exhibit "A" hereto, as depicted on the plat attached as Exhibit "B" hereto, to the terms and coverage of the Development Agreement, as previously amended, as fully and completely as if said property had been originally included under Exhibit "B" to the Development Agreement, including subsequent Amendments thereto, and further, to approve the Amended Concept Plan attached hereto as Exhibit "C," to designate land uses as provided below of the Willow Run property and certain lands of University Investments, under the terms set forth below.

- 3. Land Use Designation/Density (Willow Run). The Willow Run Tract (hereafter referred to as "Willow Run Tract"), as described on Exhibit "A" attached hereto, is hereby added to the Buckwalter Concept Plan and designated as 163 acres of additional Buckwalter Commons Tract as depicted on the Amended Concept Master Plan attached hereto as Exhibit "C." Development within the Willow Run Tract shall be governed by the Zoning Regulations (as defined in the Buckwalter Development Agreement), and by the Amended Concept Plan, attached hereto as Exhibit "C." Specifically, the land uses and development standards applicable to Buckwalter Commons (except as otherwise provided herein) shall control development within the Willow Run Tract, as set forth in the original Concept Plan and Development Agreement (as previously amended), including mixed use development with neo-classical design, retail and restaurants interspersed with hotels and residential pods. The parties agree that development site design will incorporate pedestrian friendly, walkable community principles and avoid monotonous architectural features and corporate franchise designs, said principles to be demonstrated at the Master Plan approval stage.
- 4. <u>Application of Tree and Landscape and Highway Corridor Overlay District</u> <u>Ordinances.</u>

(a) It is agreed and understood that the Bluffton Tree and Landscape Ordinances, as amended, shall apply to the development of the Willow Run Tract based upon the entire boundaries of the Property as the development ("Disturbed") area for purposes of replacement calculations and otherwise. It is expressly agreed, however, that the Town will work with Developer to allow for removal of crop pines in exchange for hardwoods, denser buffers, and more sophisticated landscaping. Canopy trees in the parking areas will be required. The vast majority of existing specimen trees are within the wetlands and will be protected. (b) The Owner and Developers, and their respective heirs, successors, and assigns shall comply with the provisions of the Town of Bluffton Highway Corridor Overlay District for Bluffton Parkway, which will apply to both the Willow Run and University Investments properties which are subject to this Amendment. It is expressly understood that U.S. Highway 278 highway corridor standards continue to apply where appropriate.

(c) Where single family residential developments abut the perimeter of the Buckwalter Commons tract, there shall be an additional fifty (50) foot separation between the existing buffer and any buildings over thirty five (35) feet in height.

- 5. <u>Stormwater Ordinance Application</u>. The parties hereto confirm that the Bluffton Stormwater Ordinance, Ordinance # 2007 05 will apply to both the Willow Run and University Investments properties which are subject to this Amendment.
- 6. Land Use Designation/Density (University Investments). Certain lands within the Buckwalter Concept Plan Area, formerly designated as portions of the Northern and Eastern Tracts, are hereby redesignated as additional Buckwalter Commons Tract, as depicted on the Amended Concept Master Plan attached hereto as Exhibit "C." Development within the 115 acres of newly designated Buckwalter Commons shall be governed by the Zoning Regulations (as defined in the Buckwalter Development Agreement), and by the Amended Concept Plan, as attached hereto as Exhibit "C." Specifically, the land uses and development standards applicable to Buckwalter Commons shall control development within said areas, as set forth in the original Concept Plan and Development Agreement (as previously and herein amended). The parties further agree that development site design will incorporate pedestrian friendly, walkable community principles and avoid monotonous architectural features and corporate franchise designs, said principles to be demonstrated at the Master Plan approval stage.
- <u>Density for Willow Run Tract</u>. The Willow Run Tract shall be developed in accordance with the Zoning Regulations as modified hereby. All references are to the Amended Concept Plan attached hereto and marked Exhibit "C."
 - (a) Parcel A and B of Willow Run Tract shown on Exhibit "C" attached hereto, now designated as Buckwalter Commons, shall consist of one hundred twenty-five (125) acres with allowed nonresidential land uses and density as provided under the Zoning Regulations and Amended Concept Plan,

plus allocated density for up to two (2) 150-unit hotels and 220 residential dwelling units.

- (b) Parcel C of Willow Run Tract shown on Exhibit "C" attached hereto, now designated as Buckwalter Commons, shall consist of thirty-seven (37) acres with allowed nonresidential land uses and density as provided under the Zoning Regulations and Amended Concept Plan, plus allocated density for 40 residential dwelling units.
- 8. Current and Future Donation of Residential Density (Willow Run Tract). As a condition of the Town's consent to enter into this Amendment, Indian Hills hereby agrees to donate to the Town the development rights for two hundred forty (240) residential dwelling units that had been previously allocated to the Willow Run Tract under the original Willow Run Development Agreement. Indian Hills shall assign and transfer to the Town's Development Rights Bank the development rights for the two hundred forty (240) residential dwelling units upon the date of execution hereof and shall have no further claim, right or interest therein
- 9. Donation for Affordable Housing/Municipal Site (Willow Run Tract.) As a condition of the Town's consent to enter into this Amendment, Indian Hills agrees to donate to the Town 3.77 acres (including 1.27 wetland acres) within Parcel C of the Willow Run Tract for affordable housing ("Affordable Housing Site"). In addition, Indian Hills agrees to donate to the Town 8.0 acres within Parcel C for a Municipal Site ("Municipal Site") for municipal purposes. The Municipal Site shall be high ground. The donation of the Affordable Housing Site and the Municipal Site shall be made within two (2) months of the effective date of this Ninth Amendment. The location of each Site shall be agreed upon by the Owner of Parcel C and the Town. The Municipal Site may be used for other purposes provided such alternate uses are compatible with the other land uses within Parcel C.
- 10. Donation of Residential Density (University Investments). As a condition to enter into this Agreement, University Investments hereby agrees to donate to the Town's Development Rights Bank the development rights for ninety (90) residential dwelling units that are currently assigned to the Northern Tract under the original Concept Plan. University Investments shall assign and transfer to the Town the development rights for the ninety (90) residential dwelling units upon the date of execution hereof and shall have no further claim, right or interest therein.
- 11. <u>Bluffton Parkway Connector Right-of-Way and Construction</u>. Indian Hills acknowledges that a primary reason for the Town's willingness to enter

into this Ninth Amendment to the Buckwalter Development Agreement and to amend the Concept Master Plan for Buckwalter Planned Unit Development, is to lessen the traffic impact on U.S. Hwy. 278 through the planned interconnection of a roadway network ("Connector Road") through the Buckwalter Tract from U.S. Hwy. 278 to the Bluffton Parkway. Accordingly, in consideration of the agreements contained herein, when the required eighty foot (80') right-of-way is made available, through grant of right-of-way easement, the Connector road shall be constructed from Hwy. 278 to the southern boundary line of Parcel C at the time of development of Parcel B (Phase 1). The construction of Phase 1 shall begin at the time a final development permit is issued for all or any portion of Parcel B. When the required eighty (80') foot right-of-way is made available, through the grant of right-of-way easement, the Connector Road shall be extended from the southern boundary line of Parcel C to the Bluffton Parkway at the time of development of Parcels A and C (Phase 2). The construction of Phase 2 shall begin at the time a final development permit is issued for all or any portion of Parcels A and C, provided that the Bluffton Parkway is realigned and constructed in accordance with Exhibit "C." The Connector Road shall consist of an eighty foot (80') right-ofway and include three twelve (12^3) foot lanes with an ten (10^3) foot pathway wherever possible as determined by the Town of Bluffton. The Connector Road shall be built by Indian Hills, its successors and/or assigns, in accordance with all applicable standards of the South Carolina Department of Transportation (SCDOT). The traffic signalization at the proposed road's intersection with U.S. Hwy. 278 and Bluffton Parkway shall be paid for by Willow Run or its successor. The owner(s) of the Willow Run Tract as described on Exhibit "A" shall have the right to construct access roads into the respective properties at locations agreed to by Indian Hills, the Town and other appropriate governmental entities as the case may be. The Woodbridge Tract shall also be given access to Bluffton Parkway at locations agreed to by University Investments, the Town and the South Carolina Department of Transportation (SCDOT).

- 12. <u>Existing Access.</u> In addition to the Connector Road provided for in Paragraph 10 above, Indian Hills shall have the right to construct the right-in/right-out into the Property from U.S. Hwy. 278 as depicted on the original Concept Plan for Willow Run Planned Unit Development. The "right in, right out" access shall be subject to the approval of the South Carolina Department of Transportation (SCDOT).
- 13. <u>Municipal Site Designation and Exchange (University Investments).</u> University Investments, the Town and Indian Hills hereby agree that the Town shall have the right to exchange the 8 acre Municipal Site referenced in paragraph 9 above, located in Parcel C of Willow Run Tract, for a five

(5) acre tract within the former Eastern Tract area of the Buckwalter Concept Plan, said tract to be provided to the Town by University Investments in exchange for the eight (8) acre tract. The five (5) acre tract shall be provided within six (6) months of the execution hereof, or sooner upon reasonable notice from the Town and completion of the exchange transaction. The tract shall be composed of five (5) acres of non-wetland property, to be located with convenient access to the proposed Bluffton Parkway, west of the Bluffton Parkway connector referred to in Paragraph 11 of this Agreement, east of the Buckwalter Parkway and north of the proposed Bluffton Parkway section 5B. The specific location will be agreed upon between the Town and University Investments. The use of the five-acre parcel will not be limited to municipal purpose, but will be considered to have commercial designation consistent with Buckwalter Concept Plan (allowing approximately 50,000 square feet of commercial development.) In the event that the tract of land agreed to will not be accessible at the time of donation and at such time as the Town is in need of and prepared to construct a municipal facility on that site, University Investments will be responsible for construction of a temporary roadway for access to the site to and from the Buckwalter Parkway. The road will be constructed to such specifications as to ensure its integrity until such time as the property has access to the Bluffton Parkway or the connector. The road shall be a 25-foot wide two-lane, stabilized and compacted gravel road for use during construction, and suitable for asphalt finishing. Road design specifications will be subject to approval by the Town.

14. Public Roadway Dedication.

(a) University Investments agrees to donate to the Town a right-ofway of <u>eighty (80')</u> feet in width, from US Highway 278 to the future Bluffton Parkway right-of-way, the approximate location of which rightof-way being shown and designated on the Amended Buckwalter Concept Plan attached hereto as Exhibit "3," under terms and conditions more fully set forth in Paragraph 11 above.

(b) Upon final determination of the route for 5B of the Bluffton Parkway, University Investments will enter into a good faith of negotiations with the Town of Bluffton and Beaufort County regarding compensation for the 5B right-of-way. It is understood and agreed that if the final routing of 5B of the Bluffton Parkway is acceptable to the Town, County and affected property owners (specifically University Investments), the right-of-way will be donated.

15. <u>Administrative Fees for Professional Assistance</u>. Indian Hills and the Town agree that upon the closing of the sale of the first sixty (60) acres of Willow Run to any non-related third party developer, Indian Hills shall pay to the Town the sum of One Thousand Three Hundred Fifty and

No/100 (\$1,350.00) Dollars per acre for all of the acreage within the Willow Run Tract (plus appropriate CPI increases) to assist the Town with its increased costs for additional administrative staff in the planning and permitting of the new addition to Bluffton Commons.

- 16. <u>Beaufort County School District Donation</u>. University Investments agrees to collaborate with the Town to provide in-kind donations and/or services such as, but not limited to up to fifty thousand (50,000) cubic yards of type A/B soil, in support of school sites within the Town of Bluffton.
- 17. <u>Termination</u>. Consistent with the terms and provisions contained herein, it is expressly agreed and understood that the Development Agreement for Willow Run Planned Unit Development between Indian Hills and the Town dated March 17, 2003, as recorded in Official Records Book 1736 at Page 2063, is hereby terminated fully and completely and in lieu thereof the effect of this Amendment is to add the Willow Run Tract to the terms and coverage of the Buckwalter Development Agreement between S.P. Forests, L.L.C. and the Town of Bluffton, South Carolina, originally dated April 19, 2000, as amended. Indian Hills and its successors and assigns shall be bound by all of the terms, provisions and conditions of the Development Agreement as amended and consented to by Indian Hills or its successors and assigns, that particularly pertain or effect Willow Run Tract as described on Exhibit "A."
- 18. <u>Consistency with Comprehensive Plan</u>. The Town confirms that the matters contained herein are consistent with the Comprehensive Plan of the Town of Bluffton and consistent with long range planning for the Town, wetland protection, and other planning goals.

In Witness Whereof, the parties hereby set their hands and seals, effective the date first above written.

TOWN OF BLUFFTON, SOUTH WITNESSES: CAROLINA By: 4 Its: Town Manager Attest STATE OF SOUTH CAROLINA ACKNOWLEDGMENT COUNTY OF BEAUFORT I, Carpenter, Notary Public for South Carolina do hereby certify that William Workkun on behalf of Town of Bluffton, South Carolina, personally appeared before me this day and acknowledged the due execution of the foregoing instrument. Witness my hand and seal this the $\frac{4}{2}$ day of Fibruary, 2008.

Notary Public for South Capalina My Commission Expires: 4. 29, 2012

4.

INDIAN HILLS ASSOCIATES, LLC, a WITNESSES: South Carolina limited liability company an Mathews B۱ Its: MARAGEA

STATE OF SOUTH CAROLINA)

COUNTY OF BEAUFORT

ACKNOWLEDGMENT

I, KOUDA. KUUSE, Notary Public for South Carolina do hereby certify that <u>POUL</u> E. <u>SCHOSSEC</u> on behalf of Indian Hills Associates, LLC, personally appeared before me this day and acknowledged the due execution of the foregoing instrument.

)

Witness my hand and seal this the day of February, 2008.

Notary Public for South C

My Commission Expires: 11-4-2015

WITNESSES:	UNIVERSITY INVESTMENTS, LLC, a South Carolina limited liability company
Karon B. Murphy	By:
	Its: Monager
STATE OF SOUTH CAROLINA)) ACKNOWLEDGMENT
COUNTY OF BEAUFORT) ⁵³ IRO Notary Public for South
1, <u>Stephen</u> SPIN, Notary Public for South Carolina do hereby certify that <u>John P. Reed</u> on behalf of University Investments, LLC, personally appeared before me this day and acknowledged the due execution of the foregoing instrument.	
Witness my hand and seal th	is the <u>20</u> day of Echrusry, 2008.
A	

Notary Public for South Carolina My Commission Expires: 3.3.7.0.7

. . .

Exhibit "A"

LEGAL DESCRIPTION WILLOW RUN PUD, BLUFFTON SOUTH CAROLINA

All that certain property lying and being in Beaufort County, South Carolina, containing 162.636 acres, more or less, as shown on a plat prepared by T-Square Group, Inc., Forest F. Baughman, PLS No. 4922, dated July 25, 1995, prepared for Rose Schlosser and Paul Schlosser, said property being composed of Parcel 1, Parcel 2, and Parcel 3 as depicted thereon, and being more particularly described as follows:

Parcel 1. Commencing at a point being the intersection of the southern right of way of US Highway 278 and Parcel 3, having latitude 32°17'22" N longitude 80°54'02"W thence S 04°35'39"W for a distance of 524.87' to a point; thence N 87°51'25"W for a distance of 564.89' to a point; thence N 87°44'15"W for a distance of 264.40' to the Point of Beginning; thence S 11°56'50"E for a distance of 2723.49' to a point; thence S 76°32'25"W for a distance of 470.07' to a point; thence N 11°56'45"W for a distance of 2845.96' to a point; thence N 89°48'00"E for a distance of 201.60' to a point; thence S 87°44'03"E for a distance of 281.06' to the Point of Beginning, containing 30.0661 acres more or less.

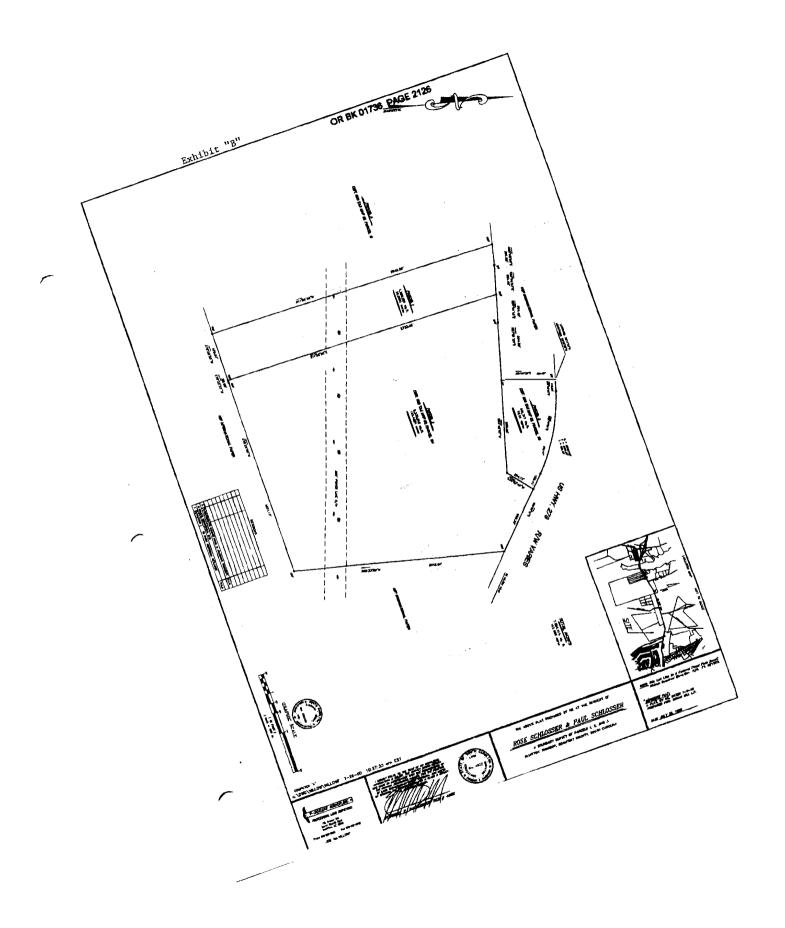
Parcel 2. Commencing at a point being the intersection of US Hwy 278 and Parcel 3, having latitude $32^{\circ}17'22''N$ and longitude $80^{\circ}54'02''W$. Thence along the southern right of way of US Hwy 278 S $86^{\circ}40'15''E$ for a distance of 118.56 to a curve having a radius of 1876.76', a length of 819.15', a chord bearing of S 73°10'59''E, a chord distance of 812.67' to a point thence S 59°26'37''E for a distance of 165.41' to the Point of Beginning; thence S 59°26'37''E for a distance of 655.29' to a point; thence S 00°33'00''W for a distance of 2042.59' to a point; thence S 76°29'00''W for a distance of 1924.17' to a point; thence S 76°32'25''W for a distance of 20.00 to a point; thence N 11°56'50''W for a distance of 2723.49' to a point; thence S 87°44'15''E for a distance of 264.40' to a point; thence S 87°51'25'' for a distance of 564.89' to a point; thence S 87°48'07E'' for a distance of 900.05' to a point; thence N 38°03'49''E for a distance of 294.17' to the Point of Beginning, containing 122.4291 acres more or less.

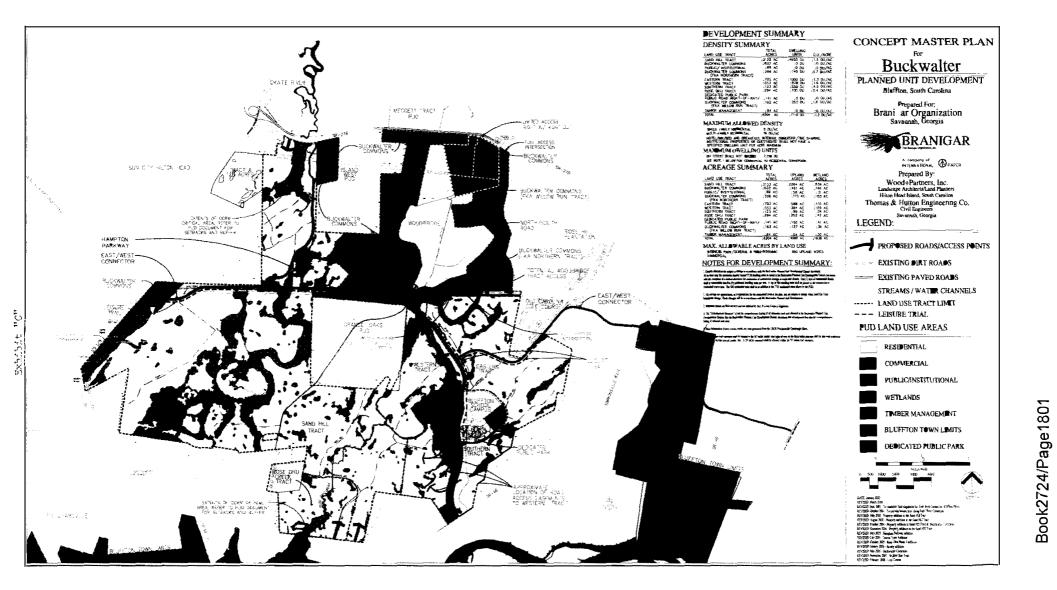
Parcel 3. Commencing at a point being the intersection of US Hwy 278 and Parcel 3, having latitude 32°17'22"N and longitude 80°54'02"W, which point is the Point of Beginning; thence along the southern right of way of US Hwy 278 S 86°40'15"E for a distance of 118.56' to a curve having a radius of 1876.76', a length of 819.15', a chord bearing of S 73°10'59"E, a chord distance of 812.67' to a point; thence S 59°26'37"E for a distance of 165.41' to a point; thence S 38°03'49"W for a distance of 294.17' to a point; thence N

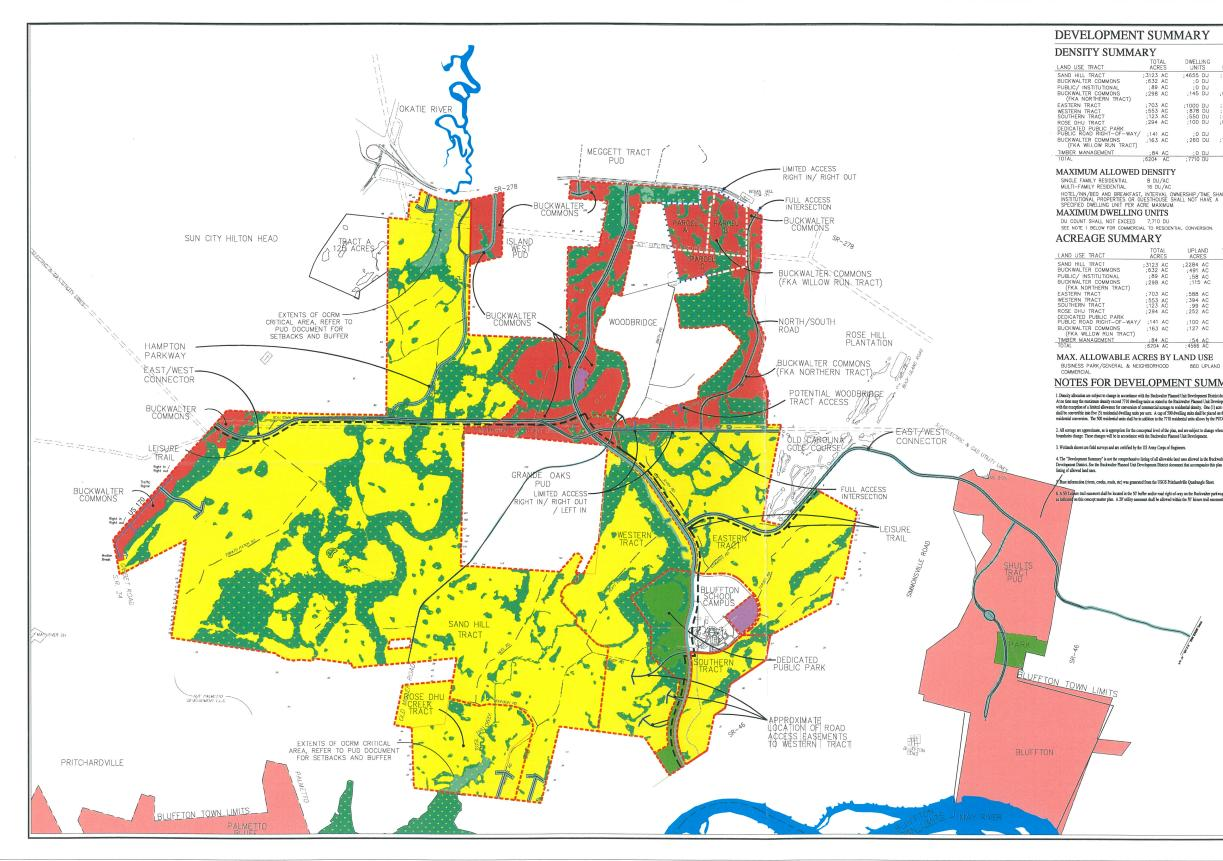
)

87°48'07W" for a distance of 900.05' to a point; thence N 04°35'39"E for a distance of 524.87' to the Point of Beginning and commencing containing 10.14 acres more or less.

In case of any discrepancy between the above referenced metes and bounds description and the above referenced plat, the plat shall control.







	CONCEPT MASTER PLAN
D.U./ACRE_	For:
;1.5 DU/AC	Buckwalter
;0 DU/AC ;0.7 DU/AC ;1.3 DU/AC	PLANNED UNIT DEVELOPMENT
:1.3 DU/AC :1.6 DU/AC :4.5 DU/AC :0.4 DU/AC	Bluffton, South Carolina
;0 DU/AC ;1.6 DU/AC	Prepared For:
;0 DU/AC ;1.3 DU/AC	Branigar Organization Savannah, Georgia
	Savannah, Georgia
ARING,	BRANIGAR
	A company of INTERNATIONAL PAPER
WETLAND ACRES	Prepared By:
;839 AC ;146 AC ;31 AC	Wood+Partners, Inc. Landscape Architects/Land Planners
;183 AC ;115 AC	Hilton Head Island, South Carolina Thomas & Hutton Engineering Co.
;159 AC ;24 AC ;42 AC	Civil Engineers Savannah, Georgia
;41 AC ;36 AC	LEGEND:
:30 AC ;1638 AC	
ACRES	PROPOSED ROADS/ACCESS POINTS
MARY:	= = = EXISTING DIRT ROADS
opment District document re of commercial density a the commercial to	EXISTING PAVED ROADS
ID. en Land Use Tract	STREAMS / WATER CHANNELS
	LAND USE TRACT LIMIT
alter Planned Unit in for a comprehensive	LEISURE TRIAL
ay and the east-west connector	PUD LAND USE AREAS
ni.	RESIDENTIAL
	COMMERCIAL
	PUBLIC/INSTITUTIONAL
	WETLANDS
	TIMBER MANAGEMENT
	BLUFFTON TOWN LIMITS
	MILEAGE
	DATE: Ismany 2009 NOR TH REVISED: Murch 2000 REVISED: Sept. 2001 - To establish final alignment for East-West Connector (Bluffton Pkwy.)
	REVISED: October 2001 - To provide leisure trail along East / West Connector REVISED: August 2002 - Property addition to the Saud Hill Tract REVISED: August 2002 - Property addition to the Saud Hill Tract
	REVISED: Outober 2004 - Property addition to Sand Hill Tatet & Backwalter Commons REVISED: December 2004 - Property addition to the Sand Hill Tratt REVISED: May 2005 - Humpon Parkway addition
	REVISED. July 2005 - Groves Track Addition REVISED. July 2005 - Groves Track Addition REVISED: October 2005 - Rose Dhu Phare 3 addition REVISED: Damary 2006 - Janese Paul Phare 3 addition

REVISED: May 2007 - Buckwaher Commons REVISED: November 2007 - Willow Run Tract REVISED: February 2008 - Unit Counts