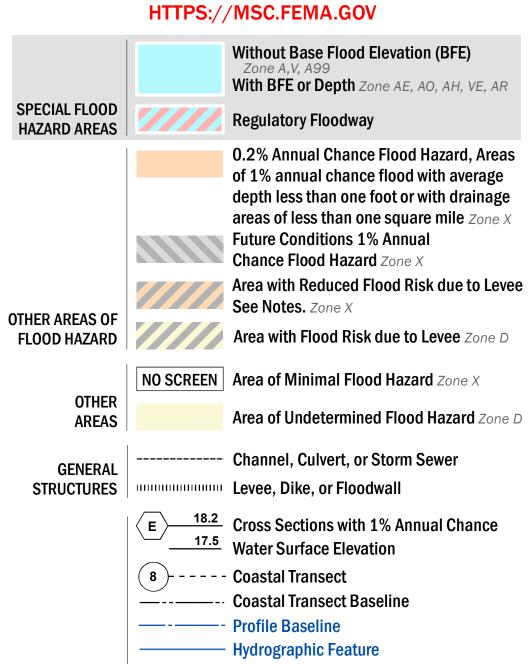


SEE FIS REPORT FOR DETAILED LEGEND AND INDEX MAP FOR FIRM PANEL LAYOUT THE INFORMATION DEPICTED ON THIS MAP AND SUPPORTING **DOCUMENTATION ARE ALSO AVAILABLE IN DIGITAL FORMAT AT**



Base Flood Elevation Line (BFE)

Jurisdiction Boundary

Limit of Study

OTHER

FEATURES

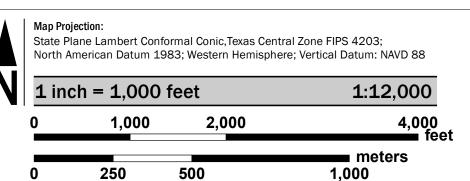
For information and questions about this Flood Insurance Rate Map (FIRM), available products associated with this FIRM, including historic versions, the current map date for each FIRM panel, how to order products, or the National Flood Insurance Program (NFIP) in general, please call the FEMA Mapping and Insurance eXchange at 1-877-FEMA-MAP (1-877-336-2627) or visit the FEMA Flood Map Service Center website at 1-872-FEMA-MAP (1-877-336-2627) or visit the FEMA Flood Map Service Center website at 1-872-FEMA-MAP (1-877-336-2627) or visit the FEMA Flood Map Service Center website at 1-872-FEMA-MAP (1-877-336-2627) or visit the FEMA Flood Map Service Center website at 1-872-FEMA-MAP (1-877-336-2627) or visit the FEMA Flood Map Service Center website at 1-872-FEMA-MAP (1-877-336-2627) or visit the FEMA Flood Map Service Center website at 1-872-FEMA-MAP (1-877-336-2627) or visit the FEMA Flood Map Service Center website at 1-872-FEMA-MAP (1-877-336-2627) or visit the FEMA Flood Map Service Center website at 1-872-FEMA-MAP (1-877-336-2627) or visit the FEMA Flood Map Service Center website at 1-872-FEMA-MAP (1-877-336-2627) or visit the FEMA Flood Map Service Center website at 1-872-FEMA-MAP (1-877-336-2627) or visit the FEMA Flood Map Service Center website at 1-872-FEMA-MAP (1-877-336-2627) or visit the FEMA Flood Map Service Center website at 1-872-FEMA-MAP (1-877-336-2627) or visit the FEMA-MAP (1-877-3 https://msc.fema.gov. Available products may include previously issued Letters of Map Change, a Flood Insurance Study Report, and/or digital versions of this map. Many of these products can be ordered or obtained

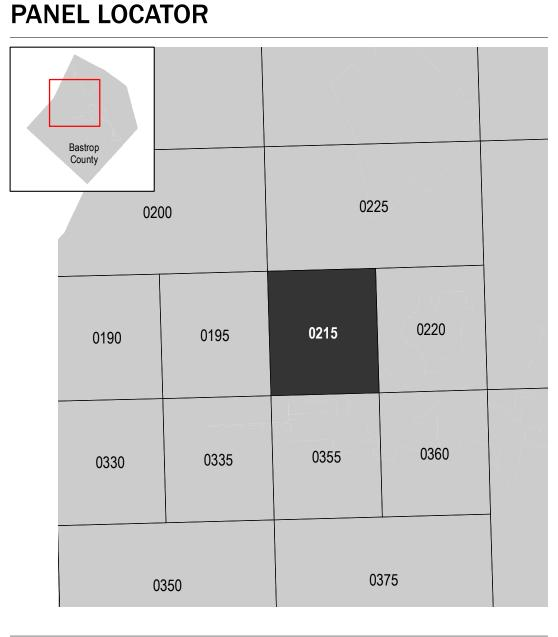
Communities annexing land on adjacent FIRM panels must obtain a current copy of the adjacent panel as well as the current FIRM Index. These may be ordered directly from the Flood Map Service Center at the number listed

For community and countywide map dates refer to the Flood Insurance Study Report for this jurisdiction. To determine if flood insurance is available in this community, contact your Insurance agent or call the National Flood Insurance Program at 1-800-638-6620.

Base map information shown on the FIRM panels with effective date TBD was provided by the Texas Department of Transportation, dated 2016 and 2020; the Texas Parks and Wildlife Department, dated 2016; and the U.S. Geological Survey, dated 2020.

Map Projection:





NATIONAL FLOOD INSURANCE PROGRAM

FLOOD INSURANCE RATE MAP **BASTROP COUNTY, TEXAS** and Incorporated Areas



Panel Contains: COMMUNITY BASTROP COUNTY BASTROP, CITY OF

NUMBER PANEL SUFFIX 481193 480022

PRELIMINARY 2/11/2021

> **VERSION NUMBER** 2.6.4.6 **MAP NUMBER** 48021C0215F MAP REVISED

