Chapter Five:

Parks, Recreation and Natural and Historical Resources

- 5.1 Introduction
- 5.2 Vision
- 5.3 Background
- 5.4 Community Survey Responses and Comments
- 5.5 Parks and Outdoor Spaces
- 5.6 Recreational Activities
- 5.7 Natural Resources
- 5.8 Historical Resources
- 5.9 Accomplishments
- 5.10 Goals and Actions

5.1 INTRODUCTION

Park areas and recreational programs serve the citizens of Arkansas City in multiple ways. For the individual, parks, open space and recreation programs provide the opportunity to improve physical and mental health, and the opportunity for relationships with others that enhance social well-being. Parks and recreation facilities and programs should be central to a community's pride in itself, serve citizens of all ages, give choice to citizens for leisure activities, enhance the environment, and promote tourism and economic development.

The City owns a number of parks providing open space and recreational opportunities. The parks have baseball and softball fields, soccer fields, tennis courts, basketball courts, and a variety of playground equipment. Walking, running, hiking and biking takes place over the trails and in the parks. Recreational programming is also available, particularly for youth sports, which is important for team activity, skill building, and confidence.

5.2 VISION

The City, working alongside the Recreation Commission, Cowley College and USD 470, will establish, preserve and manage public parks, open space and recreational facilities, and will provide a range of recreational and cultural opportunities to benefit and enrich the quality of life of current and future residents of all ages.

5.3 BACKGROUND

A. 2003 Plan Recommendations Relating to Parks, Recreation and Natural and Historic Resources

Comment [JW1]: This is getting dated, not sure what to put here. A Background section is valuable.

Key Findings for Parks & Natural Resources

- Arkansas City has approximately 320 acres of parks, or 30 acres per 1000 population. This compares favorably with national park standards. Much of the park acreage is in riverside open space areas.
- Development from a natural resources standpoint should occur in the Osage Prairies, including areas north of the City, east of the Walnut River, and south of the Arkansas River.
- Because of the difficulty of extending city services across the Arkansas River, the two most environmentally sound areas for urban expansion are the areas north and northwest of Arkansas City, and the areas between the Walnut River floodplain and C-4 school.
- Development should be avoided in the floodplains where there is insufficient levee protection. Levee system expansion beyond that now being constructed by the Corp of Engineers to enhance existing levees should be avoided for the protection of wetland and riparian areas that serve as wildlife habitats and natural flood absorbers.

Recommendations

- Develop and maintain a park and open space system to serve the needs of all the citizens of Arkansas City, in particular enhancing park and public places.
- Develop a long range plan for development of the Walnut River and Arkansas River Greenway around the City which would include development of a system of connecting hike/bike trails.
- Encourage the preservation of the Walnut River floodplain for agricultural or natural areas to enhance the character of the Highway 77 bypass.

5.4 SURVEY RESPONSES AND COMMENTS

When asked for their input in 2013 in the community survey conducted for this comprehensive plan, citizens responded they are generally satisfied with the public park and recreation facilities and programs. The complete survey, and responses, are found at Appendix A.

A large majority of respondents were satisfied with the maintenance of (71%) and the number of (72%) city parks, walking and biking trails (64%), and with the

Comment [JW2]: Still working on a survey option that is more current.

swimming pool (53%). They were somewhat less satisfied with the tennis courts, soccer fields, and softball fields, as shown below.

		Very Dissatisfied	Dissatisfied	Neutral	Satisfied	Very Satisfied	TOTAL RESPONSES
A.	Maintenance of City parks	2%	4%	23%	51%	20%	682
B.	The number of City parks	2%	3%	23%	51%	21%	685
C.	Walking and biking trails in the City	2%	6%	29%	39%	25%	704
D.	City swimming pool	3%	5%	40%	38%	15%	706
E.	Tennis courts	2%	3%	47%	33%	15%	706
F.	Number of soccer fields	2%	4%	58%	24%	11%	657
G.	Number of softball fields	2%	1%	48%	33%	16%	697
Н.	Youth athletic programs	3%	5%	35%	40%	17%	700
I.	Adult athletic programs	3%	8%	50%	31%	9%	703
J.	Other recreation programs, such as classes & special events	4%	10%	40%	35%	12%	704
K.	Cultural programs	4%	11%	43%	31%	10%	646
L.	City community centers	3%	8%	43%	35%	11%	699
M.	Arkalalah Fall Festival	3%	5%	15%	41%	36%	719

Satisfaction with some of the recreational programs was less clear, though youth programs had a higher satisfaction rate at 57% satisfied or very satisfied, than adult at 40%, and 50% taking a neutral position. It is likely that many respondents who do not participate in or utilize those particular programs and facilities responded as "neutral".

When asked if they supported extension of the hike and bike trail on the west side of the City, 54% said that they do support that extension:

<u>Hiking and Biking Trails</u>. Would you support an extension of the hike and bike trail on the west side of the City, south of Chestnut, to improve safety for travel to the Cowley College Sports Complex?

Yes **54%**No 46%
TOTAL RESPONSES 658

As development of wetlands has been an issue of discussion in recent years, there were several questions in the 2013 survey posed about possible City action relating to wetlands. The responses to those survey questions are as follows:

Wetlands.

A. If it were likely to result in savings for taxpayers, would you support the City, in partnership with others, developing a wetland area near

the Arkansas River to provide wildlife habitat and destination point on the hike and bike trail?

Yes 76% No 24% TOTAL RESPONSES 672

B. Would you support such a wetland area becoming a City park?

Yes **65%**No 35%
TOTAL RESPONSES 654

C. Would you like to see the City's historic canal carry water supplied by a wetland?

Yes **62%**No 38%
TOTAL RESPONSES 654

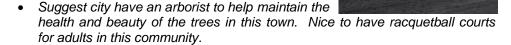
Survey Comments

The 2013 community survey asked for citizen comments on the present condition of the City, and for concerns and hopes for the future. Many of those comments are set out in Appendix B. Some of the comments relating to parks and recreation are as follows:

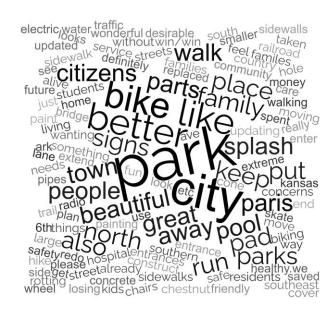
- We love Arkalalah, its local culture, people love it, and it brings the downtown to life. We need to work out how to bring that kind of life and energy to our city in smaller ways year round.
- I think that we have enough sports fields of any kind. They are an eye sore. We have more than enough trails. What a waste of money. There are miles of streets that people can walk.
- During these tough economic times it is important to have a very conservative approach. It is necessary to take care of city services, police, fire, water, streets, sanitation and similar necessary items. Parks, hike & bike trails, arts and other cultural expenditures should be cut back until times improve.
- City also needs to invest in social and human capital -- Big Brothers, Habitat, arts, historic preservation. A major recreational project, like a river walk, redevelopment of park at bridge on south end of town.
- The city has a huge perception problem. Ark City looks less favorable to visitors and residents alike due to the condition of some of the parks.

Boarded up structures, play equipment in poor repair (the park north of the river on Lincoln Ave.), parks with almost nothing there (downtown), and continually dirty restrooms (almost all of them) are a big problem.

- We do appreciate the walking trail. The city does a good job maintaining it and we enjoy it greatly!
- Enjoy walking at Veterans Lake walking path. Good asset.



At Arkalalah 2021, attendees were asked about areas of importance. Parks and recreation came up often. A word cloud shows common responses related to parks and recreation.



5.5 PARKS AND OUTDOOR SPACES



Some parks serve as neighborhood areas, some are destination locations or community parks due to their amenities, and then there are regional recreation areas that serve a region and its population. Arkansas City has a wide range of neighborhood parks and community parks. In addition, other public spaces exist, for recreation or team sports, that are owned or operated

by USD 470 and Cowley College. There are also nearby reservoirs. The City's breadth of parks is highlighted here, but a complete listing of parks is found later in this chapter along with a map.

The community is fortunate to have a large number of **neighborhood parks**. They include the downtown seating area at Ben Givens City Center Park at 0.2 acres and go up in size to Mills Park at 4.7 acres, located on Highland Drive. Many of the neighborhood parks have picnic areas, benches, playgrounds, backstops, basketball courts, and some have areas for football, horseshoe or tennis. Catalpa hosts the community vegetable garden. Water features are

found at both river access areas as well as several local lakes, including Veteran's Lake, which also has a trail.

Paris Park, Arkansas City's central park complex, is almost 9 acres with three playground areas, an aquatic center, tennis courts, a baseball backstop, football fields, shelters and an adjacent skateboard park.



This park is home to an annual car show. In 2021, a Facility Evaluation Report was conducted by Lamp Rynearson which uncovered significant issues with the Paris Park Pool. The community will need to decide the past course of action to move forward on repairing the pool, replacing the pool or relocating it.

Wilson Park hosts many events in the community, including National Day of Prayer, Farmers Market and Art in the Park. The rotunda is an icon for Arkansas City and is over 100 years old. Two playgrounds, picnic areas, tennis courts and other facilities make Wilson an important park for the community, at about 4.7 acres. Serving as a gateway to the downtown is the locomotive that abuts Summit Street. It reflects the importance of railroads to Arkansas City's history, and also evokes memories of childhood play and adventure. The newest amenity to the park is a swing which can be utilized by those in wheelchairs.

The largest regional open space maintained by the City is the **Prairie Passage Recreation Area**, which is 165 acres. The natural trail system (not improved with rock or asphalt) is maintained by the Parks Division, and the ponds on the grounds and tree cover make it a very enjoyable way to spend an afternoon. Other regional parks include Cherokee Park and Walnut Park.

The USD 470 Sports Complex, approximately 33 acres in size, is adjacent to the Arkansas City High School, on North 15th Street. The complex has fields for baseball and



softball, including one that is used for college level play. Soccer is also played on the fields, both by the high school and the recreation program.

The City operates a nine-hole golf course located at 3202 N. Summit called **Spring Hill Golf Course**. The course was built in 1928 and is very challenging with a hilly terrain; one hole has a 70 foot elevation from tee to green. In addition, an eighteen-hole course is located at 8731 US Highway 166. That course is operated privately by Great Life Golf & Fitness as a private club with additional amenities including 24-hour/7 day a week fitness facilities, swimming pool and driving range.

Other community amenities include the skate park, ponds and lakes for fishing or camping, and several community building facilities. The Middle School track area is also used by the community a great deal for exercise outdoors. The Cleo Graves Hogan recreational building is located in Ranney Park and used for parties and other gatherings. The Agri-Business building at Paris Park is also frequently used for community meetings and events.

Trails, Pedestrian and Bicycle Paths

Trails provide healthy and recreational alternatives to vehicular transportation. Trails are often established in urban areas to connect major public services, parks and sporting areas, and schools. Arkansas City has developed several trails including the Poplar Walking Trail, Hike/Bike Trail and the Kneebler Pond Walking Trail. The Poplar Walking Trail, a



1½ mile-long asphalt path, has a spectacular view of the native prairie area being developed within the boundary of the trail.

The Hike/Bike Trail was opened in 2011 and financed with Kansas Department of Transportation enhancement funding. The 2.5 mile trail begins adjacent to Paris Park, travels west along the Mill Canal, then south on the levee system for the Arkansas River, which is the southwestern edge of the community, and back east to the Charles Dow Sports Complex. The total Hike/Bike Trail is anticipated to be nearly seven miles when remaining lengths are constructed. Those lengths go northeast again, often along a levee, but this time the Walnut River levee, with termination at the Poplar Walking Trail area. An additional pedestrian and bicycle connection will be built in 2022 through the middle of the community, through a combination of sidewalks, bike lanes, and/or trail from Cowley College to its new sports complex in southern Arkansas City. This was the project that 2013 survey respondents indicated support for and could be the next addition to the trail system. The City is currently pursuing grants for an additional trail called the Central Trail that will run north from Paris Park Pool along 6th Street to the Northwest Community Center and eventually northward to Kansas Avenue and beyond. Lastly, for hiking and biking enthusiasts who enjoy a less improved amenity, the Prairie Passage Recreation Area is home to the Kneebler Pond Walking trail, five miles of natural surface in a wooded area with a large pond, on the eastern edge of the community.

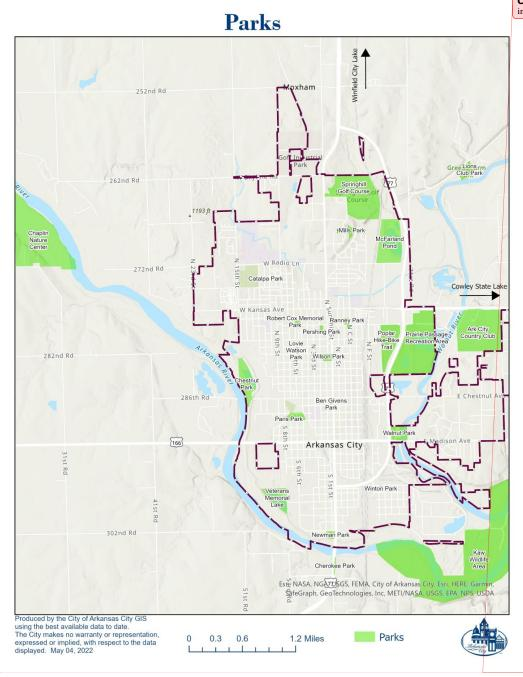
Future Needs

Some possible recreation improvements for the future include improvements to the Dow Recreational Complex with improvements to existing soccer fields. Another feature that could be considered is a dog park, an enclosed area for dogs and dog owners to train, exercise and socialize. The Baseball Complex at 15th Street & Radio Lane could use some improvements including the addition of ticket booths at the north and east entrances. The existing Recreation Center building is also in need of improvements. The building is out of date with ADA requirements and needs HVAC improvements. There also needs to be a discussion about the moving of the facility to better house its programs. A recent study of Paris Park Pool revealed a number of issues that will also need to be addressed in the near future to continue the use of the pool

As the community plans for the future, attention should continue to be given to ensure good connections to parks and recreation, social and education institutions as well as shopping and major employment areas. In addition, when building roads or bridges, non-motorized needs must be considered. Grants and loan programs should be used when possible to improve recreational facilities.

Comment [JW3]: This section was updated based on the comments that Landon West presented at the June 2021 meeting.

Comment [JW4]: New map, that was referenced in the previous plan but was not included.



	Acreage	Shelter	Restrooms	Tables & Picnic	Playground	Basketball	Baseball / Softball	Disc Golf	Football/ Soccer	Tennis	Boat Ramp	Camping	Fishing
Neighborhood Parks	1												
Ben Givens City Center Park	0.2												
Catalpa Park	0.5			Х									
Lovie Watson Park	1.3	Х	X*	X	Х	Х							
Mills Park	4.7		_^										
Pershing Park	1.7	Х	Χ*	Х	Х	Х	Х						
Ranney Park	1.7	X		X	X	X	X		1				
Robert Cox Memorial Park	1.7	X		X				Х	1				
Winton Park	0.9	X		X	Х	Х	Х						
Community Parks													
Cherokee Park	3.1			Χ									
Paris Park	6	Х	Х	Χ	Χ					Χ			
Prairie Passage Recreation Area	165							Χ					Х
Walnut Park	12.6		Х	Х	Χ						Χ	Χ	Х
Wilson Park	4.7	Х	Χ	Х	Х					Х			
Other Community Recreation													
Skate Park (Paris Park)	0.2												
Paris Park Pool	2.9			Х	Χ					Χ			
Veterans Memorial Lake	80	Χ	Х	Х							Χ		Х
High School Sports Fields	33						Х						
Middle School Sports Complex	18								Х	Χ			
CCCC Softball Fields	2.2						Х						
CCCC Track/Field/City Ballpark	28						Х						
Newman Park (RV Sites)	5	Χ	Χ	Х								Х	
Spring Hill Golf Course	10												
Charlie Dow Sports Complex	4								Х				
Cleo Graves Hogan - Rec Bldg		Χ	Х										
(Ranney Park)													
Regional Parks													
Chaplin Nature Center	230		Х	1					1				
Cowley County State Lake	198		<u> </u>										
Kaw Wildlife Area	4,341												
Lions Park	10		Х	Х			Х						
Winfield Lk/Timber Creek Reservoir	19,876	Х	X	X	Χ							Х	Х
W II: T II	1 4					 							
Walking Trails	Length												
Hike-Bike Trail	2.5 mi.												ļ
Kneebler Pond Trail	5 mi.					ļ							Х
Poplar Hike-Bike Trail	1 mi.		L	\perp									L
Veterans Memorial Lake Trail *Full restroom facilities ar	1 mi.	Χ	X	Χ									Х

^{*}Full restroom facilities are not available but a portable toilet is available on site.

5.6 RECREATIONAL ACTIVITIES

The city's recreational program, overseen by the Arkansas City Recreation Commission Board, serves residents of all ages and provides many types of activities. The Recreation Commission is a joint city/school entity, with two members appointed by the City, two by the School Board, and one at-large. The Recreation Center is located downtown at 225 E. 5th Avenue where it has its offices as well as a fitness center. The fitness center is a membership center and offers weight/strength building, cardiovascular equipment and sauna.

The Recreation Commission manages the Aquatic Center at the high school and the outdoor pool in Paris Park, providing lap swimming, water aerobics, recreational swimming and swim lessons.

Sports programs for local youth include baseball, softball, gymnastics, basketball, football, wrestling, soccer, tennis, swimming, volleyball, and golf. Other youth offerings include zumba, martial arts, cheerleading, fishing, dances and gaming.

Adult offerings include classes, activities and fitness. Included in these are bingo, weight loss and exercise, zumba, martial arts and horseshoes. Sports include softball, volleyball, golf and tennis.

Fitness equipment is also available at Cowley College to the public as a membership program at the Ben Cleveland Wellness Center. In addition, there are local private fitness centers, providing opportunities for aerobic and strength training. Private groups and individuals also provide dance, cheerleading, and club sports.

Water-related recreation opportunities within thirty minutes of Arkansas City include Winfield Lake, Cowley County State Lake, and Kaw Reservoir (Oklahoma). Among the activities available at these lakes and reservoirs are camping, fishing and boating.

Located east of Arkansas City is Camp Horizon, which is open to the public for camping, outdoor challenge course and mountain bike trails. Another favorite for leisure time is hunting which is also available in the area.

5.7 NATURAL RESOURCES

Kaw Wildlife Area is one of two areas near Arkansas City preserving wildlife habitats. It is owned by the U.S. Corp of Engineers and managed by the Kansas Department of Wildlife and Parks. The area is 4,341 acres of land and river, with about one quarter of it cultivated, and the balance in grasslands and riparian

timber. A portion of the cultivated area is left standing for wildlife food and cover. Some hunting is allowed.

The Chaplin Nature Center is the second wildlife area located several miles west of the City. It is owned by the Wichita Audubon Society. There are a number of hiking trails, stretching over five miles and providing multiple opportunities for exploration. There is a visitor center, with programs including a naturalist. This is a valuable means for exploring the bottomland timber and prairies, upland prairies, and the Arkansas River, allowing view of the many species of birds as well as the wide range of trees. The Center is an amenity to the local area as well as a tourist attraction for south central Kansas and north central Oklahoma.

Features that have long defined the community are the Arkansas and Walnut Rivers. They make possible activities that people enjoy, such as fishing, kayaking, boating, floating and hiking. However, they are also critical habitat for animal and plant life and essential to natural cleaning of stormwater and the air. Two wildlife habitat terms of note are wetlands and riparian areas, both found abundantly in the Arkansas City area. Riparian areas comprise the areas along the river banks and streams that feed them. Wetlands include marshes, ponds or other particularly moist areas that also are filled with animal and plant life.

The City's 2003 Comprehensive Plan covered in great detail natural habitats that should be protected. Those include the Arkansas River Corridor (essentially the floodplains associated with the river), the Walnut River Corridor (also floodplain), the Bolton Uplands (south of the confluence of the rivers), the Creswell Uplands (near C-4 school and land near Walnut River), and the Osage Prairies. The Prairie has the greatest potential for development that would have the least impact to the environment. A map showing these areas is included in this chapter as Map 1.

According to the 2004 USGS Lower Ark Model Report #5204, one key natural feature that serves Arkansas City is the Arkansas River Alluvial Aquifer, enabling a ready source of water resources, even in drought conditions. According to this report,

"Hydraulic properties of an aquifer provide important information in the evaluation of ground-water problems by giving an indication of well yield in a particular aquifer and by providing the necessary data for ground-water modeling. Hydraulic properties include estimates of hydraulic conductivity, transmissivity, storage coefficient, and specific yield. Under unconfined conditions, as is the case in the alluvial aquifer in the modeled area, the storage coefficient and the specific yield are virtually equal."

In simple terms, the large alluvial aquifer provides a steady base flow of water to the stream. While this provides security to the community for its future water needs, it also means the community must do what it can to ensure no harm occurs to the aquifer, a large area reaching north to Wichita, so water demands do not put too much strain on the aquifer. As the Wichita area has seen strong growth over the years, with greater demand on water resources, this will be an area of concern, particularly in low precipitation years.

Floodplains have been regulated by the City since the early 1980s, with the most recent version adopted in October 2010. Flood areas are important to maintain, not only for protection of life and property, but also for animal habitat. There will be more discussion on the floodplains in Chapter Six.

5.8 HISTORICAL RESOURCES

The following is borrowed from a 1983 National Register of Historic Places Nomination Form, describing the downtown area of Arkansas City:

The architectural expression of the buildings in the commercial area reflects the mood of the community at the time they were built. The district consists of five main commercial blocks along Summit Street and two and a half blocks of Fifth Avenue in the vicinity of Summit Street. The boundaries were chosen to include the main commercial core of Arkansas City with their limits defined by the location of key or particularly significant buildings. Generally, the boundaries follow the property lines of the buildings facing onto Summit Street and Fifth Avenue with the exception of the west side of the 100 block of North Summit which has been eliminated from the district since most of the structures there do not contribute to the district. At the south end of the district, the west side of the 400 block of South Summit, except for the Syndicate Block, a key building, has been eliminated from the district.

There are many historic buildings and areas in Arkansas City. The most well-known are the following:

Burford Theatre & Commercial Building, 110-118 S. Summit, In November 1919, J.B. Burford and his associates purchased Highland Hall, the town's first opera house that was built in 1883, as an initial step toward their plan to build a moving picture palace. They also purchased the Isabella Block building next door, to the south of Highland Hall. The Saddle Rock Café had operated in the Isabella Block at 118 S. Summit St. since at least the early 1900s. The buildings were razed in 1924 for construction of the new Burford Theatre. It opened in September of that year and the opening represented an investment of \$300,000. The two-story Burford Theatre, connected to the adjacent Burford Commercial Building, has a total frontage of 125 feet. The theater was built as a venue for vaudeville shows, local artistic productions and movie events. Ginger Rogers performed on the Burford stage as part of a vaudeville act in the mid- to late 1930s. The Arkalalah coronation was held at the theater in the 1930s, the early

years of the town's annual fall festival. Actress Janis Carter, who starred in the



movie "Santa Fe," visited the theater in 1951 for the staging of the movie's premiere. The theater underwent several changes to its interior through the years. It closed in 2004, and then-owner B&B Theatres donated the building to the Arkansas City Area Arts Council. The council led a 12-year, \$7.5 million effort to restore the theater to its original 1920s look. Community volunteers, professional construction workers and a New York-based restoration firm worked long hours to restore the theater, which reopened in 2016. The prairie-style structure with Neoclassical decorative elements is a three-bay buff building with wreath and garland.

Ireland Hall/Old Arkansas City High School is located at 300 W. Central and was constructed in 1890. It is three stories, a rectangular Richardsonian Romanesque structure with basement. It was constructed of white Silverdale limestone set in red mortar. Because the mortar was not waterproofed pink streaks appeared due to moisture and the stone absorbed the color, resulting over time in a pink color. Artistic features of lions' heads and dragons carved in stone, along with two massive chimneys and a clock tower, contribute to the spectacular appearance of this distinctive building. Ironically, clocks were never installed in the tower. The first high school class, with 194 students, started on September 7, 1892, although the building was not completely finished until 1893. It remained in use as the high school until 1922, when a new high school was opened. Arkansas City's sixth-graders used the school until 1941.

After the last students left, the old high school was used by the USO during World War II, as a teen town, and also by the Red Cross.

By 1949, time had taken its toll and the school board was considering selling the old school. But interested persons suggested the building should be made available for the local junior college. A new chapter in the life of this old building began when Cowley County Community College acquired it in 1971. In 1974, the building was added to the National Register of Historic Places and declared a state landmark.

After the college secured funding for a renovation of the lower portion of the building, which was completed by the summer of 1982, "The Red School House" returned to its original mission of education. The building was officially dedicated on December 12, 1982, and named after W.H. "Pat" Ireland, a strong community supporter who served on the college's Board of Trustees for nearly 10 years. Today, Ireland Hall is home to Cowley College's Criminal Justice, Cosmetology and Institute of Lifetime Learning programs.

Pilgrim Congregational Church/Vinelife Church is located at 101 N. 3rd Street. Construction of one of Arkansas City's most impressive historic buildings, the Pilgrim Congregational Church, began in 1891 and finished in 1893. It was completed just a few years after the old high school (now Ireland Hall), built in 1890. Both buildings are wonderful examples of Richardsonian Romanesque architecture, and both are built of cut Silverdale stone blocks with the Roman arches and towers typically found in this style.

The Congregational Church was one of Ark City's oldest churches. Several of Ark City's founding fathers, who originally came here from Emporia, were Congregationalists. Among them were A.A. Newman, Lyman Beecher Kellogg and Henry Brace Norton. (The latter two men were instrumental in securing and staffing the Kansas State Normal School in Emporia, now known as Emporia State University.)

The Congregational Church in Ark City had grown to 154 members by 1892. During the 1870s, its early members joined members of other denominations and met in several different locations in town. In 1887, the Reverend D.D. DeLong, a popular minister, was secured to unite the people and the church was incorporated. A building committee was formed in 1889.

Built of sandstone with limestone trim, the church features a bell tower 78 feet high. In 1949, it became home to the Nazarene Church and, in 2002, the Vinelife Family Church. It was added to the National Register of Historic Places in 2005.

HISTORIC STRUCTURES IN ARKANSAS CITY

The following is a list of prominent buildings with locations and date of construction. It is important to note that a number of buildings have been lost over the years including the Gladstone/Elmo Hotel and the Fifth Avenue Opera House. The loss of buildings is primarily due to neglect of the property owner but also due to fire. The City strives to inform property owners of the importance of maintenance and preservation of our historic resources. Additional information on many of these buildings can be found in the Arkansas City Downtown Historic District Walking Tour brochure.

Historic Name	Address	Year Built
Red Head Motor Co.	118-120 N Summit St	1912
Summit Barber Shop	112 N Summit St	1899
Osage Hotel	100 N Summit St	1920
Feagin/Thomas Drug	100 S Summit St	1920
Bryant Hardware	102 S Summit St	1920
Burford Theatre	116-118 S Summit St	1924
Home National Bank	126 S Summit St	1917
U.S. Post Office	120 E 5 th Ave	1915
Howard Building	200 S Summit St	1931

Beekman Building 202-204 S Summit St 1932 Zadie Building 206-210 S Summit St 1920 Ormiston Building 212-214 S Summit St 1920 Wright-Burton Hardware 218-220 S Summit St 1932 The KP Castle Block 226 S Summit St 1889 Creswell Building 300 S Summit St 1886 Sheridan Block 308-310 S Summit St 1886 Sheridan Block 312-314 S Summit St 1886 Summit Block 316-322 S Summit St 1886 Summit Block 316-322 S Summit St 1917 S.H Kress & Company 321-323 S Summit St 1917 S.H Kress & Company 321-323 S Summit St 1910 Ford Auto Sales Building 317-319 S Summit St 1915 Oklahoma Tire and Auto 313-315 S Summit St 1905 American National Bank 227 S Summit St 1890 Kirkpatrick's Furniture 223-225 S Summit St 1890 Kirkpatrick's Furniture 223-225 S Summit St 1890 Kirkpatrick's Furniture 223-225 S Summit St 1893 </th <th></th> <th></th> <th></th>			
Ormiston Building 212-214 S Summit St 1932 Wright-Burton Hardware 218-220 S Summit St 1912 The KP Castle Block 226 S Summit St 1889 Creswell Building 300 S Summit St 1886 Sheridan Block 308-310 S Summit St 1895 Eagle Block 312-314 S Summit St 1886 Summit Block 316-322 S Summit St 1886 Newman's Department Store 400-402 S Summit St 1917 S.H Kress & Company 321-323 S Summit St 1910 Ford Auto Sales Building 317-319 S Summit St 1915 Oklahoma Tire and Auto 313-315 S Summit St 1905 American National Bank 227 S Summit St 1905 American National Bank 227 S Summit St 1890 Kirkpatrick's Furniture 223-225 S Summit St 1900 The Parker Block 219-221 S Summit St 1893 Kuntz Clothiers 209 S Summit St 1884 White House Café 207 S Summit St 1884 Harris (Rexall) Drug 205 S Summit St 1895	Beekman Building	202-204 S Summit St	1932
Wright-Burton Hardware 218-220 S Summit St 1912 The KP Castle Block 226 S Summit St 1889 Creswell Building 300 S Summit St 1886 Sheridan Block 308-310 S Summit St 1895 Eagle Block 312-314 S Summit St 1886 Summit Block 316-322 S Summit St 1886 Newman's Department Store 400-402 S Summit St 1917 S.H Kress & Company 321-323 S Summit St 1910 Ford Auto Sales Building 317-319 S Summit St 1915 Oklahoma Tire and Auto 313-315 S Summit St 1922 Crescent/Beard Building 301-303 S Summit St 1905 American National Bank 227 S Summit St 1890 Kirkpatrick's Furniture 223-225 S Summit St 1893 Kuntz Clothiers 209 S Summit St	Zadie Building	206-210 S Summit St	1920
Wright-Burton Hardware 218-220 S Summit St 1912 The KP Castle Block 226 S Summit St 1889 Creswell Building 300 S Summit St 1886 Sheridan Block 308-310 S Summit St 1895 Eagle Block 312-314 S Summit St 1886 Summit Block 316-322 S Summit St 1886 Newman's Department Store 400-402 S Summit St 1917 S.H Kress & Company 321-323 S Summit St 1910 Ford Auto Sales Building 317-319 S Summit St 1915 Oklahoma Tire and Auto 313-315 S Summit St 1922 Crescent/Beard Building 301-303 S Summit St 1905 American National Bank 227 S Summit St 1890 Kirkpatrick's Furniture 223-225 S Summit St 1890 Kirkpatrick's Furniture 223-225 S Summit St 1890 The Parker Block 219-221 S Summit St 1890 Kuntz Clothiers 209 S Summit St 1884 White House Café 207 S Summit St 1884 Harris (Rexall) Drug 205 S Summit St 1895 <td>Ormiston Building</td> <td>212-214 S Summit St</td> <td>1932</td>	Ormiston Building	212-214 S Summit St	1932
The KP Castle Block 226 S Summit St 1889 Creswell Building 300 S Summit St 1886 Sheridan Block 308-310 S Summit St 1886 Eagle Block 312-314 S Summit St 1886 Summit Block 316-322 S Summit St 1886 Newman's Department Store 400-402 S Summit St 1917 S.H Kress & Company 321-323 S Summit St 1910 Ford Auto Sales Building 317-319 S Summit St 1915 Oklahoma Tire and Auto 313-315 S Summit St 1922 Crescent/Beard Building 301-303 S Summit St 1905 American National Bank 227 S Summit St 1890 Kirkpatrick's Furniture 223-225 S Summit St 1890 Kirkpatrick's Furniture 223-225 S Summit St 1890 The Parker Block 219-221 S Summit St 1893 Kuntz Clothiers 209 S Summit St 1884 White House Café 207 S Summit St 1884 Harris (Rexall) Drug 205 S Summit St 1895 C.R. Anthony Dry Goods 203 S Summit St 1920	Wright-Burton Hardware	218-220 S Summit St	
Sheridan Block 308-310 S Summit St 1895 Eagle Block 312-314 S Summit St 1886 Summit Block 316-322 S Summit St 1886 Newman's Department Store 400-402 S Summit St 1917 S.H Kress & Company 321-323 S Summit St 1910 Ford Auto Sales Building 317-319 S Summit St 1915 Oklahoma Tire and Auto 313-315 S Summit St 1992 Crescent/Beard Building 301-303 S Summit St 1995 American National Bank 227 S Summit St 1990 Kirkpatrick's Furniture 223-225 S Summit St 1900 The Parker Block 219-221 S Summit St 1893 Kuntz Clothiers 209 S Summit St 1883 Kuntz Clothiers 209 S Summit St 1884 Harris (Rexall) Drug 205 S Summit St 1884 Harris (Rexall) Drug 205 S Summit St 1895 C.R. Anthony Dry Goods 203 S Summit St 1920 Matlack Building Addition 109 W 5 th Ave 1887 Traveler Building 117-119 W 5 th Ave 1912	The KP Castle Block	226 S Summit St	1889
Sheridan Block 308-310 S Summit St 1895 Eagle Block 312-314 S Summit St 1886 Summit Block 316-322 S Summit St 1886 Newman's Department Store 400-402 S Summit St 1917 S.H Kress & Company 321-323 S Summit St 1910 Ford Auto Sales Building 317-319 S Summit St 1915 Oklahoma Tire and Auto 313-315 S Summit St 1992 Crescent/Beard Building 301-303 S Summit St 1995 American National Bank 227 S Summit St 1990 Kirkpatrick's Furniture 223-225 S Summit St 1900 The Parker Block 219-221 S Summit St 1893 Kuntz Clothiers 209 S Summit St 1883 Kuntz Clothiers 209 S Summit St 1884 Harris (Rexall) Drug 205 S Summit St 1884 Harris (Rexall) Drug 205 S Summit St 1895 C.R. Anthony Dry Goods 203 S Summit St 1920 Matlack Building Addition 109 W 5 th Ave 1887 Traveler Building 117-119 W 5 th Ave 1912	Creswell Building	300 S Summit St	1886
Summit Block 316-322 S Summit St 1886 Newman's Department Store 400-402 S Summit St 1917 S.H Kress & Company 321-323 S Summit St 1910 Ford Auto Sales Building 317-319 S Summit St 1915 Oklahoma Tire and Auto 313-315 S Summit St 1922 Crescent/Beard Building 301-303 S Summit St 1905 American National Bank 227 S Summit St 1890 Kirkpatrick's Furniture 223-225 S Summit St 1900 The Parker Block 219-221 S Summit St 1983 Kuntz Clothiers 209 S Summit St 1884 White House Café 207 S Summit St 1884 Harris (Rexall) Drug 205 S Summit St 1885 C.R. Anthony Dry Goods 203 S Summit St 1880 Matlack Building 201 S Summit St 1880 Matlack Building Addition 109 W 5 th Ave 1887 Traveler Building 117-119 W 5 th Ave 1912 Cornish Photography Studio 125 W 5 th Ave 1912 LO.O.F Hall 201-205 W 5 th Ave 1906	Sheridan Block	308-310 S Summit St	1895
Newman's Department Store 400-402 S Summit St 1917 S.H Kress & Company 321-323 S Summit St 1910 Ford Auto Sales Building 317-319 S Summit St 1915 Oklahoma Tire and Auto 313-315 S Summit St 1922 Crescent/Beard Building 301-303 S Summit St 1905 American National Bank 227 S Summit St 1890 Kirkpatrick's Furniture 223-225 S Summit St 1900 The Parker Block 219-221 S Summit St 1893 Kuntz Clothiers 209 S Summit St 1884 White House Café 207 S Summit St 1884 Harris (Rexall) Drug 205 S Summit St 1895 C.R. Anthony Dry Goods 203 S Summit St 1890 Matlack Building 201 S Summit St 1880 Matlack Building Addition 109 W 5th Ave 1887 Traveler Building 117-119 W 5th Ave 1912 Cornish Photography Studio 125 W 5th Ave 1912 Cornish Photography Studio 125 W 5th Ave 1910 Carnegie Library 213-217 W 5th Ave 1906	Eagle Block	312-314 S Summit St	1886
S.H Kress & Company 321-323 S Summit St 1910 Ford Auto Sales Building 317-319 S Summit St 1915 Oklahoma Tire and Auto 313-315 S Summit St 1922 Crescent/Beard Building 301-303 S Summit St 1905 American National Bank 227 S Summit St 1890 Kirkpatrick's Furniture 223-225 S Summit St 1900 The Parker Block 219-221 S Summit St 1893 Kuntz Clothiers 209 S Summit St 1884 White House Café 207 S Summit St 1884 Harris (Rexall) Drug 205 S Summit St 1895 C.R. Anthony Dry Goods 203 S Summit St 1880 Matlack Building 201 S Summit St 1880 Matlack Building 109 W 5th Ave 1887 Traveler Building 117-119 W 5th Ave 1912 Cornish Photography Studio 125 W 5th Ave 1924 I.O.O.F Hall 201-205 W 5th Ave 1924 I.O.O.F Hall 201-205 W 5th Ave 1906 Arkansas City Office Building 112-116 W 5th Ave 1928	Summit Block	316-322 S Summit St	1886
Ford Auto Sales Building 317-319 S Summit St 1915 Oklahoma Tire and Auto 313-315 S Summit St 1922 Crescent/Beard Building 301-303 S Summit St 1905 American National Bank 227 S Summit St 1890 Kirkpatrick's Furniture 223-225 S Summit St 1890 The Parker Block 219-221 S Summit St 1893 Kuntz Clothiers 209 S Summit St 1884 White House Café 207 S Summit St 1884 Harris (Rexall) Drug 205 S Summit St 1895 C.R. Anthony Dry Goods 203 S Summit St 1920 Matlack Building 201 S Summit St 1880 Matlack Building 201 S Summit St 1880 Matlack Building 117-119 W 5th Ave 1912 Cornish Photography Studio 125 W 5th Ave 1912 Cornish Photography Studio 125 W 5th Ave 1924 I.O.O.F Hall 201-205 W 5th Ave 1924 I.O.O.F Hall 201-205 W 5th Ave 1906 Arkansas City Office Building 112-116 W 5th Ave 1928	Newman's Department Store	400-402 S Summit St	1917
Oklahoma Tire and Auto 313-315 S Summit St 1922 Crescent/Beard Building 301-303 S Summit St 1905 American National Bank 227 S Summit St 1890 Kirkpatrick's Furniture 223-225 S Summit St 1900 The Parker Block 219-221 S Summit St 1893 Kuntz Clothiers 209 S Summit St 1884 White House Café 207 S Summit St 1884 Harris (Rexall) Drug 205 S Summit St 1895 C.R. Anthony Dry Goods 203 S Summit St 1920 Matlack Building 201 S Summit St 1880 Matlack Building Addition 109 W 5 th Ave 1887 Traveler Building 117-119 W 5 th Ave 1912 Cornish Photography Studio 125 W 5 th Ave 1924 I.O.O.F Hall 201-205 W 5 th Ave 1924 I.O.O.F Hall 201-205 W 5 th Ave 1906 Arkansas City Office Building 112-116 W 5 th Ave 1908 First National Bank 127 S summit St 1883 Conrad Block/Strand Theater 125 S summit St 1895	S.H Kress & Company	321-323 S Summit St	1910
Crescent/Beard Building 301-303 S Summit St 1905 American National Bank 227 S Summit St 1890 Kirkpatrick's Furniture 223-225 S Summit St 1900 The Parker Block 219-221 S Summit St 1893 Kuntz Clothiers 209 S Summit St 1884 White House Café 207 S Summit St 1884 Harris (Rexall) Drug 205 S Summit St 1895 C.R. Anthony Dry Goods 203 S Summit St 1920 Matlack Building 201 S Summit St 1880 Matlack Building Addition 109 W 5th Ave 1887 Traveler Building 117-119 W 5th Ave 1912 Cornish Photography Studio 125 W 5th Ave 1924 I.O.O.F Hall 201-205 W 5th Ave 1910 Carnegie Library 213-217 W 5th Ave 1906 Arkansas City Office Building 112-116 W 5th Ave 1928 First National Bank 127 S Summit St 1883 Conrad Block/Strand Theater 125 S Summit St 1883 Conrad Block/Strand Theater 125 S Summit St 1895	Ford Auto Sales Building	317-319 S Summit St	1915
American National Bank 227 S Summit St 1890 Kirkpatrick's Furniture 223-225 S Summit St 1900 The Parker Block 219-221 S Summit St 1893 Kuntz Clothiers 209 S Summit St 1884 White House Café 207 S Summit St 1884 Harris (Rexall) Drug 205 S Summit St 1895 C.R. Anthony Dry Goods 203 S Summit St 1920 Matlack Building 201 S Summit St 1880 Matlack Building Addition 109 W 5 th Ave 1887 Traveler Building 117-119 W 5 th Ave 1912 Cornish Photography Studio 125 W 5 th Ave 1924 I.O.O.F Hall 201-205 W 5 th Ave 1910 Carnegie Library 213-217 W 5 th Ave 1906 Arkansas City Office Building 112-116 W 5 th Ave 1928 First National Bank 127 S Summit St 1883 Conrad Block/Strand Theater 125 S Summit St 1883 Conrad Block/Strand Theater 125 S Summit St 1895 Royal Café 117 S Summit St 1895 <t< td=""><td>Oklahoma Tire and Auto</td><td>313-315 S Summit St</td><td>1922</td></t<>	Oklahoma Tire and Auto	313-315 S Summit St	1922
American National Bank 227 S Summit St 1890 Kirkpatrick's Furniture 223-225 S Summit St 1900 The Parker Block 219-221 S Summit St 1893 Kuntz Clothiers 209 S Summit St 1884 White House Café 207 S Summit St 1884 Harris (Rexall) Drug 205 S Summit St 1895 C.R. Anthony Dry Goods 203 S Summit St 1920 Matlack Building 201 S Summit St 1880 Matlack Building Addition 109 W 5 th Ave 1887 Traveler Building 117-119 W 5 th Ave 1912 Cornish Photography Studio 125 W 5 th Ave 1924 I.O.O.F Hall 201-205 W 5 th Ave 1910 Carnegie Library 213-217 W 5 th Ave 1906 Arkansas City Office Building 112-116 W 5 th Ave 1928 First National Bank 127 S Summit St 1883 Conrad Block/Strand Theater 125 S Summit St 1883 Conrad Block/Strand Theater 125 S Summit St 1895 Royal Café 117 S Summit St 1895 <t< td=""><td>Crescent/Beard Building</td><td>301-303 S Summit St</td><td>1905</td></t<>	Crescent/Beard Building	301-303 S Summit St	1905
The Parker Block 219-221 S Summit St 1893 Kuntz Clothiers 209 S Summit St 1884 White House Café 207 S Summit St 1884 Harris (Rexall) Drug 205 S Summit St 1895 C.R. Anthony Dry Goods 203 S Summit St 1920 Matlack Building 201 S Summit St 1880 Matlack Building 201 S Summit St 1880 Matlack Building 109 W 5 th Ave 1887 Traveler Building 117-119 W 5 th Ave 1912 Cornish Photography Studio 125 W 5 th Ave 1912 Cornish Photography Studio 125 W 5 th Ave 1924 I.O.O.F Hall 201-205 W 5 th Ave 1910 Carnegie Library 213-217 W 5 th Ave 1906 Arkansas City Office Building 112-116 W 5 th Ave 1928 First National Bank 127 S Summit St 1883 Conrad Block/Strand Theater 125 S Summit St 1895 Royal Café 117 S Summit St 1895 City Hall 118 W Central Ave 1919 Central Christian	American National Bank	227 S Summit St	1890
Kuntz Clothiers 209 S Summit St 1884 White House Café 207 S Summit St 1884 Harris (Rexall) Drug 205 S Summit St 1895 C.R. Anthony Dry Goods 203 S Summit St 1920 Matlack Building 201 S Summit St 1880 Matlack Building Addition 109 W 5 th Ave 1887 Traveler Building 117-119 W 5 th Ave 1912 Cornish Photography Studio 125 W 5 th Ave 1924 I.O.O.F Hall 201-205 W 5 th Ave 1910 Carnegie Library 213-217 W 5 th Ave 1906 Arkansas City Office Building 112-116 W 5 th Ave 1928 First National Bank 127 S Summit St 1883 Conrad Block/Strand Theater 125 S Summit St 1895 Royal Café 117 S Summit St 1895 City Hall 118 W Central Ave 1919 Central Christian Church 206 W Central Ave 1921-1923 Old High School 300 W Central Ave 1890 Redeemer Lutheran Church 320 W Central Ave 1941	Kirkpatrick's Furniture	223-225 S Summit St	1900
White House Café 207 S Summit St 1884 Harris (Rexall) Drug 205 S Summit St 1895 C.R. Anthony Dry Goods 203 S Summit St 1920 Matlack Building 201 S Summit St 1880 Matlack Building Addition 109 W 5 th Ave 1887 Traveler Building 117-119 W 5 th Ave 1912 Cornish Photography Studio 125 W 5 th Ave 1924 I.O.O.F Hall 201-205 W 5 th Ave 1910 Carnegie Library 213-217 W 5 th Ave 1906 Arkansas City Office Building 112-116 W 5 th Ave 1928 First National Bank 127 S Summit St 1883 Conrad Block/Strand Theater 125 S Summit St 1895 Royal Café 117 S Summit St 1895 City Hall 118 W Central Ave 1919 Central Christian Church 206 W Central Ave 1921-1923 Old High School 300 W Central Ave 1941 Pilgrim Congregational Church 101 N 3 rd St 1891-1983 First Church of Christ, Scientist 201 N A St 1915-1916	The Parker Block	219-221 S Summit St	1893
Harris (Rexall) Drug 205 S Summit St 1895 C.R. Anthony Dry Goods 203 S Summit St 1920 Matlack Building 201 S Summit St 1880 Matlack Building Addition 109 W 5 th Ave 1887 Traveler Building 117-119 W 5 th Ave 1912 Cornish Photography Studio 125 W 5 th Ave 1924 I.O.O.F Hall 201-205 W 5 th Ave 1910 Carnegie Library 213-217 W 5 th Ave 1906 Arkansas City Office Building 112-116 W 5 th Ave 1928 First National Bank 127 S Summit St 1883 Conrad Block/Strand Theater 125 S Summit St 1895 Royal Café 117 S Summit St 1895 City Hall 118 W Central Ave 1919 Central Christian Church 206 W Central Ave 1921-1923 Old High School 300 W Central Ave 1941 Pilgrim Congregational Church 101 N 3 rd St 1891-1983 First Church of Christ, Scientist 201 N A St 1915-1916 Trinity Episcopal Church 220-224 N A St 1922<	Kuntz Clothiers	209 S Summit St	1884
C.R. Anthony Dry Goods 203 S Summit St 1920 Matlack Building 201 S Summit St 1880 Matlack Building Addition 109 W 5 th Ave 1887 Traveler Building 117-119 W 5 th Ave 1912 Cornish Photography Studio 125 W 5 th Ave 1924 I.O.O.F Hall 201-205 W 5 th Ave 1910 Carnegie Library 213-217 W 5 th Ave 1906 Arkansas City Office Building 112-116 W 5 th Ave 1928 First National Bank 127 S Summit St 1883 Conrad Block/Strand Theater 125 S Summit St 1895 Royal Café 117 S Summit St 1895 City Hall 118 W Central Ave 1919 Central Christian Church 206 W Central Ave 1921-1923 Old High School 300 W Central Ave 1890 Redeemer Lutheran Church 320 W Central Ave 1941 Pilgrim Congregational Church 101 N 3 rd St 1891-1983 First Church of Christ, Scientist 201 N A St 1915-1916 Trinity Episcopal Church 220-224 N A St <td< td=""><td>White House Café</td><td>207 S Summit St</td><td>1884</td></td<>	White House Café	207 S Summit St	1884
Matlack Building201 S Summit St1880Matlack Building Addition109 W 5th Ave1887Traveler Building117-119 W 5th Ave1912Cornish Photography Studio125 W 5th Ave1924I.O.O.F Hall201-205 W 5th Ave1910Carnegie Library213-217 W 5th Ave1906Arkansas City Office Building112-116 W 5th Ave1928First National Bank127 S Summit St1883Conrad Block/Strand Theater125 S Summit St1895Royal Café117 S Summit St1895City Hall118 W Central Ave1919Central Christian Church206 W Central Ave1921-1923Old High School300 W Central Ave1890Redeemer Lutheran Church320 W Central Ave1941Pilgrim Congregational Church101 N 3rd St1891-1983First Church of Christ, Scientist201 N A St1915-1916Trinity Episcopal Church220-224 N A St19225th Ave United Presbyterian Church122-124 S B St1874Sacred Heart Catholic Church320-326 S B St1919-1920	Harris (Rexall) Drug	205 S Summit St	1895
Matlack Building Addition109 W 5th Ave1887Traveler Building117-119 W 5th Ave1912Cornish Photography Studio125 W 5th Ave1924I.O.O.F Hall201-205 W 5th Ave1910Carnegie Library213-217 W 5th Ave1906Arkansas City Office Building112-116 W 5th Ave1928First National Bank127 S Summit St1883Conrad Block/Strand Theater125 S Summit St1895Royal Café117 S Summit St1895City Hall118 W Central Ave1919Central Christian Church206 W Central Ave1921-1923Old High School300 W Central Ave1890Redeemer Lutheran Church320 W Central Ave1941Pilgrim Congregational Church101 N 3rd St1891-1983First Church of Christ, Scientist201 N A St1915-1916Trinity Episcopal Church220-224 N A St19225th Ave United Presbyterian Church122-124 S B St1874Sacred Heart Catholic Church320-326 S B St1919-1920	C.R. Anthony Dry Goods	203 S Summit St	1920
Traveler Building 117-119 W 5 th Ave 1912 Cornish Photography Studio 125 W 5 th Ave 1924 I.O.O.F Hall 201-205 W 5 th Ave 1910 Carnegie Library 213-217 W 5 th Ave 1906 Arkansas City Office Building 112-116 W 5 th Ave 1928 First National Bank 127 S Summit St 1883 Conrad Block/Strand Theater 125 S Summit St 1895 Royal Café 117 S Summit St 1895 City Hall 118 W Central Ave 1919 Central Christian Church 206 W Central Ave 1921-1923 Old High School 300 W Central Ave 1941 Pilgrim Congregational Church 101 N 3 rd St 1891-1983 First Church of Christ, Scientist 201 N A St 1915-1916 Trinity Episcopal Church 220-224 N A St 1922 5 th Ave United Presbyterian Church 320-326 S B St 1919-1920	Matlack Building	201 S Summit St	1880
Cornish Photography Studio I.O.O.F Hall Carnegie Library Arkansas City Office Building First National Bank Conrad Block/Strand Theater Royal Café Central Christian Church Pilgrim Congregational Church Pirst Church of Christ, Scientist Trinity Episcopal Church I.O.O.F Hall 201-205 W 5 th Ave 1924 1924 1927 1928 1910 112-116 W 5 th Ave 1928 1928 112-116 W 5 th Ave 1928 1928 1928 1929 1928 1929 1928 1929 1928 1829 1830 Conrad Block/Strand Theater 125 S Summit St 1895 1895 1895 1895 City Hall 118 W Central Ave 1919 Central Christian Church 206 W Central Ave 1921-1923 Old High School Redeemer Lutheran Church 320 W Central Ave 1941 Pilgrim Congregational Church 101 N 3 rd St 1891-1983 First Church of Christ, Scientist 201 N A St 1915-1916 Trinity Episcopal Church 122-124 S B St 1874 Sacred Heart Catholic Church 320-326 S B St 1919-1920	Matlack Building Addition	109 W 5 th Ave	1887
I.O.O.F Hall 201-205 W 5 th Ave 1910 Carnegie Library 213-217 W 5 th Ave 1906 Arkansas City Office Building 112-116 W 5 th Ave 1928 First National Bank 127 S Summit St 1883 Conrad Block/Strand Theater 125 S Summit St 1895 Royal Café 117 S Summit St 1895 City Hall 118 W Central Ave 1919 Central Christian Church 206 W Central Ave 1921-1923 Old High School 300 W Central Ave 1890 Redeemer Lutheran Church 320 W Central Ave 1941 Pilgrim Congregational Church 101 N 3 rd St 1891-1983 First Church of Christ, Scientist 201 N A St 1915-1916 Trinity Episcopal Church 220-224 N A St 1922 5 th Ave United Presbyterian Church 122-124 S B St 1874 Sacred Heart Catholic Church 320-326 S B St 1919-1920	Traveler Building	117-119 W 5 th Ave	1912
Carnegie Library 213-217 W 5 th Ave 1906 Arkansas City Office Building 112-116 W 5 th Ave 1928 First National Bank 127 S Summit St 1883 Conrad Block/Strand Theater 125 S Summit St 1895 Royal Café 117 S Summit St 1895 City Hall 118 W Central Ave 1919 Central Christian Church 206 W Central Ave 1921-1923 Old High School 300 W Central Ave 1890 Redeemer Lutheran Church 320 W Central Ave 1941 Pilgrim Congregational Church 101 N 3 rd St 1891-1983 First Church of Christ, Scientist 201 N A St 1915-1916 Trinity Episcopal Church 220-224 N A St 1922 5 th Ave United Presbyterian Church 122-124 S B St 1874 Sacred Heart Catholic Church 320-326 S B St 1919-1920	Cornish Photography Studio		1924
Arkansas City Office Building 112-116 W 5 th Ave 1928 First National Bank 127 S Summit St 1883 Conrad Block/Strand Theater 125 S Summit St 1895 Royal Café 117 S Summit St 1895 City Hall 118 W Central Ave 1919 Central Christian Church 206 W Central Ave 1921-1923 Old High School 300 W Central Ave 1890 Redeemer Lutheran Church 320 W Central Ave 1941 Pilgrim Congregational Church 101 N 3 rd St 1891-1983 First Church of Christ, Scientist 201 N A St 1915-1916 Trinity Episcopal Church 220-224 N A St 1922 5 th Ave United Presbyterian Church 122-124 S B St 1874 Sacred Heart Catholic Church 320-326 S B St 1919-1920	I.O.O.F Hall	201-205 W 5 th Ave	1910
First National Bank Conrad Block/Strand Theater 125 S Summit St 1895 Royal Café 117 S Summit St 1895 City Hall 118 W Central Ave 1919 Central Christian Church 206 W Central Ave 1921-1923 Old High School Redeemer Lutheran Church 320 W Central Ave 1941 Pilgrim Congregational Church 101 N 3 rd St 1891-1983 First Church of Christ, Scientist 201 N A St 1915-1916 Trinity Episcopal Church 220-224 N A St 1922 5 th Ave United Presbyterian Church 320-326 S B St 1919-1920	Carnegie Library		1906
Conrad Block/Strand Theater 125 S Summit St 1895 Royal Café 117 S Summit St 1895 City Hall 118 W Central Ave 1919 Central Christian Church 206 W Central Ave 1921-1923 Old High School 300 W Central Ave 1890 Redeemer Lutheran Church 320 W Central Ave 1941 Pilgrim Congregational Church 101 N 3 rd St 1891-1983 First Church of Christ, Scientist 201 N A St 1915-1916 Trinity Episcopal Church 220-224 N A St 1922 5 th Ave United Presbyterian Church 122-124 S B St 1874 Sacred Heart Catholic Church 320-326 S B St 1919-1920	Arkansas City Office Building	112-116 W 5 th Ave	1928
Royal Café 117 S Summit St 1895 City Hall 118 W Central Ave 1919 Central Christian Church 206 W Central Ave 1921-1923 Old High School 300 W Central Ave 1890 Redeemer Lutheran Church 320 W Central Ave 1941 Pilgrim Congregational Church 101 N 3 rd St 1891-1983 First Church of Christ, Scientist 201 N A St 1915-1916 Trinity Episcopal Church 220-224 N A St 1922 5 th Ave United Presbyterian Church 122-124 S B St 1874 Sacred Heart Catholic Church 320-326 S B St 1919-1920	First National Bank	127 S Summit St	1883
City Hall 118 W Central Ave 1919 Central Christian Church 206 W Central Ave 1921-1923 Old High School 300 W Central Ave 1890 Redeemer Lutheran Church 320 W Central Ave 1941 Pilgrim Congregational Church 101 N 3 rd St 1891-1983 First Church of Christ, Scientist 201 N A St 1915-1916 Trinity Episcopal Church 220-224 N A St 1922 5 th Ave United Presbyterian Church 122-124 S B St 1874 Sacred Heart Catholic Church 320-326 S B St 1919-1920	Conrad Block/Strand Theater	125 S Summit St	1895
Central Christian Church206 W Central Ave1921-1923Old High School300 W Central Ave1890Redeemer Lutheran Church320 W Central Ave1941Pilgrim Congregational Church101 N 3 rd St1891-1983First Church of Christ, Scientist201 N A St1915-1916Trinity Episcopal Church220-224 N A St19225th Ave United Presbyterian Church122-124 S B St1874Sacred Heart Catholic Church320-326 S B St1919-1920	Royal Café	117 S Summit St	1895
Old High School300 W Central Ave1890Redeemer Lutheran Church320 W Central Ave1941Pilgrim Congregational Church101 N 3rd St1891-1983First Church of Christ, Scientist201 N A St1915-1916Trinity Episcopal Church220-224 N A St19225th Ave United Presbyterian Church122-124 S B St1874Sacred Heart Catholic Church320-326 S B St1919-1920	City Hall	118 W Central Ave	1919
Redeemer Lutheran Church320 W Central Ave1941Pilgrim Congregational Church101 N 3 rd St1891-1983First Church of Christ, Scientist201 N A St1915-1916Trinity Episcopal Church220-224 N A St19225th Ave United Presbyterian Church122-124 S B St1874Sacred Heart Catholic Church320-326 S B St1919-1920	Central Christian Church	206 W Central Ave	1921-1923
Pilgrim Congregational Church101 N 3 rd St1891-1983First Church of Christ, Scientist201 N A St1915-1916Trinity Episcopal Church220-224 N A St19225 th Ave United Presbyterian Church122-124 S B St1874Sacred Heart Catholic Church320-326 S B St1919-1920	Old High School	300 W Central Ave	1890
First Church of Christ, Scientist 201 N A St 1915-1916 Trinity Episcopal Church 220-224 N A St 1922 5 th Ave United Presbyterian Church 122-124 S B St 1874 Sacred Heart Catholic Church 320-326 S B St 1919-1920	Redeemer Lutheran Church		1941
Trinity Episcopal Church220-224 N A St19225th Ave United Presbyterian Church122-124 S B St1874Sacred Heart Catholic Church320-326 S B St1919-1920	Pilgrim Congregational Church		1891-1983
5th Ave United Presbyterian Church122-124 S B St1874Sacred Heart Catholic Church320-326 S B St1919-1920	First Church of Christ, Scientist	201 N A St	1915-1916
Sacred Heart Catholic Church 320-326 S B St 1919-1920	Trinity Episcopal Church	220-224 N A St	1922
	5 th Ave United Presbyterian Church	122-124 S B St	1874
First Presbyterian Church 321 S 1 st St 1913-1915	Sacred Heart Catholic Church		1919-1920
	First Presbyterian Church	321 S 1 st St	1913-1915

5.9 ACCOMPLISHMENTS

A study of existing parks was conducted in 2017. Part of the purpose was to determine if the community would benefit from the closure of certain parks and other city owned properties. As a result, some changes were made to the parks system. Brock Park at 501 S 6th Street was closed and the horseshoe pits there were moved to Pershing Park. The property has since been sold to Habitat for Humanity to build houses on. Cox Park was also discussed but it was repurposed and adopted by the Walnut Valley Disc Golf Association who built a disc golf course on the site. The playground still exists there. Catalpa Park and Mills Park were also discussed but ultimately they were not changed due to deed restrictions and reverter clauses attached to them that would have made redevelopment as anything other than a park very difficult.

In 2015, the Wilson Park Master Plan was developed. It set out a plan to redevelop the park for the whole community. To date, the historic train was restored and construction on a new farm and art market pavilion and additional parking

In 2017, a Historic Preservation Fund grant was awarded to the City and with the grant a resurvey of the Downtown Historic District was conducted. Now each building in the district has more information attached to it and it is easier to understand why it is so important to preserve our historic buildings and resources. The survey will be used as a tool to carry out further goals related to historic preservation.

In 2020, the City was awarded another Historic Preservation Grant in which a walking tour was created. The brochure was created and released in 2021 in time for the City's 150th Anniversary Celebration in July. A web application is also a companion to this printed brochure.

In 2021, a Facility Evaluation Report for Paris Park Pool was also conducted. From that a committee was formed to discuss the future of the pool as well as any other potential recreational facility opportunities in the Paris Park area.

5.10 GOALS AND ACTIONS

Goals represent overall vision and desired outcomes. They describe the kind of community Arkansas City leaders hope to offer to citizens to meet their expectations and needs for active living. The following goals and associated actions provide the outline of recreational amenities, programs and the preservation of natural and historical resources.

Goals or actions are organized around priorities. Generally where specific actions build on a goal they will be listed immediately following the goal. Some goals may not have specific actions. Short term priority means it should be achieved within the next 5 years. Medium term priority means it should be achieved within 5-10 years. A long term priority means it should be achieved in 10 or more years.

Goal/Action	Priority				
	Short	Medium	Long		
Make Improvements to Parks and Playgrounds to Meet the Needs of Persons of All Ages.					
Continue development of the Wilson Park Master Plan	Х				
Develop and implement a Master Plan for Paris Park		Х			
Develop a set of goals for each of the smaller neighborhood parks. Designate the Beautification and Tree Advisory Board to develop these plans and make a recommendation to the Planning Commission.		х			
Develop a dedicated funding stream for park maintenance and redevelopment.	Х				
Protect and preserve the natural resources, particularly along the rivers, both for natural features and flood protection					
Develop McFarland Pond and access for public use		Х			
Work with Visit Ark City to promote area natural resources	Х				
Promote the maintenance and preservation of historical resources					
Individually list City Hall on the State and National Register of Historic Places or list as part of an expansion of the historic district.	Х				
Expand the existing historic district to match the recommendations from the 2017 Resurvey of the Downtown Historic District	Х				
List the historic churches as thematic nomination on the State and National Register of Historic Places as recommended by the 2017 survey.	Х				
Create markers to be attached to significant buildings to tell passersby about the history of the building	Х				
Encourage property owners to maintain their properties by assisting them in identifying and accessing public and private resources for historic preservation	Х				
Encourage upper floor housing to preserve integrity of buildings using Rural Housing Incentive Districts, Tax Credits etc.	Х				