


STATE OF TEXAS §

THAT I, MIGUELANGEL SAUCEDA, DO HEREBY CERTIFY THAT PROPER ENGINEERING CONSIDERATION HAS BEEN PROVIDED IN THIS PLAT. TO THE BEST OF MY KNOWLEDGE, THIS PLAT CONFORMS TO ALL REQUIREMENTS OF THE ANGLETON LDC. EXCEPT FOR ANY VARIANCES THAT WERE EXPRESSLY GRANTED BY THE CITY COUNCIL THIS PLAT FROM AN ACTUAL AND ACCURATE SURVEY OF THE LAND AND THAT THE CORNER MONUMENTS SHOWN THEREON WERE PROPERLY PLACED UNDER



FIELD NOTES FOR 7.732 ACRE

DESCRIPTION OF A 7.732 ACRE TRACT OF LAND, LOCATED WITHIN THE J. DE J. VALDERAS SURVEY, ABSTRACT NO. 380 BEING ALL OF LOT 1 OF THE VERA SUBDIVISION, AS RECORDED IN VOLUME 24 PAGE 103 OF THE PLAT RECORDS, BRAZORIA COUNTY, TEXAS (P.R.B.C.T.), IN THE NAME OF PATRICK THOMAS AS RECORDED IN COUNTY CLERKS FILE NO. (C.C.F.N.) 2018064937 OF THE OFFICIAL PUBLIC RECORDS OF BRAZORIA COUNTY TEXAS (O.P.R.B.C.T.), REFERRED TO HEREINAFTER AT THE ABOVE REFERENCED TRACT OF LAND, SAID 7.732 ACRE TRACT BEING MORE PARTICULARLY DESCRIBED BY METES AND BOUNDS AS FOLLOWS (BEARINGS ARE BASED ON THE TEXAS COORDINATE SYSTEM OF 1983. (NAD83) SOUTH CENTRAL ZONE, PER GPS OBSERVATIONS):

REGINNING AT A 5/8-INCH CAPPED IRON ROD. STAMPED "BAKER & LAWSON". FOUND FOR CORNER. BEING THE NORTHEAST CORNER OF THE ABOVE REFERENCED TRACT OF LAND, SAME BEING ON THE WESTERLY RIGHT-OF-WAY (R.O.W.) LINE OF VALDERAS STREET (60-FEET WIDE), SAME BEING THE SOUTHEAST CORNER OF LOT 3 OF THE ANGLETON METROPLEX SUBDIVISION AS RECORDED IN VOLUME 21, PAGE 285 OF THE P.R.B.C.T.;

THENCE SOUTH 02°50'03" EAST, ALONG THE EAST LINE OF THE ABOVE REFERENCED TRACT OF LAND, SAME BEING THE SAID WEST R.O.W. LINE OF VALDERAS STREET, A DISTANCE OF 429.86 FEET TO A 5/8-INCH CAPPED IRON ROD. STAMPED "BAKER & LAWSON", FOUND FOR CORNER, BEING THE NORTHERLY SOUTHEAST CORNER OF THE ABOVE REFERENCED TRACT OF LAND. SAME BEING THE NORTHEAST CORNER OF A CALLED 1.5840 ACRE TRACT AS RECORDED IN C.C.F.N. 2017036113 OF

THENCE SOUTH 87'11'17" WEST, ALONG THE SOUTH LINE OF THE ABOVE REFERENCED TRACT OF LAND, SAME BEING THE NORTH LINE OF SAID CALLED 1.5840 ACRE TRACT, A DISTANCE OF 299.88 FEET TO A 5/8-INCH IRON ROD FOUND FOR CORNER;

THENCE SOUTH 02'50'03" EAST, EAST LINE OF THE ABOVE REFERENCED TRACT OF LAND. SAME BEING THE WEST LINE OF SAID CALLED 1.5840 ACRE TRACT, A DISTANCE OF 230.00 FEET TO A 5/8-INCH CAPPED IRON ROD, STAMPED "BAKER & LAWSON", SET FOR CORNER, BEING THE SOUTHERLY SOUTHEAST CORNER OF THE ABOVE REFERENCED TRACT OF LAND;

THENCE SOUTH 87°09'57" WEST, ALONG THE SOUTH LINE OF THE ABOVE REFERENCED TRACT OF LAND. SAME BEING THE NORTH LINE OF A CALLED 4.7627 ACRE TRACT, AS RECORDED IN C.C.F.N. 2022030245 OF THE O.P.R.B.C.T., AND THE NORTH LINE OF A CALLED 11.2483 ACRE TRACT, AS RECORDED IN C.C.F.N. 2007011693 OF THE O.P.R.B.C.T., A DISTANCE OF 315.60 FEET TO THE SOUTHWEST CORNER OF THE ABOVE REFERENCED TRACT, FROM WHICH A 1/2-INCH IRON ROD FOUND BEARS SOUTH 02'47'55" WEST, A DISTANCE OF 1.9 FEET;

THENCE NORTH 02°47'55" WEST, ALONG THE WEST LINE OF THE ABOVE REFERENCED TRACT OF LAND, SAME BEING THE EAST LINES OF THE FOLLOWING TRACTS, A CALLED 1.24 ACRE TRACT, AS RECORDED IN C.C.F.N. 1993036939 OF THE O.P.R.B.C.T., AARONS RENTAL SUBDIVISION, AS RECORDED IN VOLUME 24, PAGE 242 OF THE P.R.B.C.T., A CALLED 2.043 ACRE TRACT, AS RECORDED IN C.C.F.N. 20110389729 OF THE O.P.R.B.C.T., A CALLED 2.447 ACRE TRACT, AS RECORDED IN O.P.R.B.C.T., A CALLED 2.33943 ACRE TRACT, AS RECORDED IN C.C.F.N. 2004073927 OF THE O.P.R.B.C.T., A DISTANCE OF 659.19 FEET TO A 1/2-INCH IRON ROD FOR CORNER, BEING THE

THENCE NORTH 87"06'50" EAST, ALONG THE NORTH LINE OF THE ABOVE REFERENCED TRACE OF LAND, SAME BEING THE SOUTH LINE SAID ANGLETON METROPLEX, A DISTANCE OF 615.07/F THE POINT OF BEGINNING OF THE ABOVE REFERENCED TRACT OF LAND, CONTAINING 7/32 ACRES OF

OWNER'S ACKNOWLEDGEMENT:

NOW, THEREFORE, KNOW ALL MEN BY THESE PRESENTS: THAT PATRICK THOMAS ACTING HEREIN BY AND THROUGH ITS DULY AUTHORIZED OFFICERS, DOES HEREBY ADOPT THIS PLAT DESIGNATING THE HEREIN ABOVE DESCRIBED PROPERTY AS PT ESTATES, A SUBDIVISION IN THE JURISDICTION OF THE CITY OF ANGLETON, TEXAS, AND DOES HEREBY DEDICATE, IN FEE SIMPLE, TO THE PUBLIC USE FOREVER, THE STREETS, ALLEYS AND PUBLIC PARKLAND SHOWN THEREON. THE STREETS, ALLEYS AND PARKLAND ARE DEDICATED FOR STREET PURPOSES. THE EASEMENTS AND PUBLIC USE AREAS, AS SHOWN, ARE DEDICATED FOR THE PUBLIC USE FOREVER, FOR THE PURPOSES INDICATED ON THIS PLAT. NO BUILDINGS, FENCES, TREES, SHRUBS, OR OTHER IMPROVEMENTS OR GROWTHS SHALL BE CONSTRUCTED OR PLACED UPON, OVER, OR ACROSS THE EASEMENTS AS SHOWN, EXCEPT THAT LANDSCAPE IMPROVEMENTS MAY BE PLACED IN LANDSCAPE EASEMENTS, IF APPROVED BY THE CITY IE ANGLETON. IN ADDITION, UTILITY EASEMENTS MAY ALSO BE USED FOR THE MUTUAL USE AND ACCOMMODATION OF ALL PUBLIC UTILITIES DESIRING TO USE OR USING THE SAME UNLESS THE EASEMENT LIMITS THE USE TO PARTICULAR UTILITIES, SAID USE BY PUBLIC UTILITIES BEING SUBORDINATE TO THE PUBLIC'S AND CITY OF ANGLETON'S USE THEREOF. THE CITY OF ANGLETON AND PUBLIC UTILITY ENTITIES SHALL HAVE THE RIGHT TO REMOVE AND KEEP REMOVED ALL OR PARTS OF ANY BUILDINGS, FENCES, TREES, SHRUBS, OR OTHER IMPROVEMENTS OR GROWTHS WHICH MAY IN ANY WAY ENDANGER OR INTERFERE WITH THE CONSTRUCTION, MAINTENANCE, OR EFFICIENCY OF THEIR RESPECTIVE SYSTEMS IN SAID EASEMENTS. THE CITY OF ANGLETON AND PUBLIC UTILITY ENTITIES SHALL AT ALL TIMES HAVE THE FULL RIGHT OF INGRESS AND EGRESS TO OR FROM THEIR RESPECTIVE EASEMENTS FOR THE PURPOSE OF CONSTRUCTING, RECONSTRUCTING, INSPECTING, PATROLLING, MAINTAINING, READING METERS, AND ADDING TO OR REMOVING ALL OR PARTS OF THEIR RESPECTIVE SYSTEMS WITHOUT THE NECESSITY AT ANY TIME OF PROCURING PERMISSION FROM

COUNTY OF BRAZORIA §

THE OWNER OF LAND SHOWN ON THIS PLAT, IN PERSON OR THROUGH A DULY AUTHORIZED AGENT, DEDICATES TO THE USE OF THE PUBLIC FOREVER ALL STREETS, ALLEYS, PARKS, WATERCOURSES, DRAINS, EASEMENTS AND PUBLIC PLACES THEREON SHOWN FOR THE PURPOSE AND CONSIDERATION

DULY AUTHORIZED AGENT

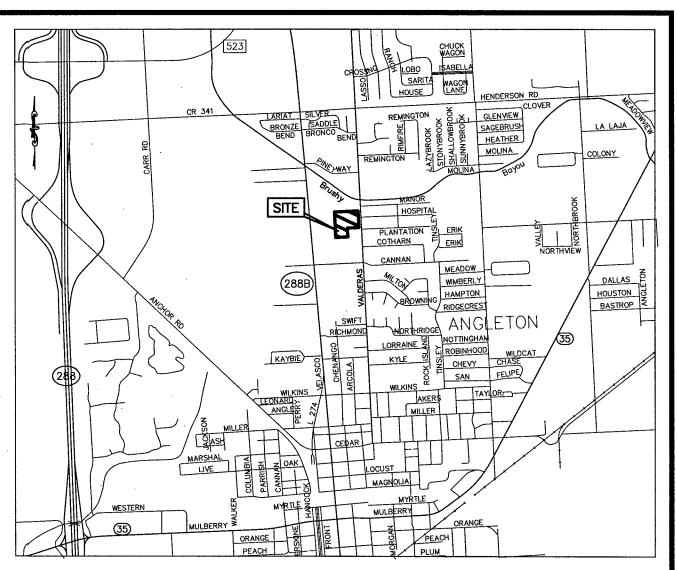
BEFORE ME THE UNDERSIGNED AUTHORITY ON THIS DAY PERSONALLY APPEARED PATRICK THOMAS KNOWN TO ME TO BE THE PERSON WHOSE NAME IS SUBSCRIBED TO THE FOREGOING INSTRUMENT, AND ACKNOWLEDGED TO ME THAT THE SAME WAS THE ACTING OWNER FOR THE PURPOSES AND CONSIDERATION THEREIN EXPRESSED AND IN THE CAPACITY THEREIN STATED.

GIVEN UNDER MY HAND AND SEAL OF OFFICE THIS THE _____ DAY OF _____, 20___

NOTARY PUBLIC IN AND FOR THE STATE OF TEXAS

MY COMMISSION EXPIRES

PATRICK THOMAS (979)799-7016 DRPPT70@GMAIL.COM



VICINITY MAP SCALE 1"=2500'

Correct spelling

1. THE PURPOSE OF THIS PLAT IS TO REPLAT LOT 1 OF THE VERA SUBDIVISION AS RECORDED IN VOLUME 24, PAGE 103 OF THE BRAZORIA COUNTY PLAT RECORDS, INTO A SUBDIVISION WITH 1 BLCOK, 2 LOTS AND A

- 2. ALL BEARINGS AND DISTANCES ARE REFERENCED TO THE TEXAS COORDINATE SYSTEM, SOUTH CENTRAL ZONE, NAD-83, U.S. SURVEY FEET.
- 3. THIS SURVEY WAS PREPARED WITHOUT THE BENEFIT OF A COMMITMENT FOR TITLE INSURANCE, WITH REGARD TO ANY RECORDED EASEMENTS, RIGHTS-OF-WAY OR SETBACKS AFFECTING THE SURVEYED PROPERTY. NO ADDITIONAL RESEARCH REGARDING THE EXISTENCE OF EASEMENTS, RESTRICTIONS, OR OTHER MATTERS OF RECORD HAS BEEN PERFORMED BY THE SURVEYOR.
- 4. FLOOD ZONE STATEMENT: THE SURVEYOR NAMED HERON HAS EXAMINED THE FEDERAL EMERGENCY MANAGEMENT AGENCY FLOOD INSURANCE RATE MAP FOR BRAZORIA COUNTY: MAP NUMBER 48039C0440K, WITH EFFECTIVE DATE OF DECEMBER 30, 2020, AND THAT MAP INDICATES THAT THE PROPERTY SURVEYED IS WITHIN ZONE "X" (UNSHADED). AREAS DETERMINED TO BE OUTSIDE THE 500-YEAR FLOOD-PLAIN. WARNING: THIS FLOOD STATEMENT DOES NOT IMPLY THAT THE PROPERTY AND/OR STRUCTURES WILL BE FREE FROM FLOODING OR FLOOD DAMAGE, AND WILL NOT CREATE LIABILITY ON THE PART OF THE SURVEYOR. 5. NOTICE: SELLING A PORTION OF THIS ADDITION BY METES AND BOUNDS IS A VIOLATION OF THE UNIFIED DEVELOPMENT CODE OF THE CITY OF ANGLETON AND STATE PLATTING STATUTES AND IS SUBJECT TO FINES AND WITHHOLDING OF UTILITIES AND BUILDING PERMITS.
- 6. NOTICE: PLAT APPROVAL SHALL NOT BE DEEMED TO OR PRESUMED TO GIVE AUTHORITY TO VIOLATE, NULLIFY, VOID, OR CANCEL ANY PROVISIONS OF LOCAL, STATE, OR FEDERAL LAWS, ORDINANCES, OR CODES.
- 7. NOTICE: THE APPLICANT IS RESPONSIBLE FOR SECURING ANY FEDERAL PERMITS THAT MAY BE NECESSARY AS THE RESULT OF PROPOSED DEVELOPMENT ACTIVITY. THE CITY OF ANGLETON IS NOT RESPONSIBLE FOR DETERMINING THE NEED FOR, OR ENSURING COMPLIANCE WITH ANY FEDERAL PERMIT.

NOTICE: APPROVAL OF THIS PLAT DOES NOT CONSTITUTE A VERIFICATION OF ALL DATA, INFORMATION AND CALCULATIONS SUPPLIED BY THE APPLICANT. THE ENGINEER OF RECORD OR REGISTERED PUBLIC LAND SURVEYOR IS SOLELY RESPONSIBLE FOR THE COMPLETENESS. ACCURACY AND ADEQUACY OF HIS/HER SUBMITTAL WHETHER OR NOT THE APPLICATION IS REVIEWED FOR CODE COMPLIANCE BY THE CITY ENGINEER.

9. NOTICE: ALL RESPONSIBILITY FOR THE ADEQUACY OF THIS PLAT REMAINS WITH THE ENGINEER OR SURVEYOR WHO PREPARED THEM. IN APPROVING THESE PLANS, THE CITY OF ANGLETON MUST RELY ON THE ADEQUACY OF THE WORK OF THE ENGINEER AND/OR SURVEYOR OF RECORD.

10. THE OWNER OF LOT 1 WILL BE RESPONSIBLE FOR MAINTENANCE AND MAINTAIN OWNERSHIP OF THE DETENTION


IS REQUIRED FOR LOT 2 WHICH IS UNDER RESIDENTIAL USE AND ZONED AS SF-7.2. ANY OTHER USE OF THE PROPERTY OR SUBDIVISION WILL REQUIRE DRAINAGE REVIEW BY THE ANGLETON DRAINAGE DISTRICT AND THE CITY OF ANGLETON. coordinate Note 10 with Drainage Easement maintenance

STATE OF TEXAS § COUNTY OF BRAZORIA §

REVISION NO.

KNOW ALL MEN BY THESE PRESENTS: THAT I, DARREL HEIDRICH, DO HEREBY CERTIFY THAT I PREPARED THIS PLAT FROM AN ACTUAL AND ACCURATE SURVEY OF THE LAND AND THAT THE CORNER MONUMENTS SHOWN THEREON WERE PROPERLY PLACED UNDER MY SUPERVISION.

responsibility below.



REGISTERED PROFESSIONAL LAND SURVEYOR TEXAS REGISTRATION NO. 5378

		<u></u>
PRELIMINARY	REPLA	T

REVISION DESCRIPTION

PT ESTATES

A REPLAT OF VERA SUBDIVISION **AS RECORDED IN** VOL. 24, PG. 103 P.R.B.C.T

INTO A 7.732 ACRE, 1-BLOCK, 2-LOT, 1 RESERVE

BEING THE SAME PROPERTY DESCRIBED AS LOT 1 RECORDED IN C.C.F.N. 2018064937 O.P.R.B.C.T.

> LOCATED IN THE J. DE J. VALDERAS SURVEY **ABSTRACT NO. 380** CITY OF ANGLETON IN BRAZORIA COUNTY, TEXAS



4005 TECHNOLOGY DR., SUITE 1530 ANGLETON, TEXAS 77515 OFFICE: (979) 849-6681 TBPELS No. 10052500 REG. NO. F-825

REVISION DATE

DRAWN B

PROJECT NO: 15239 SCALE: 1" = 50'DRAWN BY: AD DRAWING NO: 15239 PLAT **DATE:** 12/19/2022 CHECKED BY: DH